# IN THE HON'BLE NATIONAL GREEN TRIBUNAL PRINCIPAL BENCH, NEW DELHI

IN

#### ORIGINAL APPLICATION NO.1188/2024

#### IN THE MATTER OF:

NEWS ITEM TITLED "WHY EFFORTS TO RECLAIM THE RIDGE – DELHI'S LUNGS - IS NO EASY TASK" APPEARING IN THE INDIAN EXPRESS DATED 09.09.2024

#### **VERSUS**

PRINCIPAL CHIEF CONSERVATOR OF FORESTS (PCCF) DELHI AND ORS. ...RESPONDENT

#### INDEX

S.No.	Particulars	Page No.				
. 1.	Status Report by the Deputy Conservator of Forests (Protection and Monitoring), on behalf of the Department of					
	Forests and Wildlife, Government of NCT of Delhi in terms of order dated 26.09.2024 in O.A. No. 1188 of 2024					
2.	ANNEXURE –I: The copy of the notification dated 24.05.1994.	17-20				
3.	ANNEXURE -II: The Copy of Hon'ble National Green Tribunal Judgment dated 15.01.2021	21-31				
4.	ANNEXURE-III: The Copy of the Constitution Order of Oversight Committee dated 10.02.2021.	32-33				
5.	ANNEXURE-IV (COLLY.): The copy of the minutes of meetings of 16 of meetings.	34-220				
6.	ANNEXURE-V(COLLY): The status of notification u/s 20 of IFA, 1927 and removal of forest encroachments has been filed on 14.12.2023, 08.01.2024 and 27.02.2024 by the Department of Forest and	221-319				

	Wildlife, GNCTD in W.P. (C) 9965/2016 titled as "Devinder Vs the Lt. Governor & Ors." before Hon'ble High Court of Delhi.	
7.	Annexure- VI: The updated status of notification under Section 20 of Indian Forest Act, 1927 as reviewed by Oversight Committee in its meeting dated 29.07.2024.	320-331
8.	Annexure – VII: The copy of the notification dated 10.05.2006.	332
9.	Annexure – VIII: The copy of the notification dated 21.01.2022.	333-334
10.	ANNEXURE IX: Order file No. F/33(8)/07/S.K./Rev./2023, dated 05.05.1988.	335-337
11.	ANNEXURE X:  Copy of the Affidavit dated 05.04.2019 by the Divisional Commissioner-cum-Principal Secretary (Revenue) in Hon'ble NGT in O.A. 58/2013 in the matter of Sonya Ghosh vs Govt. of NCT of Delhi.	338-481

PLACE-NEW DELHI

DATE- 21.01.2025

Ankit Kumar, IFS,
Deputy Conservator of Forests (P&M),
Department of Forests and Wildlife,
Govt. NCT of Delhi

Ms. Jyoti Mendiratta Standing Counsel (GNCTD)

# IN THE HON'BLE NATIONAL GREEN TRIBUNAL PRINCIPAL BENCH, NEW DELHI

IN

#### **ORIGINAL APPLICATION NO.1188/2024**

#### **IN THE MATTER OF:**

NEWS ITEM TITLED "WHY EFFORTS TO RECLAIM THE RIDGE –
DELHI'S LUNGS - IS NO EASY TASK" APPEARING IN THE INDIAN
EXPRESS DATED 09.09.2024

#### **VERSUS**

PRINCIPAL CHIEF CONSERVATOR OF FORESTS (PCCF) DELHI AND ORS. ...RESPONDENT

STATUS REPORT BY THE DEPUTY CONSERVATOR OF FORESTS (PROTECTION AND MONITORING), ON BEHALF OF THE DEPARTMENT OF FORESTS AND WILDLIFE, GOVERNMENT OF NCT OF DELHI IN TERMS OF ORDER DATED 26.09.2024 IN O.A. No. 1188 OF 2024:

- I, Ankit Kumar, S/o Sh. Anil Kumar, aged about 38 years, currently posted as Deputy Conservator of Forests (Protection and Monitoring), Department of Forests and Wildlife, Govt. of National Capital Territory of Delhi, being well conversant with the facts of the case and such duly authorized in my official capacity do hereby solemnly affirm as under:
  - 1. That the present status report is being filed pursuant to the directions made in the Order dated 26.09.2024 in the matter of O.A. No. 1188 of 2024.

- **2.** As per the order dated 26.09.2024 in O.A. No. 1188 of 2024, this Hon'ble Court has directed the following:
  - 2. "The news item asserts that as per a 2019 survey, 357.07 hectares of encroached land was identified, but only about 22% has been cleared so far. The largest encroachments are in the villages of Asola and Bhatti, which are part of the Asola Bhatti Wildlife Sanctuary. The slow pace of clearing encroachments is attributed to legal delays, pending land demarcations, and the absence of dedicated funds.
  - 3. The news item also mentions specific instances of encroachments, such as a police station, a motorcycle showroom, and a spiritual organization's lawns, farmhouses and other private properties situated on forest land. Additionally, the Indira Gandhi National Open University (IGNOU) has sought permission to build on a portion of its Maidangarhi campus, raising questions about the demarcation and documentation of forest land. The news item underscores the complexity and slow progress of reclaiming the Southern Ridge, highlighting the need for more effective measures and dedicated resources to protect this crucial green space.
  - 4. The news item raises substantial issues relating to compliance of provisions of Forest Conservation Act, 1980 and Environment (Protection) Act, 1986.
  - 5. The power of the Tribunal to take up the matter suo-motu has been recognized by the Hon'ble Supreme Court in the matter of "Municipal Corporation of Greater Mumbai vs. Ankita Sinha &Ors." reported in 2021 SCC Online SC 897...."
- **3.** It is submitted that vide notification no. F. 10(42)-I/ PA/ DCF/93/2012-17(1) dated 24.05.1994, an area of 6,200 hectares in Southern Ridge, was

notified as **Ridge Reserve Forest** under Section 4 of the Indian Forest Act, 1927. The copy of the notification dated 24.05.1994 is annexed as **Annexure-I**.

- 4. That the Present Reply has been divided in the following parts:
  - a. **PART I:** EFFORTS IN REGARDS TO INCREASE IN GREEN COVER
  - b. PART II: STATUS OF NOTIFICATION AS RESERVED FOREST UNDER SECTION 20 OF IFA, 1927 AND BOUNDARY WALL CONSTRUCTION/ FENCING TO PROTECT SOUTHERN RIDGE RESERVE FOREST LAND
  - c. **PART III:** STATUS OF ENCROACHMENT REMOVAL FROM THE RESERVE FOREST LAND IN SOUTHERN RIDGE IN THE NCT OF DELHI.
  - d. **PART IV**: STATUS OF PERMISSION WITH RESPECT TO IGNOU CAMPUS AT MAIDANGARHI

#### PART I: EFFORTS IN REGARDS TO INCREASE IN GREEN COVER

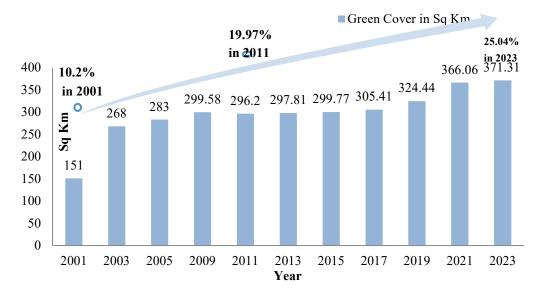
5. It is respectfully submitted that there has been perpetual increase in green cover (Forest and Tree cover) in Delhi through the concerted efforts of Forest Department along with all greening agencies. The same has been reflected in India State of Forest Reports (ISFR) of the Forest Survey of India (FSI), a summary of which is provided in the table below:

**Table**: Growth of green cover in Delhi during the period 2001 - 2023

S.No.	Year	Area of Green covers in Delhi (sq. km.)	Percentage (%)
1.	2001	151.00	10.20
2.	2003	268.00	18.07
3.	2005	283.00	19.08

4.	2009	299.58	20.20
5.	2011	296.20	19.97
6.	2013	297.81	20.08
7.	2015	299.77	20.22
8.	2017	305.41	20.59
9.	2019	324.44	21.90
10.	2021	342.00	23.06
11.	2023	371.31	25.04

6. The following graph shows the increase of green cover in NCT of Delhi from 2001 to 2023:



- 7. The ISFR 2021 states that the National Capital Territory (NCT) of Delhi is part of one of the most rapidly expanding urban agglomerations in the world, facing immense pressures from rapid urbanization, demographic growth, and intense infrastructure development. Despite these challenges, the NCT of Delhi has successfully improved its green cover from 10.20% in 2001 to 25.04% in 2023 through a successful model of sustainable development.
- 8. It is submitted that the Forest Department has following infrastructure / mechanisms in place for the protection of forests and prevention of encroachments in forest areas:
  - i. Forest Control Room (FCR) and Quick Response Team (QRT) at

Headquarter level and QRTs at Divisional level have been constituted to ensure Quick Response Mechanism.

ii. 264 forest front line staff have been posted in NCT of Delhi as per the jurisdiction for the implementation of DPTA, 1994, IFA, 1927, WPA, 1972 and V(SES)A, 1980 as tabulated below:

S.No	Name of the Posts	Nos.
1.	Forest Ranger	04
2.	Wildlife Inspector	01
3.	Dy. Range Officer	12
4.	Forester	25
5.	Forest Guard	215
6.	Wildlife Guard	07

- iii. As far as Forest/Tree Protection in NCT of Delhi is concerned, the area of NCT of Delhi has been divided into four territorial Forest Divisions each headed by Deputy Conservator of Forest (DCF). These forest divisions are divided into Forest Ranges, which are further divided into Forest Beats. The jurisdiction of Forest Divisions, Forest Ranges and Forest Beats have been clearly delineated and DCFs, Range Officers/ Deputy Range Officers and Foresters/ Forest Guards are posted accordingly to protect and preserve the Forests and Trees of NCT of Delhi in addition to other duties such as scientific management of forest, afforestation, wildlife management and protection, etc.
- iv. It is submitted that all the executive staff of the Forests Department, GNCTD have to undergo professional training as per the Recruitment Rules in the Central/State Forest Training institutes established for this purpose. In this regard, it is submitted that the recently recruited 210 Forest Guards have undergone 6 months

professional field training at Karnataka Forest Academy, Dharwad and Forestry Training Institute, Kanpur. The recently recruited 4 Forest Rangers have undergone 18 months professional training at Odisha Forest Rangers' College (OFRC), Angul. Further, the department regularly organizes subject specific training modules for the field staff.

9. It is submitted that the Department of Forests and Wildlife has created Green Helpline Portal for handling the complaints regarding tree offences whereby the complaints are first uploaded on the Green Helpline Portal by a dedicated team functioning in the Forest Control Room in the department's headquarters office. Complaints received via email, message & physical letter from Listening Post (LG), CPGRAM – Centralized Public Grievance Redress & Monitoring System, PGMS – Public Grievance Monitoring System portal, E-Forest Grievance are also being registered on Green Helpline Portal.

# PART II: STATUS OF NOTIFICATION AS RESERVED FOREST UNDER SECTION 20 OF IFA, 1927 AND BOUNDARY WALL CONSTRUCTION/ FENCING TO PROTECT SOUTHERN RIDGE RESERVE FOREST LAND

10. That in the judgment dated <u>15.01.2021</u> passed by Hon'ble National Green Tribunal in <u>O.A. No. 58 / 2013 titled Sonya Ghosh vs GNCTD</u>, it was directed by the Hon'ble NGT, to ensure the compliance of the direction in respect of the notification under section 20 of the Indian Forest Act, 1927. That the specific orders of the Hon'ble NGT are as follows;

"16. ..... we direct that the Delhi Government through the Chief Secretary, Delhi to ensure that requisite Notification under Section 20 of the Indian Forest Act, 1927 is issued within three months in respectof the area about which there is no controversy.

Further actions to be taken by the Delhi Government may include suitable protection by fencing/wall and vigilance. Identification of the remaining area and action plan for removing the encroachments be ensured within next three months. Execution of the action plan will be primarily under the Chief Secretary Delhi, who is also the Chairman of the Ridge Management Board.

17. We direct constitution of an **Oversight Committee(OC)** to be headed by DG Forest, MoEF&CC, Government of India with the Secretaries Revenue and Forest, Delhi Govt., the PCCF, Delhi, the concerned Deputy Commissioners, Delhi and the nominees of Police Commissioner, Delhi and the Forest Survey of India,

Dehradun as members. Main function of the OC will be to oversee progress with regard to the removal of encroachments from the Ridge, its protection by way of fencing/boundary wall and preparation of management plan for its restitution. The Committee will be free to co- opt any other authorities/Experts. The Nodal agency will be the PCCF, Delhi for coordination and compliance."

The copy of NGT judgment dated 15.01.2021 is annexed herewith as **Annexure-II**.

11. That in compliance of order dated 15.01.2021 of this Hon'ble Tribunal an Oversight Committee (OC) was constituted having DG Forest, MoEF&CC, Government of India as the Chairman with the Secretaries Revenue and Forest, Delhi Govt., the PCCF, Delhi, the concerned Deputy Commissioners, Delhi and thenominees of Police Commissioner, Delhi and the Forest Survey of India, Dehradun as member. The copy of the constitution order is annexed as Annexure –III.

- **12.**It is submitted that the Oversight Committee has conducted a total of 16 meetings in accordance with the directions of the Hon'ble National Green Tribunal, in the judgment dated 15<sup>th</sup>January 2021. The last meeting of the Oversight Committeewas held on 06.11.2024. The copies of the minutes of the first 16 meetings are annexed herewith as **Annexure-IV**(*Colly*).
- 13. That the Oversight Committee monitors various matters as mandated including removal of encroachment from forest land, status of notification under section 20, status of cases with the Forest Settlement Officer (FSO) and First Appellant Authority (AA), status of Tatima proceedings, status of boundary wall construction and stay order given by various courts and status and scheme of the working plan to implement the notification and protect the forest land from unauthorized encroachments and preserve and protect the Ridge area.
- 14.It is further submitted in WP(C) No. 9965/2016 titled Devinder Vs. LT. Governor, GNCTD & Ors. the Hon'ble High Court of Delhi passed direction vide order dated 08.01.2024 and 08.11.2023 regarding the notification under section 20 of Indian Forest Act, 1927. In compliance of the directions in the matter of WP (C) 9965/2016 titled as "Devinder Vs The Lt. Governor & Ors.", the status of notification u/s 20 of IFA and removal of forest encroachments has been filed on 14.12.2023, 08.01.2024 and 27.02.2024 by the Department of Forest and Wildlife, GNCTD. The copies of the said affidavits are being annexed as Annexure-V (Colly).
- 15. The updated status of notification under Section 20 of Indian Forest Act, 1927 as reviewed by Oversight Committee in its meeting dated 29.07.2024 is annexed herewith as **Annexure-VI**.

- 16. That in the judgment dated 15.01.2021 passed by Hon'ble National Green Tribunal in OA. No. 58/2013 titled "Sonya Ghosh Vs GNCTD", it was directed by the Hon'ble NGT, to ensure the compliance of the direction in respect of the notification under section 20 of the Indian Forest Act, 1927. That the specific orders of the Hon'ble NGT are as follows:
  - "15. We are thus of the view that there is urgent need to take necessary steps to protect the Ridge by taking necessary steps to finalize the notification under the section 20 of the Forest Act for reserved forest and protection by appropriate measures. The land about which there is clarity can be included in such notification and the remaining process can be undergone separately but expeditiously. No non-forest activity is permissible in Ridge area."

# 17. <u>Details of Notification as Reserved Forest under Section 20 of Indian</u> <u>Forest Act, 1927 for villages falling in the Southern Ridge:</u>

#### Land Owning Agency: Forest Department

As per the directions of the Hon'ble NGT order dated 15.01.2021 in OA no. 58/2013 titled Sonya Ghosh vs. GNCTD the notification under Section 20 of the IFA, 1927 is proposed in three-phase manner as follows:

**Phase-I:** All the khasras which are free from encroachment, with no pending Tatima proceedings, and no pending litigation before Courts, Forest Settlement Officer (FSO), or Appellate Authority, will be taken up in Phase I.

Phase-II: The following khasras will be taken up in Phase II:

- i. where there is encroachment, but no litigations are pending before FSO and Appellate Authority.
- ii. where Tatima proceedings are not required/pending.

iii. which were left during Phase I due to certain reasons.

**Phase-III:** All the following khasras will be taken up for notification after the completion of all required action by FSO and Revenue Department in due course of time, where:

- rights and concessions are yet to be settled by FSO and Appellate Authority.
- ii. Tatima proceedings are yet to be completed by the Revenue Department.

Status of progress in various phases is as below:

Phase I	i. Phase-I constitute approximately 3630.04 Ha area i.e.							
	about 58.4% of total Southern Ridge area							
	ii. Final notifications under section 20 in respect of 2							
	villages have been issued under Phase-I comprising a total							
	area of 96.16 Ha.							
	iii. An additional area of 3526.98 Ha in 13 villages is							
	proposed for notification.							
	Current status: The comments of Revenue Department							
	have been received and comments of the DDA are awaited							
	(due to urbanization of the 13 villages in Southern Ridge).							
	The file for notification is under process.							
Phase II	i. Area in <b>Phase-II</b> notification constitutes approximately							
	1594.52 Ha area i.e. about 25.71% of total Southern							
	Ridge area.							
	ii. Current status: The draft notification is being prepared.							

- Phase III i. Khasras in Phase-III constitute approximately 982.34 Ha area i.e. about 15.8% of total Southern Ridge area.
  - ii. Current status: The file for notification will be moved after completion of Tatima proceedings and Forest Settlement Officer and Appellate Authority cases.

#### **Court of Forest Settlement Officer (FSO)**

The Additional District Magistrate of the South, South-West and Headquarter in Govt. of NCT of Delhi have been designated as Forest Settlement Officer (FSO) for deciding the rights and claims before notification under Section 20 of IFA, 1927 as per notification dated 10.05.2006.

The copy of the notification dated 10.05.2006 is annexed as Annexure - VII.

#### **Court of First Appellate Authority**

The Divisional Commissioner (Revenue) in Govt. of NCT of Delhi has been designated as First Appellate Authority for deciding the appeals under section 17 to the order of the FSO court before final notification under Section 20 of IFA, 1927 as per notification dated 21.01.2022.

The copy of the notification dated 21.01.2022 is annexed as Annexure - VIII.

#### Status of Tatima (Partition) Proceedings in Southern Ridge

**Tatima:** Tatima (Partition) Proceedings are done under the provisions of Delhi Land Revenue Act, 1954 read with chapter 9 of the Punjab Land Revenue Act, 1887 from section 110 to 126 dealing with partition of land having different landowners.

Sl. No.	Village	No. of Khasras for which Tatima is to be	Tatima process completed	Tatima process initiated	
		Done			
1	Asola	15	4	12	
2	Ayanagar	35	0	20	
3	Bhatti	41	12	31	
4	Chattarpur	4	0	4	
5	Devli	12	0	8	
6	Dera Mandi	24	0	8	
7	Maidangarhi	13	0	4	
8	Nebsarai	3	1	2	
9	Jonapur	25	0	6	
10	Rajpur Khurd	3	0	0	
11	Saidulajaib	3	0	0	
12	Sahoorpur	2	0	2	
13	Satbari	3	0	2	
14	Tughlakabad	24	0	24	
15	Pul Pehladpur	1	0	1	
16	Ghitorni	1	1	0	
17	Rajokri	5	0	5	
18	Rangpuri	25	0	24	
	Total	239	18	153	

Tatima (Partition) proceedings (Proceedings for Division of Khasra Complete process of Tatima proceedings for successful notification of land as Reserve Forest under section 20 of IFA, 1927 consist of dividing the land after consensus of all landowners by SDM concerned, demarcation of land on ground and digitization of khasra based on ground demarcation.

**Tatima (Partition Proceedings):** Efforts are ongoing to complete the Tatima proceedings for various *min khasra* numbers belonging to the Forest Department. This process requires coordination between the Revenue Department and the Delhi Development Authority (DDA), due to their urbanization as per the notification issued in the year 2019. Numerous reminders and communications have been sent to expedite this process for the Southern Ridge.

# 18. <u>Details of Boundary Wall Construction / Repair for protection of</u> Reserved Forest falling in the Southern Ridge

That the department has carried out the construction/repair of total 86.5 km length of boundary wall to protect the ridge reserve forest land, which has been undertaken since the constitution of the Oversight Committee on 10.02.2021.

# PART III: STATUS OF ENCROACHMENT REMOVAL FROM THE RESERVE FOREST LAND IN SOUTHERN RIDGE IN THE NCT OF DELHI.

19. That the Status of Encroachments removal from forest land in NCT of Delhi is below:

Sl. No.	Village	on 05.04.2019	1 01110 , 04	Encroachment Left (Ha)	Forest Division
1	Aaya Nagar	14.5	1.73	12.77	South
2	Chhattarpur	21.3	0.32	20.98	South
3	Nebsarai	22.29	8.2	14.09	South
4	Sahoorpur	20.07	4.51	15.56	South
5	Devli	38.16	0.004	38.16	South
6	Asola	56.91	18.74	38.17	South
7	Bhatti	40.27	1.77	38.50	South
8	Maidangarhi	6.67	2.85	3.82	South
9	Saidulajab	9.2	0.41	8.79	South
10	Satbari	15.3	5.02	10.28	South
11	Jaunapur	24.2	12.7	11.50	South
12	Dera Mandi	33.6	20.75	12.85	South
13	Tughlakabad	33.9	2.5	31.40	South
14	Pulpehladpur	20.7	0.42	20.28	South
15	Rajokri	18.05	3.87	14.18	West
16	Rangpuri	20.7	6.323	14.63	West
17	Mahipalpur	1.40	0	1.40	West
18	Ghitorni	1.39	1.29	0.10	West

ı		T			
	- I	200 (1	04.4	20-46	İ
	Total	398.61	91 15	307.46	
	1 Otal	570.01	71.13	JU7.7U	İ

20. That the encroachment removal is carried out with the help of District Task Force (DTF) which is headed by jurisdictional District Magistrate (DM), Revenue Department.

## PART IV: STATUS OF PERMISSION WITH RESPECT TO IGNOU CAMPUS AT MAIDANGARHI

- 21. It is submitted that an Application No. 1570 of 2023 in W.P. (C) 4677 of 1985 was filed by the Indira Gandhi National Open University (IGNOU) for construction of admin block at IGNOU campus, Maidangarhi, New Delhi. In this regard, a meeting was held on 19.07.2024 under the Chairmanship of Member, Central Empowered Committee (CEC), and during the said meeting directions were issued to provide the exact details of the Khasra no. 690/574 in village Maidangarhi in which the project of Admin block of IGNOU is falling.
- 22.It is to be submitted that Khasra no. 690/574 in village Maidangarhi is forest land in pursuance of the Section 160 of the Delhi Land Reforms Act, 1954 vide Order file No. F/33(8)/07/S.K./Rev./2023, dated 05.05.1988, the land mentioned has been declared for the maintenance and development of forest and trees or any other work of public utility for the purposes of the said Act which may be specified by the Administrator from time to time. Also, as per affidavit filed by Divisional Commissioner in Hon'ble NGT in O.A. 58/2013 in the matter of Sonya Ghosh vs Govt. of NCT of Delhi, Khasra no. 690/574 in village Maidangarhi is min khasra in which Tatima is not available. Tatima proceedings is to be completed by SDM (Saket) as

per directions of Oversight Committee constituted by Hon'ble NGT vide order dated 15.01.2021.

Further, an Order file No. F/33(8)/07/S.K./Rev./2023 by the Revenue Department, Delhi Administration, dated 05.05.1988, is annexed as **Annexure IX.** 

23.It is submitted that the total area of khasra no. 690/574 in village Maidangarhi is 218 bigha 5 biswa, out of which 68 bigha 3 biswa is forest land, as per affidavit filed by Divisional Commissioner in Hon'ble NGT in O.A. 58/2013 in the matter of Sonya Ghosh vs Govt. of NCT of Delhi. Also, entire area of Khasra no. 690/574 in village Maidangarhi is falling in Southern Ridge, Morphological Ridge and Eco-sensitive Zone of Asola Bhatti Wildlife Sanctuary.

Copy of the Affidavit dated 05.04.2019 by the Divisional Commissioner-cum-Principal Secretary (Revenue) in Hon'ble NGT in O.A. 58/2013 in the matter of Sonya Ghosh vs Govt. of NCT of Delhi is annexed herewith as **Annexure X.** 

- 24. Further it is to submit that the status of notification under Section 20 of Indian Forest Act, 1927 of the Ridge Reserve Forest including Southern Ridge is also being monitored by the Hon'ble Supreme Court of India in WP(C) No. 202/1995 "T. N. Godavarman Vs. Uol & Ors.", and by the Hon'ble High Court of Delhi in WP(C) No. 9965/2016 "Devinder Vs. LG & Ors."
- 25. The Forest Department remains committed to overcoming these challenges with the support of all stakeholders and ensuring the Ridge continues to serve as a vital green lung for Delhi.

- 26. The Respondent is prepared to provide any additional information relevant to this matter if required by this Hon'ble Court.
- 27.It is humbly submitted that the respondent has the highestrespect and regard for orders of this Hon'ble Court. That the present Reply along with its Annexures is being placed before this Hon'ble Court for its consideration and further directions if any. The said respondent will do anything in its power to abide by the order/directions passed by this Hon'ble Court.

PLACE – NEW DELHI DATE- 20.01.2025

**Ankit Kumar, IFS** 

Deputy Conservator of Forests (Protection and Monitoring),
Department of Forests and Wildlife,
Govt. of National Capital Territory of Delhi

Through
Ms. Jyoti Mendiratta
Standing Counsel (GNCTD)

र्गजस्टी हैं हो .एस .-33002/94 REGISTERED NO. DL.-33002/94

भारत सरकार GOVERNMENT OF INDIA



प्राधिकार से प्रकाशित

#### PUBLISHED BY AUTHORITY

असाधार्गा EXTRAORDINARY

€ 73] NO. 73] विल्ली, संगतवार, सई 24, 1994/इमेस्ट 3, 1916 DELHI, TUESDAY, MAY 24, 1994/JYAISTHA 3, 1916 [पी. आर. डी. सं. 111 [P. R. D. NO. 111

भग IV PART IV

राष्ट्रीय राजधानी राज्य क्षेत्र, दिल्ली सरकार GOVERNMENT OF THE NATIONAL CAPITAL TERRITORY OF DELHI

कार्यालय श्राबकारी श्रायुक्त

श्<u>रिधस</u>ूचना

दिल्ली, 24 मई, 1994

सं. एफ. 10(32)/89-90/ब्राई.एम.एफ.एन./ब्राबकारी--2606-99:--दिल्ली खराव लाइसेंस नियमावली, 1976 के नियम 33 के उप नियम 12 के खण्ड (क) द्वारा प्रदत्त शक्तियों का प्रयोग करते हुए तथा राष्ट्रीय राजधानी क्षेत्र दिल्ली जासन, दिल्ली के उपराज्यपाल के पूर्व श्रनुमोदन सें बुद्ध पूर्णिमां के पर्व पर 25 मई, 1994 (बुधवार) को "मद्य-नियंध दिवस" के रूप में घोषित किया जाता है।

2. यह ग्रिधिसूचना राष्ट्रीय राजधानी क्षेत्र दिल्ली शासन में स्थित सभी ग्राई एम एफ एल व देशी शराब की बुकानों पर लागू होगी, जहां मदिरा विकय की जाती है।

ए.सी. खेर, ग्राबकारी ग्रायुक्त, दिल्ली

### OFFICE OF THE COMMISSIONER OF EXCISE

#### NOTIFICATION

Delhi, the 24th May, 1994

No. F. 10(32)|89-90|IMFL|Ex|2606-99.—In exercise of the powers conferred under clause (a) of Sub-Rule (12) of Rule 33 of the Delhi Liquor Licence Rules, 1976 and with the prior approval

of Lt. Governor of the National Capital Territory of Delhi, it is hereby ordered that 25th May, 1994 shall be observed as 'DRY DAY' in the National Capital Territory of Delhi on account of BUDH PURNIMA'.

2. This notification shall be applicable to all retail shops of IMFL Country Liquor, selling liquor in the National Capital Territory of Delhi.

A. C. KHER, Commissioner of Excise, Delhi.

1288 DG/94

(1)

विकास विभाग

#### ग्र**धिस्**चनाएं

#### दिल्ली, 24 मई, 1994

संख्या न . फाइल 10(42)/I/पी.ए./उ.व.स./93/2012(I)—भारतीय वन ग्राधिनियम, 1927(1927)का ग्राधिनियम कमांक 16) की धारा 4 के उपवन्धों के अनुसरण में राष्ट्रीय राजधानी राज्य क्षेत्र दिल्ली के उप राज्यपाल एतद्हारा निम्न "क" भनूसुची में उल्लिखित भूमि को ग्रारक्षित वन घोषित करते हैं।

#### यनुसूची —"क"

सारी वन भूमि तथा बंजर भूमि की जो सरकार की सम्पत्ति है या जिस पर सरकार का मालिकाना अधिकार है।

 राष्ट्रीय राजधानी राज्य क्षेत्र दिल्ली में उत्तरी पहाड़ी (रिज) की विभिन्त दिशाओं में सीमाएं उत्तर में: जुबली हाल, सरकारी पैट्रोल पंप, मस्जिद, मालरोड । दक्षिण में: पुरानी जी.टी. रोड तथा रानी झांसी मार्ग का

चौराहा, पुरानी सब्जी मंडी।

पूर्व में : माल रोड, राजपुर रोड, दिल्ली नगर निगम के कार्यालय के पीछे।

पश्चिम में : बर्फेखाना, मह्कागंज, धोबीधाट, और विश्व विद्यालय

मार्ग

(अनुमानित क्षेत्रफल 87 हैक्टर)

 राष्ट्रीय राजधानी राज्य क्षेत्र दिल्ली में मध्यवर्ती पहाड़ी (रिज) की विभिन्न दिशाओं में सीमाएं उत्तर में : लिक रोड के साथ संस्थागत एरिया।

दक्षिण में : धोला कुम्रां, मिलिटरी फार्म, सरदार पटेल मार्ग ।

पूर्व में : मंदिर मार्ग, संस्थागत एरिया तथा विलिग्डन कैसेंट अस्पताल ।

पश्चिम में : इंदर पुरी रोड, एवं नारायणा औद्योगिक क्षेत्र।

(अनुमानित क्षेत्रफल 864 हैक्टर)

 राष्ट्रीय राजधानी राज्य क्षेत्र दिल्ली में दक्षिण मध्यवर्ती पहाड़ी (रिज) की विभिन्न दिशाओं में सीमाएं। उत्तर में: कुतुब संस्थागत एरिया। दक्षिण में: बसंत कुज, किशन गंज।

पूर्व में और ग्राविद मार्ग, नजारिका बाग।

(अनुमानित क्षेत्रफल 626 हैक्टर)

पश्चिम में :

जवाहरलाल विश्वविद्यालय रोड, वसंत कुंज, महरौली।

4. राष्ट्रीय राजधानी राज्य क्षेत्र दिल्ली में दक्षिण पहाड़ी (रिज) उत्तर में : की विभिन्न दिशाओं में सीमाएं। पावर लाइन, महिंपालपुर से सुलतान गौरी, मकबरा तक टेलीफोन लाइन, सुल्तानपुर, गौरी मकबरा से मेन पावर लेन व रोड के चौराहे तक घटोरनी की पश्चिमी सीमा, ग्राया नगर की पश्चिमी सीमा, जीनपुर की दक्षिण सीमा, असोला गांव की पूर्वी सीमा, शाहपुर की पूर्वी सीमा, चांदन होला की पूर्वी सीमा, सतबड़ी की पूर्वी सीमा, मैदान गढ़ी की पूर्वी सीमा, नायावसराय की दक्षिणी सीमा, देवली की दक्षिणी सीमा, पूर्वी सीमा तथा ग्रादिलाबाद के खंडहरों।

दक्षिण में: हरियाणा राज्य की सीमा।

पूर्व में : सूरज कुंड रोड तथा हरियाणा राज्य की सीमा।

पश्चिम में : हरियाणा राज्य रजोकरी की पूर्वी सीमा, मलिकपुर

करोही वरंगपुरी की पूर्वी सीमा।

(ग्रनुमानित क्षेत्रफल 6200 हैक्टर)

### DEVELOPMENT DEPARTMENT

#### NOTIFICATIONS

Delhi, the 24th May, 1994

No. F.10(42)-I/PA/DCF/93/2012-17(I)—In pursuance of the provisions of Section-4 of the Indian Forest Act, 1927 (Act No. 16 of 1927) the Lt. Governor, of National Capital Territory of Delhi hereby declares the lands mentioned in Schedule 'A' below as reserved forest.

#### SCHEDULE 'A'

All forest lands and wastelands which is the property of the government of over which government has proprietary rights in:

I. Northern Ridge in National Capital Territory of Delhi, surrounded on

North by

Jubilee Hail, Govt. Petrol Pump, Masjid, Mall Road.

South by

Crossing of Old G.T. Road and Rani Jhansi Marg, Old Subzi Mandi.

East by

Mall Road, Rajpur Road, Behind MCD Office.

Ice Factory, Malka Ganj, Dhobighat,

West by

and University Road.

(Approx.mate area 87 ha.)

II. Central Ridge in NCT of Delhi, surrounded

North by South by

Link Road along Institutional area.

Dhaulakuan Military Farm, Sardar Patel

East by

Marg

Mand'r Marg, Institutional area and

Willingdon Crecent.

West by

Indexpuri Road and Naraina Industrial

(Approximate area 864 ha.)

III. South Central Ridge in NCT of Delhi,

surrounded on

North by

Qutab Institutional area. South by Vasant Kunj, Kishan Ganj,

East by

Aurobindo Marg, Nazarika Bagh.

West by

Jawahar Lal University Road, Vasant Kunj,

Mehrauli.

(Approximately area 626 ha.)

IV. Southern Ridge in NCT of Delhi

North by

Power line from Mahipalpur to Sultan Gauri Tomb, Telephone Line from Sultan Pur Ghauri Tomb to crossing of Main Power Line & Road, Western Boundary of Western boundary of Aya Ghatorni, Nagar, Southern Boundary of Jaunapur, Southern Boundary of Fatehpur Beri, Eastern Boundary of Asola Village, Eastern Boundary of Shahpur, Eastern Boundary of Chandanhola, Eastern Boundary of Satbari, Eastern Boundary of Maidan Garhi, Southern Boundary of Naib Sarai, South Eastern Boundry of Deoli and Adilabad ruins.

South by

State of Haryana.

East by

Surajkund Road and State of Haryana.

West by

State of Haryana, Eastern Boundary of Rajokari, Eastern Boundary of Malikpur, Kohi & Rangpuri.

(Approximate area 6200 ha.)

संख्या फाइल  $10(42)/I/\Pi$ .ए./उ.व.स./93/2018-23(II).—भारतीय वन ग्रधिनियम, 1927 (1927 की ग्रधिनियम संख्या 17) की धारा 4 की उपधारा 1 के खंड (ग) के अनुसरण में राष्ट्रीय राजधानी राज्य क्षेत्र दिल्ली के उप राज्यपाल ग्रितिरिक्त जिला मजिस्ट्रेट (ए.ढी.एम.) को राजपन्न की ग्रधिसूचना संख्या एफ.  $10(42)/I/\Pi$ .ए./उ.व.स./93(I) दिनांक 24 मई, 1994 में विणत सीमाओं के भीतर पड़ने वाली भूमि में या उस पर होने वाले वन उत्पाद में या उस पर किसी व्यक्ति के किन्हीं ग्रधिकारों के ग्रस्तित्व स्वरूप एवं विस्तार को निर्धारित करने एवं मारतीय वन ग्रधिनियम, 1927 के अध्याय 2 में दी गई व्यवस्था के श्रनुसार उसे निबटाने के लिये बन्दोबस्त ग्रधिकारी सहर्ष नियुक्त करते हैं।

राष्ट्रीय राजधानी राज्य क्षेत्र दिल्ली के उपराज्यपाल के आदेश एवं नाम से

जी.सी. जोशी, उप सचिव

No. F. 10(42)-I|PA|DCF|93|2018-23 (ii).—In pursuance of the provision of clause (c) of subsection (1) of section 4 of the Indian Forest Act, 1927 (Act No. 16 of 1927), the Lt. Governor of National Capital Territory of Delhi is pleased to appoint A.D.M. (Revenue) to be the Forest Settlement Officer to enquire into and determine the existence, nature and extent of any rights alleged to exist in favour of any person in or over any land comprised within such limits, as notified vide Notification No. 10(42)-IPA|DCF|93|(I)

dated 24th May, 1994 or in or over any forest produce and to deal with the same as provided in Chapter II of the Indian Forest Act, 1927.

By order and in the name of the Lt. Governor of National Capital Territory of Delhi,

G. C. JOSHI, Dy. Secy.

Item No. 05 to 08 Court No. 1

### BEFORE THE NATIONAL GREEN TRIBUNAL PRINCIPAL BENCH, NEW DELHI

Original Application No. 144/2015

Jaipal Singh Applicant

Versus

Lt. Governor, Delhi & Ors. Respondent(s)

WITH

Original Application No. 58/2013 (M.A No. 898/2013, M.A. No. 922/2017, M.A. No. 329/2018, I.A. No. 387/2019 & I.A. No. 388/2019)

Sonya Ghosh Applicant

Versus

Govt. of NCT of Delhi & Ors. Respondent(s)

WITH

Original Application No.116/2015 (M.A. No. 327/201 & M.A. No. 589/2015)

Prof. Imtiaz Ahmed & Ors. Applicant(s)

Versus

State of NCT of Delhi & Ors. Respondent(s)

WITH

M.A. No. 258/2015 IN

Original Application No. 10/2014

Pavit Singh Applicant(s)

Versus

The State of NCT Of Delhi & Ors. Respondent(s)

Date of hearing: 15.01.2021

CORAM: HON'BLE MR. JUSTICE ADARSH KUMAR GOEL, CHAIRPERSON HON'BLE MR. JUSTICE SHEO KUMAR SINGH, JUDICIAL MEMBER HON'BLE DR. NAGIN NANDA, EXPERT MEMBER

Applicant: Mr. Raj Panjwani, Senior Advocate (Amicus Curiae) and Mr.

Aagney Sail, Advocate in O.A. No. 58/2013 Ms. Meera Gopal, Advocate in O.A. No. 116/2015

Respondent: Mr. Sanjay Dewan, Advocate for Forest Department, NCT of Delhi

Mr. Kush Sharma, Advocate for DDA Ms. Puja Kalra, Advocate for North MCD

#### **ORDER**

- 1. The common issue in this group of matters is conservation and protection of Delhi Ridge which is an extension of Aravalli Range extending from Tughlaqabad and branching out in Wazirabad in the north and also other parts of Delhi.
- 2. The proceedings were initiated on the basis of news item titled Three Illegal Roads cut through forest' in Times of India dated 28.02.2013 on the basis of which OA 58/2013 was filed in March, 2013. The Application states that the Ridge protects the city from hot winds of the desert of Rajasthan. It has four zones- Northern Ridge in Delhi University, Central Ridge from Sadar Bazar to Dhaula Kuan, South West Central Ridge near JNU and Southern Ridge upto Asola and Bhatti Wildlife Sanctuary. It is further stated that the ecology of the Ridge is being destroyed, though it has been declared Reserved Forest vide Notification dated 22.05.1994 under Section 4 of the Indian Forest Act, 1927 (Forest Act) which is as follows:-

"No. F.10(42)-1/PA/DCF/93/2012-17(1) — In pursuance of the provisions of Section -4 of the Indian Forest Act, 1927 (Act No. 16 of 1927) the Lt. Governor, of National Capital Territory of Delhi hereby declares the lands mentioned in Schedule 'A' below as reserved forest.

#### SCHEDULE 'A'

All forest lands and wastelands which is the properly of the government, or over which government has proprietary rights in:

I	Northern	Ridge	in	National	North by Jubilee Hall, Government
	Capital	Territory	of	Delhi,	Petrol Pump.
	surrounde	ed on			South by Crossing of Old G.T. Road and Rani Jhansi Marg, Old Subzi Mandi.  East by Mall Road, Rajpur Road, Behind MCD Office.

		West by Ice Factory, Malka Ganj, Dhobighat, and University Road
		(Approximate area 87 ha.)
II	Central Ridge in NCT of Delhi, Surrounded on	North by Link Road along Institutional area.
		South by Dhaula Kuan, Military Farm, Sardar Patel Marg.
		East by Mandir Marg, Institutional area and Willingdon Crecent.
		West by Inderpuri Road and Naraina Industrial area
		(Approximately area 864 ha.)
III	South Central Ridge in NCT of	North by Qutab Institutional area.
	Delhi, Surrounded on	South by Vasant Kunj, Kishan Ganj.
		East by Aurobindo Marg, Nazarika Bagh.
		West by Jawahar Lal University Road, Vasant Kunj, Mehrauli
		Approximately area 626 ha.)
IV	Southern Ridge in NCT of Delhi surrounded on	North by Power line from Mahipalpur to Sultan Gauri Tomb, Telephone Line from Sultan Pur Gauri Tomb to crossing to main power line & Road, Western Boundary of Ghatorni, Western boundary of Aya Nagar, Southern Boundary of Jaunapur, Southern boundary of Fatehpur Beri, Eastern Boundary of Asola village, Eastern Boundary of Shahpur, Eastern Boundary of Chandanhola, Eastern Boundary of Satbari, Eastern Boundary of Maidan Garhi, Southern Boundary of Naib Sarai, South Eastern Boundary of Deoli and Adilabad ruins.
IV		North by Power line from Mahipalpur to Sultan Gauri Tomb, Telephone Line from Sultan Pur Gauri Tomb to crossing to main power line & Road, Western Boundary of Ghatorni, Western boundary of Aya Nagar, Southern Boundary of Jaunapur, Southern boundary of Fatehpur Beri, Eastern Boundary of Asola village, Eastern Boundary of Shahpur, Eastern Boundary of Chandanhola, Eastern Boundary of Satbari, Eastern Boundary of Maidan Garhi, Southern Boundary of Naib Sarai, South Eastern Boundary of Deoli

	Approxim	atel	ly area 620	00 ha.)	
	Boundary Rangpuri	of	Malikpur,	Kohli	&

**No. F.10(42)-I/PA/DCF/93/2018-23(ii).** – In Pursuance of the provision of clause (c) of sub-section (1) of section 4 of the Indian Forest Act, 1927 (Act No. 16 of 1927, the Lt. Governor of National Capital Territory of Delhi is pleased to appoint A.D.M. (revenue) to be the Forest Settlement Officer to enquire into and determine the existence, nature and extent of any rights alleged to exist in favour of any person in or over any land comprised within such limits, as notified vide Notification No. F.10(42)-IPA/DCF/93(I) dated 24<sup>th</sup> May, 1994 or in or over any forest produce and to deal with the same as provided in Chapter II of the Indian Forest Act, 1927."

- 3. As per the news item dated 28.02.2013, road cutting across Rajokri Forest in Southern Ridge area was illegally built resulting in unauthorized construction inside the forest and degradation of the forest. There are encroachments by private entities as well as religious institutions, as per preliminary report on the status of Sanjay van from November 2010 to May 2011 published by *Srishti*, an Environmental Group.
- 4. The Hon'ble Supreme Court issued directions for protection of the Ridge vide order dated 25.01.1996 and 13.03.1996 in *W.P.(C) No. 4677/85*, *M.C. Mehta v. U.O.I.* It was directed that the uncultivated surplus land of the Gaon Sabha falling in the Ridge area will not vest in the Gaon Sabha under Section 154 of the Delhi Land Reforms Act, 1954. It will be made available for 'Reserved Forest' of 50,480 Bighas and 16 Biswas (10,517-10 Acres) in 14 villages. The Notification dated 02.04.1996 issued in pursuance of the order of the Hon'ble Supreme Court is as follows:-

"Delhi, the 2nd April, 1996

**No.F.1(29)/PA/DC/95.**- Whereas the Supreme Court of India in I.A. No. 18 and 22 in Writ Petition (Civil) No. 4677/85 M.C. Mehta V/s Union of India & Others in their orders dated 25-1-96 and 13-3-96 have directed that uncultivated surplus land of Gaon Sabha falling in "Ridge" may be excluded from vesting in Gaon Sabha u/s 154 of the

Delhi Land Reforms Act, 1954 and made available for the purpose of creation of Reserved Forest.

Now, therefore, in exercise of powers conferred u/s 154 of the Delhi Land Reforms Act, 1954 (8 of 1954), the Lt. Governor of National Capital Territory of Delhi, hereby declares the uncultivated land of Gaon Sabha specified in Column 'III' and Annexure 'A' to 'N', situated in Southern Ridge in respect of Villages mentioned in Column 'II' of table given below as surplus land and lands at the disposal of Forest Department of Government of National Capital Territory of Delhi.

S. No.	Name of Village	Quantum of Gaon Sabha land Covered in ridge as declared under notified Ridge and proposed by Forest Deptt. for afforestation.	
I	II	III (Bigha-Biswa)	
1	Nebsarai	466-10	
2	Chatterpur	225-10	
3	Maidangarhi	4263-02	
4	Dera Mandi	9412-05	
5	Asola	8387-06	
6	Pulpehlad	99-04	
7	Devli	5175-06	
8	Rangpuri	1365-05	
9	Ayanagar	4121-02	
10	Rajokri	3106-01	
11	Bhatti	11101-19	
12	Ghitorni	732-14	
13	Saidulazab	65-19	
14	Jonapur	1979-13	
	Total in Bighas	50,480-16	
	Or		
	Total in Acres	10517.10	

- "
- 5. In the Application, reference has also been made to a complaint dated 28.03.2012 addressed to the Chief Conservator of Forest by one Pradip Krishen mentioning dumping of the waste on the Ridge and encroachments.
- 6. The matter was first taken up on 06.03.2013. Notice was issued to the Delhi Government, the Vice-Chairman, DDA, the Chairman of the Ridge Management Board (Chief Secretary, Delhi) and to the

Commissioner of Police, Delhi. Later, the MoEF&CC was also added as a party and Notice was issued to it.

- 7. Counter affidavit has been filed on 22.04.2013 by the Department of Forest and Wildlife, Delhi to the effect that Notification dated 04.04.1996 was issued by the Revenue Department that uncultivable surplus Gaon Sabha land will be given to the Forest Department. However, some part of the land was converted to Pedestrain path on which illegal road has been constructed in Rajokri Forest area. The Chief Conservator of Forest visited the site on 15.03.2013 and noticed the illegality. Meeting was held on 22.03.2013 to address the issue with the DDA and the Police officials. Work of dismantling the road started. A wall will be constructed to rule out rebuilding of the road. Reply by the DDA was filed on 22.04.2013 with regard to the protection of Sanjay van, which is part of the reserved forest. It was stated that the DDA has erected wall around Sanjay van and employed guards to stop vehicles therein. It has also sent complaints to the PWD and the Police against non-forestry activities. A copy of the minutes of meeting of the Ridge Management Board held on 10.07.2007, under the Chairman of the Chief Secretary who is the Chairman of the Ridge Management Board has also been annexed.
- 8. The matter has been dealt with on several hearings in the last almost eight years. Reference may only be made to some significant orders by which the issue was dealt with. On 21.07.2016, the Tribunal required filing of a time schedule for demarcation of the Ridge area in South District and New Delhi, Vasant Vihar, Sub-Division. On 16.08.2016, the Tribunal directed the SDM Saket, SDM Mehrauli, SDM Vasant Vihar and SDM Kalkaji Sub-Division to carry out demarcation accordingly. On 09.02.2018, the Tribunal directed completion of demarcation within one month. On 11.03.2019, the Tribunal dealt with the matter in the presence

of the Principal Secretary, Department of Revenue. The Tribunal directed the Principal Secretary, Revenue to give complete details of the forest area and the encroachments.

- 9. On 03.04.2019, the Divisional Commissioner-cum-Principal Secretary, Revenue Department filed affidavit giving status of demarcation of 19 villages based on TSM survey in compliance with the order of the Tribunal dated 11.03.2019 as follows:
  - Total Ridge Area = 71,310-18 Bighas/Biswas
  - Demarcated Area = 70,941-02
  - Handed over = 65,453-04
  - Not handed over = 5,487-18
  - Encroached area = 4,684-17

#### 10. Further details of the encroachments are:

. ENC	CROACHMENTS (Bighas-Biswas) -	Bighas-Bisu 4,684-17
5.1	Ayanagar Village -	172-00
	Ridge Area 4,028-09 AnnexureR10 (Pg.1588-1590)	
5.2	Chhattarpur Village -	253-08
<b>-</b> 0	Ridge Area 594-04 AnnexureR11 (Pg.1591-1594)	064.00
5.3	Neb Sarai Village	<b>264</b> -09
T 1	Ridge Area 590-01 AnnexureR12 (Pg. 1595-1599)	000.00
5.4	Shahoorpur Village -	238-03
5.5	Ridge Area 3,306-15 AnnexureR13 (Pg.1600-1601) <b>Devli Village</b>	452-14
5.5	Ridge Area 5,737-16 AnnexureR14 (Pg.1602-1610)	
5.6	Asola Village -	675-00
5.0	Ridge Area 9,268-13 AnnexureR15 (Pg.1611-1615)	
	Encroachment of 869-00 removed (Pg. 1657)	
5.7	Bhati Village -	477-14
	Ridge Area 12,845-12 AnnexureR16 (Pg.1616-1619) Encroachment of 1,486-00 removed (Pg. 1657-166)	
5.8	Maidangarhi Village -	79-03
	Ridge Area 5,055-16 AnnexureR17 (Pg.1620-1621)	
5.9	Saidulajab Village -	109-04
	Ridge Area 410-07 AnnexureR18 (Pg.1622-1623)	
5.10	Satbari Village -	181-17
	Ridge Area 1,625-03 AnnexureR19 (Pg.1624-1625)	
5.11	Jaunapur Village -	<b>287-05</b>
	Ridge Area 3,855-18 AnnexureR20 (Pg.1626-1631)	
5.12	Dera Mandi Village -	399-8.5
	Ridge Area 10,821-18 AnnexureR21 (Pg.1632-164)	· ·
5.13	Tughlakabad Village -	403-02
	Ridge Area 6,491-16 AnnexureR22 (Pg.1642-43)	046.00
5.14	Pulpehladpur Village Ridge Area 680-18 AnnexureR23 (Pg.1644) Encroachment of 8-00 removed (Pa. 1661)	246-03

214-0	Rajokari Village -	5.15
	Ridge Area 3,318-15 AnnexureR24 (Pg.1645-1650)	
	Encroachment of 1-18 removed (Pg. 1661)	
<b>246</b> -0.	Rangpuri Village -	5.16
	Ridge Area 1,793-17 AnnexureR25 (Pg.1651-1655)	
	Encroachment of 9-18 removed (Pg. 1661)	
17-0	Mahipalpur Village -	5.17
	Ridge Ārea 92-03 AnnexureR26 (Pg.1656)	
NIL	Ghitorni Village -	5.18
	Ridge Area 732-14	
NIL"	Rajpur Khurd Village -	5.19
	Ridge Area 60-09	

- 11. Learned Amicus points out that in respect of areas, which are unencroached and have already been demarcated and handed over to Forest Department as per stand of the Revenue Secretary as above, final Notification under Section 20 of the Forest Act should be issued forthwith. Such area should be covered by boundary wall/fencing in accordance with Section 6 to 8 of the Forest Act. The Forest Department should prepare Management Plan and the statutory authorities must regularly inspect the area and ensure that it is kept encroachment free. With regard to the remaining, the identified encroached areas should be retrieved in second phase by time bound action plan to be executed and monitored by the authorities for which there should also be high powered oversight Committee. We find merit in the suggestion and we propose to issue directions in these terms.
- 12. Under the scheme of the Forest Act, once Notification under Section 4 has been issued in respect of decision to constitute Reserved Forest by the State, no right can be acquired therein except by a decision of the State in terms of the said Act. There are provisions to deal with any claims in such area, including the remedy for appeal to the State.
- 13. Learned Counsel for the Forest Department is unable to point out any meaningful objection to the suggestions of learned Amicus except to submit that there are difficulties in removing encroachments.

- 14. We may note that the Ridge in Delhi has historical and environmental significance. It is made of quartzite rocks. It has special and distinct features and uses. It is part of Aravali hills. Reference may be made to discussion in Supreme Court judgement in *DDA v. Kenneth Builders & Developers (P) Ltd., (2016) 13 SCC 561*, at page 576, para 22 as follows:
  - ".....non-forestry use of land falling in the Ridge was permitted only after a development project was cleared or recommended by the Ridge Management Board and permitted by this Court. However, a decision was rendered by the Delhi High Court in a case filed by Ashok Kumar Tanwar [WP (C) No. 3339 of 2011 decided on 30-11-2011 to the effect that a development project on land outside the notified Ridge area but having morphological features conforming to the Ridge would also require clearance from the Ridge Management Board and this Court. Therefore, as far as the present case is concerned though the project land falls outside the Ridge but has morphological features conforming to the Ridge bringing it within the extended Ridge, the project of DDA involving nonforestry use of the land could be permitted only after obtaining clearance from the Ridge Management Board and after obtaining the permission of this Court."
- 15. We are thus of the view that there is urgent need to take necessary steps to protect the Ridge by taking necessary steps to finalise the notification under section 20 of the Forest Act for reserved forest and protection by appropriate measures. The land about which there is clarity can be included in such notification and the remaining process can be undergone separately but expeditiously. No non-forest activity is permissible in Ridge area.
- 16. In view of above, we direct that the Delhi Government through the Chief Secretary, Delhi to ensure that requisite Notification under Section 20 of the Indian Forest Act, 1927 is issued within three months in respect of the area about which there is no controversy. Further actions to be taken by the Delhi Government may include suitable protection by fencing/wall and vigilance. Identification of the remaining area and action

plan for removing the encroachments be ensured within next three months. Execution of the action plan will be primarily under the Chief Secretary Delhi, who is also the Chairman of the Ridge Management Board.

17. We direct constitution of an Oversight Committee (OC) to be headed by DG Forest, MoEF&CC, Government of India with the Secretaries Revenue and Forest, Delhi Govt., the PCCF, Delhi, the concerned Deputy Commissioners, Delhi and the nominees of Police Commissioner, Delhi and the Forest Survey of India, Dehradun as members. Main function of the OC will be to oversee progress with regard to the removal of encroachments from the Ridge, its protection by way of fencing/boundary wall and preparation of management plan for its restitution. The Committee will be free to co-opt any other authorities/Experts. The Nodal agency will be the PCCF, Delhi for coordination and compliance. First meeting of the Committee may be held within one month and thereafter review may be undertaken periodically preferably at least once in a month till the action plan is executed.

In view of the above, O.A. No. 58/2013 stands disposed of.

O.A. No. 144/2015 seeks removal of encroachment in South Ridge Forest for which no separate order is necessary. The same will stand disposed of. O.A. No. 116/2015 also seeks removal of encroachments from Rangpuri area in South Delhi which will also stand disposed of. O.A. No. 10/2014 which also involves similar issue has already been disposed of by an earlier order of this Tribunal dated 11.11.2014, wherein M.A. No. 258/2015 has been filed for enforcement of earlier order will also stand disposed of.

43 **3**1

We place on record our appreciation for the valuable assistance

rendered by learned Amicus.

All pending M.A.s/I.A. will also stand disposed of in view of the order

passed in main matter.

A copy of this order be forwarded to DG Forest, MoEF&CC,

Government of India with the Secretaries Revenue and Forest, Delhi Govt.,

the PCCF, Delhi, the concerned Deputy Commissioners, Delhi (through

PCCF Delhi) and the nominees of Police Commissioner, Delhi and the

Forest Survey of India, Dehradun by mail for compliance.

Adarsh Kumar Goel, CP

S.K. Singh, JM

Dr. Nagin Nanda, EM

January 15, 2021 Original Application No. 144/2015 and other connected matters

SN

11

#### DEPARTMENT OF FORESTS & WILDLIFE GOVERNMENT OF NCT OF DELHI A-BLOCK, 2<sup>ND</sup> FLOOR, VIKAS BHAWAN I.P.ESTATE, NEW DELHI-110002 TELEPHONE NO-01123370679, EMAIL-pccf-gnctd@delhi.nic.in

F. No. 1(2497)/Legal/HQ/2020-21/10354-66

Dated: 10.02.2021

#### REVISED OFFICE ORDER

In pursuance of the direction of Hon'ble NGT Order dated 15.01.2021 in O.A No. 58/2013 in the Matter of Sonya Ghosh Vs. GNCTD, an **Oversight Committee (OC)** headed by Director General Forest, MoEF&CC, GOI has been constituted and the composition of the committee is as under:

#### Composition of the Oversight Committee (OC):

(i)	Director General Forest, MoEF&CC	Chairman	
(ii)	Addl. Director General of Forests (FC), MoEF&CC, GOI	Co-opted Member (will act as chairman in absence of DGF and SS)	
(iii)	Principal Secretary/ Secretary (Revenue), Govt. of NCT of Delhi	Member	
(iv)	Principal Secretary/ Secretary (E&F), Govt. of NCT of Delhi	Member	
(v)	Director General (Forest), Forest Survey of India, Dehradun	Member	
(vi)	The Principal Chief Conservator of Forests, Govt. of NCT of Delhi	Member (Nodal Agency)	
(vii)	Special Commissioner of Police	Members	
(viii)	Deputy Commissioner (South)	Member	
(ix)	Deputy Commissioner (South-West)	Member	
(x)	Deputy Commissioner (New Delhi)	Member	
(xi)	Deputy Commissioner (South-East)	Member	

### The mandate of the Oversight Committee (OC) is mentioned as below:

- (i) To oversee progress with regard to the removal of encroachments from the Ridge;
- (ii) Its protection by way of fencing/boundary wall and preparation of management plan for its restitution.
- (iii) The Nodal agency will be the PCCF, Delhi for coordination and compliance.

This issues with the approval of the Competent Authority.

Yours sincerely,

SD/-

(Vipul Pandey, IFS)

DCF (P&M)

### r. No. 1(2497)/Legal/HQ/2020-21/10354-66

Dated: 10.02.2021

#### Copy to:

- PS to Director General Forest, MoEF&CC, Jal Wing, 4<sup>th</sup> Floor, MoEF&CC, Indira Paryavaran Bhawana, Jorbagh Road, New Delhi-110003.
- PS to Addl. Director General of Forests, MoEF&CC, GOI, Jal Wing, 5<sup>th</sup> Floor, MoEF&CC, Indira Paryavaran Bhawana, Jorbagh Road, New Delhi-110003.
- 3. PS to Principal Secretary/ Secretary (Revenue), Govt. of NCT of Delhi, Office of Divisional Commissioner, Revenue Department (HQ), GNCTD, 5, Sham Nath Marg, Delhi-110054
- 4. PS to Principal Secretary/ Secretary (E&F), Govt. of NCT of Delhi, C-Wing, Delhi Secretariat.
- 5. PS to Director General (Forest), Forest Survey of India, Kaulagarh Road, P.O, IPE Dehradun-248195.
- PS to The Principal Chief Conservator of Forests, Department of Forests and Wildlife, Govt. of NCT of Delhi.
- 7. PS to Special Commissioner of Police, Office of the Commissioner of Police, Delhi, Police Headquarters, Jai Singh Road, New Delhi 110001.
- 8. Deputy Commissioner (South), South Delhi, M.B. Road, Saket, New Delhi-110068.
- 9. Deputy Commissioner (South-West), Old Terminal Tax Building Kapashera, New Delhi-37.
- Deputy Commissioner (New Delhi), New-Delhi, District Magistrate Office New Delhi,
   Jam Nagar House, Sahajahan Road, New Delhi 110011.
- 11. Deputy Commissioner (South-East), Old Gargi College Building,lajpat Nagar-IV New Delhi -110024.

Yours sincerely,

SD/-

(Vipul Pandey, IFS)

DCF (P&M)

#### Distribution to:

- 1. PS to Chief Secretary, Delhi Secretariat, IP Estate, IP Estate, New Delhi.
- 2. PS to Addl. Chief Secretary, Delhi Secretariat, IP Estate, IP Estate, New Delhi.

34

#### DEPARTMENT OF FORESTS & WILDLIFE GOVERNMENT OF NCT OF DELHI A-BLOCK, 2<sup>ND</sup> FLOOR, VIKAS BHAWAN I.P.ESTATE, NEW DELHI-110002 TELEPHONE NO-01123370679, EMAIL-pccf-gnctd@delhi.gov.in

F.1(2497)/Legal/HQ/20-21/105 93-10608

Date:/5702/2021

MINUTES OF THE FIRST MEETING OF OVERSIGHT COMMITTEE HELD ON 12.02.2021 AT 11:00 AM REGARDING THE HON'BLE NGT ORDER DATED 15.01.2021 IN O.A. NO. 58/2013 IN THE MATTER OF SONYA GHOSH VS GNCTD

First meeting of the Oversight Committee which has been constituted vide order no. F.1(2497)/Legal/HQ/2020-21/10354-66 dated 10.02.20 (annexed at **Annexure-I**) was held on 12.02.2021 under the Chairmanship of Director General Forest and Special Secretary, MoEF&CC, Govt. of India regarding the Hon'ble NGT Order dated 15.01.2021 in O.A. No. 58/2013 in the matter of Sonya Ghosh Vs. GNCTD.

### Issues discussed and decisions taken in the meeting are as follows:

- 1. Progress of notification under section 20 of IFA 1927:
  - PCCF informed that Divisional Commissioner has taken meeting of all DCs and DCFs and fixed following targets:
    - All the DCFs have been directed to start the procedure of notifying the Reserved Forest under Section 20, IFA, 1927 which are without encroachment or free of encroachment.
    - Sub Divisional Magistrates have been directed to complete all the tatima proceedings within one month.
    - FSOs have been directed to complete all the rights settlement within 45 days. FSOs should take regular hearings on day to day basis and Khasra No. for which rights are settled will be made free of encroachment and will be added in the list of latest notifications.
    - FSO have been directed not to entertain new applications under Indian Forest Act, 1927 as Section 5 of said act, bars accrual of new-rights.
    - District Task Force under Deputy Commissioner shall prepare weekly schedule of removal of encroachment and actions be taken accordingly.
    - Weekly meetings to be held at the level of PCCF/HOD to review the progress of the status.
  - ii) Department of Forest and Wildlife, GNCTD conveyed that draft notification is under preparation by them for all khasras identified as forest area with following information:

- a) Khasra no.s with area and all khasras surrounding it,
- b) Map of village with geo coordinates of corners of each khasra,
- c) All areas free from settlement proceedings and tatima proceedings,
- d) All areas having no court cases.
- DDA has been requested to provide list of Khasra no.s which are free of litigation in their possession, ie, Central Ridge, Northern Ridge and South Central Ridge. They are also requested to provide complete list of khasras (in their possession) depicting status of settlement of rights, along with court cases pending in respect of them. Forest settlement Officers also have been advised to not to entertain frivolous cases.
- iv) Joint survey of Revenue Department, Forest Department & other allottee Departments will be done to compile geo coordinates of all the corners of khasra notified under Section 4.
- Department of Forest and Wildlife, GNCTD has been directed to start the process of declaration of Reserve Forest under Section 20 immediately.
- 2. Protection of land made free of encroachment and status of management plan:
  - i) It has been conveyed that for this purpose 147 security guards have been engaged under funds available with Delhi Ridge Management Board for securing the Ridge area which are free from encroachment and six vehicles have been procured for regular patrolling of sensitive Ridge area.
  - ii) As temporary fencing is being taken up around land having encroachments, it has also been directed to construct permanent boundary wall around area free from encroachments.
  - iii) It has also been advised to conduct regular encroachment removal drives to thwart any attempt of fresh encroachment.
  - iv) Considering concerns about absence of police during important encroachment removal drives, it is required that representative of police Department of sufficient seniority should represent their Department. They have been directed to continuously provide support during these encroachment removal drives and the matter may be brought in to the notice of Commissioner of Police, Delhi.
  - v) It has been directed to complete all the management plans that are being prepared by Department of Forest and Wildlife, GNCTD, viz. Working Plan and Ecological Restoration of Central Ridge. Wildlife Management Plan also be updated as and when due.
- Encroachment removal plan:

For removal of encroachment following have been discussed:

- DC (S) in coordination with all concerned SDMs is preparing weekly schedule for removal of encroachments.
  - ii) District Task Force is also coordinating with DUSIB for resettlement of displaced encroachers.
- iii) It has been decided that small encroachments should be taken up on priority and fortnightly progress report will be submitted to Oversight Committee.
- Director General of Forests, MoEF&CC appreciated the effort of the State for taking up the adequate and necessary steps for declaration of Reserve Forest under section 20 of IFA 1927.
- 5. The next meeting of the Oversight Committee will be held within one month.

\*\*\* The meeting ended with vote of thanks to the chair. \*\*\*

This issues with the approval of the Competent Authority.

(Ishwar Singh) PCCF & HOD, GNCTD

# F. 2497)/Legal/HQ/20-21/ 10593-10808

Date: /57/02/2021

#### Copy to:

- 1. PS to Director General Forest, MoEF&CC, Jal Wing, 4<sup>th</sup> Floor, MoEF&CC, Indira Paryavaran Bhawana, Jorbagh Road, New Delhi-110003.
- 2. PS to Addl. Director General of Forests (FC), MoEF&CC, GOI, Jal Wing, 5th Floor, MoEF&CC, Indira Paryavaran Bhawana, Jorbagh Road, New Delhi-110003.
- PS to Principal Secretary/ Secretary (Revenue), Govt. of NCT of Delhi, Office of Divisional Commissioner, Revenue Department (HQ), GNCTD, 5, Sham Nath Marg, Delhi-110054
- 4. PS to Principal Secretary/ Secretary (E&F), Govt. of NCT of Delhi, C-Wing, Delhi Secretariat.
- 5. PS to Commissioner of Police, Office of the Commissioner of Police, Delhi, Police Headquarters, Jai Singh Road, New Delhi 110001.
- 6. PS to Director General, Forest Survey of India, Kaulagarh Road, P.O, IPE Dehradun-248195.
- 7. CCF, Department of Forests and Wildlife, Govt. of NCT of Delhi.
- 8. Deputy Commissioner (South), South Delhi, M.B. Road, Saket, New Delhi-110068.
- 9. Deputy Commissioner (South-West), Old Terminal Tax Building Kapashera, New Delhi-37.
- 10. Deputy Commissioner (New Delhi), New-Delhi, District Magistrate Office New Delhi, 12/1, Jam Nagar House, Sahajahan Road, New Delhi 110011.
- 11. Deputy Commissioner (South-East), Old Gargi College Building,lajpat Nagar-IV New Delhi 110024.
- 12. DCF (S), Department of Forests and Wildlife, Govt. of NCT of Delhi.
- 13. DCF (W), Department of Forests and Wildlife, Govt. of NCT of Delhi.
- 14. DCF (N), Department of Forests and Wildlife, Govt. of NCT of Delhi.

#### Distribution to:

- 1. PS to Chief Secretary, Delhi Secretariat, IP Estate, IP Estate, New Delhi.
- 2. PS to Addl. Chief Secretary, Delhi Secretariat, IP Estate, IP Estate, New Delhi.

(Ishwar Singh)
PCCF & HOD, GNCTD



### DEPARTMENT OF FORESTS & WILDLIFE GOVERNMENT OF NCT OF DELHI A-BLOCK, 2<sup>ND</sup> FLOOR, VIKAS BHAWAN I.P.ESTATE, NEW DELHI-110002 TELEPHONE NO-01123370679, EMAIL-pccf-gnctd@delhi.nic.in

F. No. 1(2497)/Legal/HQ/2020-21/10354-66

Dated: 10.02.2021

#### REVISED OFFICE ORDER

In pursuance of the direction of Hon'ble NGT Order dated 15.01.2021 in O.A No. 58/2013 in the Matter of Sonya Ghosh Vs. GNCTD, an **Oversight Committee (OC)** headed by Director General Forest, MoEF&CC, GOI has been constituted and the composition of the committee is as under:

#### Composition of the Oversight Committee (OC):

(i)	Director General Forest, MoEF&CC	Chairman	
(ii)	Addl. Director General of Forests (FC), MoEF&CC, GOI	Co-opted Member (will act as chairman in absence of DGF and SS)	
(iii)	Principal Secretary/ Secretary (Revenue), Govt. of NCT of Delhi	Member	
(iv)	Principal Secretary/ Secretary (E&F), Govt. of NCT of Delhi	Member	
(v)	Director General (Forest), Forest Survey of India, Dehradun	Member	
(vi)	The Principal Chief Conservator of Forests, Govt. of NCT of Delhi	Member (Nodal Agency)	
(vii)	Special Commissioner of Police	Members	
(viii)	Deputy Commissioner (South)	Member	
(ix)	Deputy Commissioner (South-West)	Member	
(x)	Deputy Commissioner (New Delhi)	Member	
(xi)	Deputy Commissioner (South-East)	Member	

# The mandate of the Oversight Committee (OC) is mentioned as below:

- (i) To oversee progress with regard to the removal of encroachments from the Ridge;
- (ii) Its protection by way of fencing/boundary wall and preparation of management plan for its restitution.
- (iii) The Nodal agency will be the PCCF, Delhi for coordination and compliance.

This issues with the approval of the Competent Authority.

Yours sincerely,

SD/-

(Vipul Pandey, IFS)

DCF (P&M)

# F. No. 1(2497)/Legal/HQ/2020-21/10354-66

Dated: 1002.2021

#### Copy to:

 PS to Director General Forest, MoEF&CC, Jal Wing, 4<sup>th</sup> Floor, MoEF&CC, Indira Paryavaran Bhawana, Jorbagh Road, New Delhi-110003.

2. PS to Addl. Director General of Forests, MoEF&CC, GOI, Jal Wing, 5th Floor, MoEF&CC,

Indira Paryavaran Bhawana, Jorbagh Road, New Delhi-110003.

3. PS to Principal Secretary/ Secretary (Revenue), Govt. of NCT of Delhi, Office of Divisional Commissioner, Revenue Department (HQ), GNCTD, 5, Sham Nath Marg, Delhi-110054

- 4. PS to Principal Secretary/ Secretary (E&F), Govt. of NCT of Delhi, C-Wing, Delhi Secretariat.
- 5. PS to Director General (Forest), Forest Survey of India, Kaulagarh Road, P.O, IPE Dehradun-248195.
- PS to The Principal Chief Conservator of Forests, Department of Forests and Wildlife, Govt. of NCT of Delhi.
- 7. PS to Special Commissioner of Police, Office of the Commissioner of Police, Delhi, Police Headquarters, Jai Singh Road, New Delhi 110001.
- 8. Deputy Commissioner (South), South Delhi, M.B. Road, Saket, New Delhi-110068.
- 9. Deputy Commissioner (South-West), Old Terminal Tax Building Kapashera, New Delhi-37.
- 10. Deputy Commissioner (New Delhi), New-Delhi, District Magistrate Office New Delhi, 12/1, Jam Nagar House, Sahajahan Road, New Delhi 110011.
- 11. Deputy Commissioner (South-East), Old Gargi College Building, lajpat Nagar-IV New Delhi -110024.

Yours sincerely,

SD/-

(Vipul Pandey, IFS)

DCF (P&M)

#### Distribution to:

1. PS to Chief Secretary, Delhi Secretariat, IP Estate, IP Estate, New Delhi.

2. PS to Addl. Chief Secretary, Delhi Secretariat, IP Estate, IP Estate, New Delhi.

# DEPARTMENT OF FORESTS & WILDLIFE GOVERNMENT OF NCT OF DELHI A-BLOCK, 2<sup>ND</sup> FLOOR, VIKAS BHAWAN I.P.ESTATE, NEW DELHI-110002 TELEPHONE NO-01123370679, EMAIL-pccf-gnctd@delhi.gov.in

F.1(2497)/Legal/HQ/20-21/13015-33

Date: 2 3 03.2021

MINUTES OF THE SECOND MEETING OF OVERSIGHT COMMITTEE HELD ON 16.03.2021 AT 3:30 PM REGARDING THE HON'BLE NGT ORDER DATED 15.01.2021 IN O.A. NO. 58/2013 IN THE MATTER OF SONYA GHOSH VS GNCTD

In pursuance of the Hon'ble NGT Order dated 15.01.2021 in O.A. No. 58/2013 in the matter of Sonya Ghosh Vs. GNCTD, the second meeting of Over Sight Committee was held on 16.03.2021 under the Chairmanship of Director General Forest and Special Secretary, MoEF&CC, Govt. of India.

Issues discussed and decisions taken in the meeting are as follows:

#### 1. Status of Encroachment Removal:

- PCCF, Delhi informed that the encroachment removal plan has been prepared by DCF (South) and DCF (West) for next 3 weeks subject to availability of police force. He requested that the deployment of police force needs to be rationalized to achieve timeline chalked out for the removal of encroachment.
- Special Commissioner of Police, Delhi gave assurance that all possible help shall be provided to the Department. However, sufficiently advance request should be made so that proper utilization of the police force could be worked out by the Head Quarter.
- Encroachment removal plan in Northern Ridge is scheduled on 18<sup>th</sup> March 2021.
- As there are numerous unauthorized colonies in the Ridge area, therefore, DUSIB has been approached by Revenue Department to speed up the process of shifting of unauthorized colonies outside forest land.
- PCCF, Delhi also shared the upto date status of encroachment removal done by the Department of Forest and Wildlife, GNCTD. The same is annexed at Annexure-I.

#### 2. Status of Boundary wall construction:

- A detailed status for construction of boundary wall was shared by PCCF, Delhi which is annexed at Annexure-II.
- DGF & SS, MoEF&CC pressed upon the issue that the local drainage channels and the hydrology of the area be kept undisturbed, as forests/ ridges in Delhi are the major rainwater catchments and their maintenance is essential to conserve the local ecosystem and biodiversity.

#### 3. Status of notification under section 20 of IFA 1927:

- PCCF, Delhi informed that the draft notification for Phase-I which covers 3934.26 Ha is prepared and expected to be submitted for approval of Government of NCT Delhi within next 7 days.
- The draft notification for Phase-II which covers 1222.56 Ha will be prepared by end of the current week and expected to be submitted for approval of Government of NCT Delhi within next 15 days.
- The tatima proceedings are awaited to be completed by Revenue Department, DGF & SS, MoEF&CC directed to complete all the pending cases positively within next one month.
- All the FSOs were requested to complete the settlement proceedings within next one month.

# 4. Preparation of Management Plan/ Working Plan:

 It was informed that FRI, Dehradun is preparing Working Plan for entire forest area in NCT of Delhi irrespective of ownership of forest land. The progress of preparation of working plan be reviewed by the Integrated Regional Office, MoEF&CC, and the same may be presented in the next meeting.

The next meeting of the Oversight Committee will be held within one month.

\*\*\* The meeting ended with vote of thanks to the chair. \*\*\*

This issues with the approval of the Competent Authority.

PCCF & HOD, GNCTD

# F.1(2497)/Legal/HQ/20-21/ \30\5-33

Date: \$2.03.2021

#### Copy to:

- Director General Forest, MoEF&CC, Jal Wing, 4th Floor, MoEF&CC, Indira Paryavaran Bhawana, Jorbagh Road, New Delhi-110003.
- 2. Addl. Director General of Forests (FC), MoEF&CC, GOI, Jal Wing, 5th Floor, MoEF&CC, Indira Paryavaran Bhawana, Jorbagh Road, New Delhi-110003.
- 3. Commissioner of Police, Office of the Commissioner of Police, Delhi, Police Headquarters, Jai Singh Road, New Delhi 110001.
- 4. The Vice Chairman (DDA), B block, 1st Floor, Vikas Sadan, New Delhi-110073.
- 5. Principal Secretary/ Secretary (Revenue), Govt. of NCT of Delhi, Office of Divisional Commissioner, Revenue Department (HQ), GNCTD, 5, Sham Nath Marg, Delhi-110054.
- 6. Principal Secretary/ Secretary (E&F), Govt. of NCT of Delhi, C-Wing, Delhi Secretariat.
- 7. Spl. Commissioner of Police, Armed Police, Office of the Commissioner of Police, Delhi, Jai Singh Road, New Delhi-110001.
- 8. Director General, Forest Survey of India, Kaulagarh Road, P.O, IPE Dehradun-248195.
- 9. CCF, Department of Forests and Wildlife, Govt. of NCT of Delhi
- 10. Deputy Commissioner (South), South Delhi, M.B. Road, Saket, New Delhi-110068.
- 11. Deputy Commissioner (South-West), Old Terminal Tax Building Kapashera, New Delhi-37.
- 12. Deputy Commissioner (New Delhi), New-Delhi, District Magistrate Office New Delhi, 12/1, Jam Nagar House, Sahajahan Road, New Delhi 110011.
- Deputy Commissioner (South-East), Old Gargi College Building, lajpat Nagar-IV New Delhi -110024.
- 14. DCF (S), Department of Forests and Wildlife, Govt. of NCT of Delhi.
- 15. Director (Admin/ Head of Office/ Law/ Rehabiliation/ Land/ Board/ BVK/ CS/ SUR/ Allotment), Punarwas Bhawan, I.P. Estate, New Delhi-110002.
- 16, DCF (W), Department of Forests and Wildlife, Govt. of NCT of Delhi.
- 17. DCF (N), Department of Forests and Wildlife, Govt. of NCT of Delhi.

#### Distribution to:

1. 'PS to Chief Secretary, Delhi Secretariat, IP Estate, IP Estate, New Delhi.

2. PS to Addl. Chief Secretary, Delhi Secretariat, IP Estate, IP Estate, New Delhi.

(Ishwar Singh)

PCCF & HOD, GNCTD

#### Annexure-I

#### **Encroachment Removal Status:**

S. No.	Name of Village	Total area under encroachment (in Bigha-Biswa) as on 05.04.2019	Total encroachment Removed in Financial year 2019- 2020 (in Bigha-Biswa)	Total encroachment Removed in Financial year 2020- 2021 (in Bigha-Biswa)
1.	Aaya Nagar	172 Bigha-00 Biswa	2 Bigha-00 Biswa	4 Bigha- 00 Biswa
2.	Chhattarpur	253 Bigha-08 Biswa	Nil	Nil
3.	Nebsarai	264 Bigha-09 Biswa	Nil	1 Bigha 10 biswa
4.	Sahoorpur	238 Bigha-03 Biswa	53 Bigha-19 Biswa	
5.	Devli	452 Bigha-14 Biswa	Nil	1 Biswa
6.	Asola	675 Bigha-00 Biswa	13 Bigha-13 Biswa	48 Bigha- 12 Bigha
7.	Bhatti	477 Bigha-14 Biswa	Nil	Nil
8.	Maidangarhi	79 Bigha-05 Biswa	28 Bigha-08 Biswa	2 Bigha-00 Biswa
9.	Saidulajab	109 Bigha - 04 Biswa	03 Bigha-00 Biswa	2 Bigha-00 Biswa
10.	Satbari	183 Bigha- 17 Biswa	60 Bigha- 00 Biswa	Nil
11.	Jaunapur	287 Bigha - 05 Biswa	113 Bigha-13 Biswa	2 Bigha- 15 Biswa removed in year 2020-21
12.	Dera-Mandi	399 Bigha - 8.5 Biswa	127 Bigha -09 Biswa	Nil
13.	Tughlakabad	403 Bigha – 07 Biswa	Nil	20 Bigha – 17 Biswa
14.	Pulpehladpur	246 Bigha – 03 Biswa	1 Bigha- 7 Biswa	1 Bigha- 7 Biswa removed in year 2020-21
15.	Rangpuri	255 Bigha – 19 Biswa	54 Bigha – 00 Biswa	Nil
16.	Rajokari	216 Bigha - 00 Biswa	37 Bigha -02 Biswa	Nil
17.	Ghitorni	16 Bigha – 10 Biswa	Nil	Nil
18.	Rajpur Khurd	0 Bigha – 0 Biswa	Nil	Nil

S. No.	Name of Village	Total area under encroachment (in Bigha-Biswa) as on 05.04.2019	Total encroachment Removed in Financial year 2019- 2020 (in Bigha-Biswa)	Total encroachment Removed in Financial year 2020- 2021 (in Bigha-Biswa)
19.	Mahipalpur	It is maintained by DDA and extent of encroachment is not available with Department.		
	Total	4241 Bigha- 17.5 Biswa (883.72 Acre or 354.90 Ha)	405 Bigha – 09 Biswa (84.46 Acre or 33.92 Ha)	83 Bigha – 02 Biswa (17.31 Acre or 6.95 Ha)

#### **Annexure-II**

#### **Status of Boundary Wall Construction:**

Name of Ridge	<b>Total Perimeter</b>	Wall Constructed
Northern Ridge	7.4 Km	Totally fenced except at encroachment. Once encroachment is removed wall will be completed
Central Ridge	25 Km	Because of fragmentation boundary wall to be constructed shall exceed 50 Km. The area in possession of Forest Department has been fully fenced by constructing 17 km of wall. Land managing agencies in Central ridge have secured the land with walls.
South Central Ridge	Not known	DDA has secured Sanjay Van with fencing.
Southern Ridge	172 Km	Existing wall is being digitized to assess exact length of wall to be constructed to protect the land. In the last 3 months, 15 km of wall has been constructed to protect the Southern Ridge.

# DEPARTMENT OF FORESTS & WILDLIFE GOVERNMENT OF NCT OF DELHI A-BLOCK, 2<sup>ND</sup> FLOOR, VIKAS BHAWAN I.P.ESTATE, NEW DELHI-110002 TELEPHONE NO-01123370679, EMAIL-pccf-gnctd@delhi.gov.in

F.1(2497)/Legal/HQ/20-21/5525-43

Date: 06.10.2021

# MINUTES OF THE THIRD MEETING OF OVERSIGHT COMMITTEE HELD ON 30.09.2021 AT 3:00 PM REGARDING THE HON'BLE NGT ORDER DATED 15.01.2021 IN O.A. NO. 58/2013 IN THE MATTER OF SONYA GHOSH VS GNCTD

In pursuance of the Hon'ble NGT Order dated 15.01.2021 in O.A. No. 58/2013 in the matter of Sonya Ghosh Vs. GNCTD, the third meeting of Over Sight Committee was called on 30.09.2021 at 3 PM under the Chairmanship of Director General Forest and Special Secretary. MoEF&CC, Govt. of India.

## Issues discussed and decisions taken in the meeting are as follows:

# 1. (I) Status of notification under section 20 (Phase-I, Southern Ridge):

SL. No.	Village	Total Area (in Ha)	Area sent for phase 1 Notification (in Ha)	Status of Comments from Revenue	Status of Notification	
1	Tughlakahad	544 84	332.97	Received	Comments received from Revenue Department and draft notification has been sent for approval of GNCTD on 28.09.2021.	
2	Rajpur khurd	5.61	5.61	Received	Comments received from Revenue Department and draft notification has been prepared for approval of GNCTD on	
3	Chattarpur	50.24	14.18	Received	02/09/21	
4	Dera Mandi	1090.36	707.12	Comments Awaited	Awaited	
5	Saidulaiaib	34 89	6.55	Comments Awaited	Awaited	
6	Sathari	143.15	71.68	Comments sought from DDA in few khasras	Under process	
7	Jaunapur	327.53	215.57	Comments Awaited	Awaited	
8	Maidangarhi	423.04	280.62	Comments received	Under process	
9	Nebsarai	49.36	9.19			
10	Ayanagar	343.18	261.86	Comments Awaited	Awaited	
11.	Asola	775.48	595.63	Comments received	Under process	
12	Bhatti	1119.67	793.68	View sought from DDA	Under process	
13	Devli	480.07	393.49	Comments Awaited	Awaited	
14	Sahoorpur	276.66	246.35	Comments Awaited	Awaited	
15	Mahipalpur	7.71	Nil	N/A	N/A	
16.	Rajokari	277.67	222.48	Received	Under process	
17.	Ghitorni	61.30	2.52	Received		
18	Rangpuri	150.08	89.30	Received	5000	
19	Pul Pehladpur	56.96	Nil .	N/A	N/A	
	Total Area	6210	4248.8	(Almost 68.4 % of area notif	ied under section 4 of Indian Forest Act, 1927)	

 PCCF, Delhi informed that draft notifications under Section 20 for Tughlakabad, Rajpur Khurd and Chhattarpur villages have been submitted for approval of Govt. of NCT of Delhi on 28.09.2021 and 02.09.2021 respectively.

- He also informed that comments from Revenue Department for Asola, Rajokari. Rangpuri and Ghitorni villages have been received and the draft notifications under Section 20 for these areas are under process. However, comments for the areas namely, Dera Mandi, Saidulajaib, Jaunapur, Ayanagar, Devli and Sahoorpur are still awaited from the Revenue Department.
- Pr. Secretary (E&F), GNCTD directed all DCs to send their comments to DCF (S) for the pending villages within 15 days.

[Action: Revenue Department/ Forest]

# 1. (II) Status of notification under section 20 (Phase-II, Southern Ridge):

SL. No.	Village	Total Area (in Ha)	Area for phase 2 Notification (in Ha)	Status of Notification
Ι.	Tughlakabad	544.84	202.42	Under preparation
2.	Rajpur khurd	5.61	NIL	Notification for this village completed in 1st phase.
3.	Chattarpur	50.24	34.09	rounted on for any vinage completed in 1st phase.
4.	Dera Mandi	1090.36	190.87	
5.	Jaunapur	327.53	110.75	
6.	Ayanagar	343.18	80.71	†
7,	Satbari	143.15	58.52	Under preparation
8.	Saidulajaib	34.89	23.23	
9.	Maidangarhi	423.04	122.12	
10.	Nebsarai	49.36	20.10	
11.	Asola	775.48	113.91	
12.	Bhatti	1119.67	111.22	
13.	Rangpuri	150.08	24.55	Under Process
14.	Sahoorpur	276.66	26.90	
15.	Devli	480.07	85.61	
16.	Rajokari	277.67	39.46	
17.	Ghitorni	61.30	0.86	1
18.	Mahipalpur	7.71	Nil	Under Process
19.	Pul Pehladpur	56.96	43.80	
	Total Area	6210	1,289.12	(Almost 20.8 % of area notified under section 4 o Indian Forest Act, 1927)

- DCF (S) was directed to complete the process of preparation of draft notification under Section 20 within one month, i.e. by 31<sup>st</sup> October 2021.
- DM/DCs were directed to send their comments on draft notification to DCF (S) in next one month, i.e. by 30<sup>th</sup> November 2021.
- Pr. Secretary (E&F), GNCTD directed to complete the entire process of preparation of notification for all the phases by 30<sup>th</sup> November 2021.

[Action: Forest]

# 1. (III) Status of notification under Section 20 of Other Ridges:

Name of Ridge	Total Area	Area proposed for notification	Status of Notification
Northern Ridge	131.54 Ha (87.0 Ha as per preliminary notification 1994)	131.54 Ha	Under Submission
South Central Ridge	626 Ha	Not Available	DDA has been requested to provide details of khasras under the South Central Ridge vide letter dated 02/07/2021 and 09/08/2021.
Central Ridge	1895 Ha (864 Ha as per preliminary notification 1994)	Not Available	DM (New Delhi) & DDA has been requested to provide details of khasras under the Central Ridge vide letter dated 18/06/2021.

 PCCF, Delhi informed that the draft notification under Section 20 for Northern Ridge is under submission stage. For Central Ridge DM (New Delhi) & DDA were requested to provide details of khasras which are still awaited.

[Action: DDA/ DM (New Delhi)]

#### 1. (IV) Matters pending with DDA:

- It was informed in the meeting that the matter regarding identification of khasras in Central Ridge and South Central Ridge and comments on acquired land by their department is long pending from DDA.
- DDA was asked to ensure that within 1 month all the pending issues shall be cleared from their end.

[Action: DDA/Forest]

#### 2. Status of Tattima Proceedings:

SL. No.	Village	No. of Khasras for which Tatimma is to be Done	Tatimma Process completed	Tatimma Process Initiated
1	Asola	14	2	12
2	Ayanagar	35		
3	Bhatti	38	1	33
4	Chattarpur	4		
5	Devli	Н		
6	Dera Mandi	11		
7	Maidangarhi	13		
8	Nebsarai	3		
9	Jonapur	5		
10	Saidulajaib	3		
11	Sahoorpur	1		l l
12	Satbari	2		

SL. No.	Village	No. of Khasras for which Tatimma is to be Done	Tatimma Process completed	Tatimma Process Initiated
13	Tughlakabad	1		1
14	Pul Pehladpur	1		1
15	Ghitorni	1	1	
16	Rajokri	5		
17	Rangpuri	19		
	Total	167	4	48

- PCCF, Delhi informed that due to the slow pace of Tattima proceedings and disposal of
  cases in FSO courts the preparation of draft notification is also being hindered.
- Pr. Secretary (E&F), GNCTD asked PCCF, Delhi to seek review report to assess the progress of Tattima proceedings every week.
- 30<sup>th</sup> November, 2021 was fixed as the last date for completion of Tattima proceedings.

[Action: Revenue]

#### 3. Status of Pending Cases in FSO Court:

Division	Total no. of cases	No. of Cases Disposed	No. of cases pending
South Forest Division	46 (5 new cases have been taken up by FSO after last meeting)	31 cases have been disposed off out of which in 21 cases judgment has been reserved by the Ld. Forest Settlement Officer and in respect of 10 cases final orders have been passed.	15
West Forest Division	8	6 cases have been closed however, all are reserved for final order to be passed.	2

• It has been decided in the meeting that by 31<sup>st</sup> October 2021 FSOs will pass orders for all the matters reserved for judgments and for rest of the matters orders shall be passes by 30<sup>th</sup> November 2021.

[Action: Revenue]

#### 4. Encroachment Removal:

SI. No.	Name of Village	Total encroachment Removed (in Ha)
1.	Aaya Nagar	Nil
2.	Chhattarpur	Nil
3.	Nebsarai	Nil
4.	Sahoorpur	Nil
5.	Devli	Nil
6.	Asola	4.06
7.	Bhatti	Nil
8.	Maidangarhi	0.16
9.	Saidulajab	0.16
10.	Satbari	Nil
11.	Jaunapur	0.23
12.	Deramandi	2.67
13.	Tughlakabad	1.74
14.	Pulpehladpur	0.11

SI. No.	Name of Village	Total encroachment Removed (in Ha)
15.	Rangpuri	4.51
16.	Rajokari	3.10
17.	Ghitorni	Nil
	Total	16.74 Ha

(More than 12 Ha of Forest land has been made free of encroachment since last meeting of Oversight Committee held on 16.03.2021)

- DCF (S) informed that after repeated requests assistance from Delhi Police regarding encroachment removal has not been received.
- Spl. Commissioner of Police conveyed to DCF (S) to send a formal letter stating all the
  requirements to Delhi Police and make a copy to him so that the action can be taken
  officially.

[Action: Forest/ Delhi Police]

#### 5. Construction of Boundary Wall:

SL. No.	Village	Boundary wall (in m)
1.	Asola	2705
2.	Sahoorpur	Nil
3.	Pulpehladpur	2252
4.	Deramandi	6519
5.	Jonapur	820
6.	Tughlakabad	800
7.	Ayanagar	2423
8.	Maidangarhi	1147
9.	Chhattarpur	784
10.	Nebsarai	520
11.	Saidulajaib	Nil
12.	Satbari	Nil
13.	Rangpuri	4178
14.	Rajokari	13000
15.	Ghitorni	425
Total		35,573

(More than 20 Km of wall has been constructed after last meeting of Oversight Committee held on 16.03.2021.)

 PCCF, Delhi informed that due to Covid-19 pandemic the progress regarding construction of boundary wall has been relatively slower than expected. There were some budgetary issues also that have been solved in last few months with the help of RMB fund and currently full-fledged work for construction of boundary wall is being undertaken.

[Action: Forest]

#### 6. Issues pending with DUSIB regarding rehabilitation of colonies:

- Issues regarding submitting a list of those Jhuggis in illegal colonies falling under Forest area and are proposed to be rehabilitated as per Delhi Slum and JJ Rehabilitation and Relocation Policy, 2015 and speeding up the process of rehabilitation of encroachers identified for rehabilitation by GNCTD is long pending with DUSIB.
- As any representative from DUSIB was not present in the meeting, it was directed to Forest Department to send a letter regarding this to Delhi Urban Shelter Improvement Board.

[Action: Forest/ DUSIB]

#### 7. Status of Management Plan:

 It was decided in the meeting that FRI. Dehradun may be requested to complete preparation of Working Plan of Delhi within next 6 months.

[Action: Forest]

\*\*\* The meeting ended with vote of thanks to the chair. \*\*\*

This issues with the approval of the Competent Authority.

(Ishwar Singh) PCCF & HOD, GNCTD

#### To:

- Director General Forest, MoEF&CC, Jal Wing, 4th Floor, MoEF&CC, Indira Paryavaran Bhawana, Jorbagh Road, New Delhi-110003.
- Addl. Director General of Forests (FC), MoEF&CC, GOI, Jal Wing, 5th Floor, MoEF&CC, Indira Paryavaran Bhawana, Jorbagh Road, New Delhi-110003.
- 3. Commissioner of Police, Office of the Commissioner of Police, Delhi, Police Headquarters, Jai Singh Road, New Delhi 110001.
- 4. The Vice Chairman (DDA), B block, 1st Floor, Vikas Sadan, New Delhi-110073.
- Principal Secretary/ Secretary (Revenue), Govt. of NCT of Delhi, Office of Divisional Commissioner, Revenue Department (HQ), GNCTD, 5, Sham Nath Marg, Delhi-110054.
- 6. Principal Secretary/ Secretary (E&F), Govt. of NCT of Delhi, C-Wing, Delhi Secretariat.
- Spl. Commissioner of Police, Armed Police, Office of the Commissioner of Police, Delhi. Jai Singh Road, New Delhi-110001.
- 8. Director General, Forest Survey of India, Kaulagarh Road, P.O, IPE Dehradun-248195.

Date: 0610.2021

## F.1(2497)/Legal/HQ/20-21/5525-43

- 9. CCF, Department of Forests and Wildlife, Govt. of NCT of Delhi.
- 10. Deputy Commissioner (South), South Delhi, M.B. Road, Saket, New Delhi-110068.
- 11. Deputy Commissioner (South-West), Old Terminal Tax Building Kapashera, New Delhi-37.
- Deputy Commissioner (New Delhi), New-Delhi, District Magistrate Office New Delhi, 12/1, Jam Nagar House, Sahajahan Road, New Delhi 110011.
- Deputy Commissioner (South-East), Old Gargi College Building, lajpat Nagar-IV New Delhi -110024.
- 14. DCF (S), Department of Forests and Wildlife, Govt. of NCT of Delhi.
- 15. Director (Admin/ Head of Office/ Law/ Rehabiliation/ Land/ Board/BVK/ CS/ SUR/ Allotment), Punarwas Bhawan, I.P. Estate, New Delhi-110002.
- 16. DCF (W), Department of Forests and Wildlife, Govt. of NCT of Delhi.
- 17. DCF (N), Department of Forests and Wildlife, Govt. of NCT of Delhi.

#### For information only:

1. PS to Chief Secretary, Delhi Secretariat, IP Estate, IP Estate, New Delhi.

2. PS to Addl. Chief Secretary, Delhi Secretariat, IP Estate, IP Estate, New Delhi.

(Ishwar Singh)

PCCF & HOD, GNCTD

Date:24.02.2022

# DEPARTMENT OF FORESTS & WILDLIFE GOVERNMENT OF NCT OF DELHI A-BLOCK, 2<sup>ND</sup> FLOOR, VIKAS BHAWAN I.P.ESTATE, NEW DELHI-110002

TELEPHONE NO-01123370679, EMAIL-pccf-gnctd@delhi.gov.in

F.1 (2497)/Legal/HQ/20-21/dcfhq-11

MINUTES OF THE FOURTH MEETING OF OVERSIGHT COMMITTEE HELD ON 18.02.2022 AT 3:00PM REGARDING THE HON'BLE NGT ORDER DATED 15.01.2021 IN O.A. NO. 58/2013 IN THE MATTER OF SONYA GHOSH VS GNCTD

In pursuance of the Hon'ble NGT Order dated 15.01.2021 in O.A. No. 58/2013 in the matter of Sonya Ghosh Vs. GNCTD, the fourth meeting of Over Sight Committee was held on 18.02.2022 at 3 PM under the Chairmanship of Director General Forest and Special Secretary (DGF & SS), MoEF&CC, Govt. of India.

#### Issues discussed and decisions taken in the meeting are as follows:

#### 1. Status of notification under section 20 (Phase-I, SouthernRidge):

SL. No.	Village	Total Area (in Ha)	Area sent for phase 1 Notification(in	Status of Comments from Revenue	Status of Notification
			Ha)	Department	
1.	Tughlakabad	544.84	332.97	Received	File has been submitted to law department for vetting of notification.
2.	Rajpur khurd	5.61	5.61	Received	File has been submitted to law department for vetting of notification.
3.	Chattarpur	50.24	14.18	Received	Notification has been issued
4.	Dera Mandi	1090.36	707.12	Comments Awaited	Draft notification has been circulated & comments are awaited from Revenue Dept.
5.	Saidulajaib	34.89	6.55	Comments Awaited	Draft notification has been circulated & comments are awaited from Revenu dept.
6.	Satbari	143.15	71.68	Comments sought from DDA in few khasras.	File has been submitted to law department for vetting of notification.

Total Area 6210 4248.8 (Almost 68.4 % of area notified section 4 of Indian Forest Act, 192)					
19.	Pul Pehladpur	56.96	Nil	N/A	N/A
18.	Rangpuri	150.08	89.30	Received	Notification has been issued
17.	Ghitorni	61.30	3.413	Received	Vetting has been done and the file is submitted for the approval of GNCTD
16.	Rajokari	277.67	222.48	Received	File has been submitted to law department for vetting of notification.
15.	Mahipalpur	7.71	Nil	N/A	N/A
14.	Sahoorpur	276.66	246.35	Comments Awaited	File has been submitted to law department for vetting of notification.
13.	Devli	480.07	393.49	Comments Awaited	Draft notification has been circulated & comments are awaited from Revenue Dept.
12.	Bhatti	1119.67	793.68	View sought from DDA	File has been submitted to law department for vetting of notification.
11.	Asola	775.48	595.63	Comments received	File has been submitted to law department for vetting of notification.
10.	Ayanagar	343.18	261.86	Comments Awaited	Draft notification has been circulated & comments are awaited from Revenue Dept
9.	Nebsarai	49.36	9.19	Comments received	File has been submitted to law department for vetting of notification
8.	Maidangarhi	423.04	280.62	Comments received	File has been submitted to law department for vetting of notification
7.	Jaunapur	327.53	215.57	Comments Awaited	Draft notification has be circulated & comments are awaited from Revenue Dept.

- PCCF, Delhi informed that final notification for Rangpuri and Chhattarpur villages have been already issued, 8 notifications have been submitted for vetting of law department, one notification has been submitted for approval of GNCTD after vetting of law department and comments are awaited from Revenue department for 5 villages.
- DM(South) and DM(South East)informed that Revenue department has not been able to take up any revenue work because of prevailing pandemic and now that pandemic has subsided swift action will be taken to complete the process of submission of comments within 15 days.
- Divisional Commissioner, GNCTD directed all DCs to send their comments to DCF (S) for the pending villages within 15 days i.e. by 07/03/2022.
- DGF & SS also asked Principal Chief Conservator of Forests, GNCTD to liaison with Law department for early vetting of all notifications by creating a uniform format for the notifications.

[Action: Revenue Department/ Forest]

#### 2. Status of notification under section 20 (Phase-II, Southern Ridge):

SL. No.	Village	Total Area (in Ha)	Area for phase 2 Notification(in Ha)	Status of Notification
1.	Tughlakabad	544.84	202.42	Draft notification has been circulated & comments are awaited from Revenue Dept.
2.	Rajpur khurd	5.61	NIL	Not required
3.	Chattarpur	50.24	32.53	Draft notification has been circulated & comments are awaited from Revenue Dept.
4.	Dera Mandi	1090.36	190.87	Draft notification has been circulated & comments are awaited from Revenue Dept.
5.	Jaunapur	327.53	110.75	Draft notification has been circulated & comments are awaited from Revenue Dept.

			<u> </u>	
6.	Ayanagar	343.18	68.05	Draft notification has been circulated & comments are awaited from Revenue Dept.
7.	Satbari	143.15	32.80	Draft notification has been circulated & comments are awaited from Revenue Dept.
8.	Saidulajaib	34.89	19.72	Draft notification has been circulated & comments are awaited from Revenue Dept.
9.	Maidangarhi	423.04	67.49	Draft notification has been circulated & comments are awaited from Revenue Dept.
10.	Nebsarai	49.36	18.84	Draft notification has been circulated & comments are awaited from Revenue Dept.
11.	Asola	775.48	113.91	Draft notification has been circulated & comments are awaited from Revenue Dept.
12.	Bhatti	1119.67	26.50	Draft notification has been circulated & comments are awaited from Revenue Dept.
13.	Rangpuri	150.08	24.55	Draft notification has been circulated & comments are awaited from Revenue Dept.
14.	Sahoorpur	276.66	26.90	Draft notification has been circulated & comments are awaited from Revenue Dept.
15.	Devli	480.07	65.80	Draft notification has been circulated & comments are awaited from Revenue Dept.
16.	Rajokari	277.67	39.46	Draft notification has been circulated & comments are awaited from Revenue Dept.

	Total Area	6210	1,289.12	(Almost 20.8 % of area notified under section 4 of Indian Forest Act, 1927)
19.	Pul Pehladpur	56.96	56.91	Draft notification has been circulated & comments are awaited from Revenue Dept.
18.	Mahipalpur	7.71	Nil	Draft notification has been circulated & comments are awaited from Revenue Dept.
17.	Ghitorni	61.30	0.86	Draft notification has been circulated & comments are awaited from Revenue Dept.

- Oversight committee was informed that draft notification for all the phase 2 areas have been completed and drafted and circulated for comments of revenue department.
- Divisional Commissioner, GNCTD directed all DCs to send their comments to DCF (S) for the pending villages within 15 days i.e. by 07/03/2022.
- DGF & SS stressed the need of issuance of notification in time bound manner.

[Action: Forest]

#### 3. Status of notification under Section20 of Other Ridges:

Name of Ridge	Total Area	Area proposed for notification	Status of Notification
Northern Ridge	170.74 Ha (87.0 Ha as per preliminary notification 1994)	170.74 Ha	File has been submitted to law department for vetting of notification.
South Central Ridge	626 Ha	254 Ha	File has been moved for Sanjay Van for an area of 254 Ha. DDA has been requested to provide details of khasras under the South Central Ridge vide

Central Ridge	1895 Ha (864 Ha as per preliminary notification 1994)	Not Available	letter dated 02/07/2021 and 09/08/2021.  DM (New Delhi) & DDA has been requested to provide details of khasras under the Central Ridge vide letter dated 18/06/2021.
Nanak Pura Ridge	7 Ha	Not Available	Under process

• PCCF, Delhi informed that the draft notification under Section 20 for Northern Ridge have been submitted for vetting of law Department. Further, draft notification for South Central Ridge and Central Ridge has been circulated for comments. Department is going to submit proposal for final notification within a fortnight. He also informed that draft notification for Nanakpura will be finalized within a month i.e. by 20/03/2022 and circulated for comments to speed up the process of notification.

[Action: Forest Department, DDA and other land owning agencies in **Central Ridge**]

#### 4. Matters pending with DDA:

- It was informed in the meeting that the matter regarding identification of khasras in Central Ridge and South Central Ridge and comments on acquired land by their department is long pending from DDA.
- DDA was asked to ensure that within 15 days i.e. by 07.03.2022 all the pending issues shall be cleared from their end as matter has already been delayed.

[Action: DDA/Forest]

## **5. Status of Tattima Proceedings:**

SL. No.	Village	No. of Khasras for which Tatimma is to be Done	Tatimma Process completed	Tatimma Process Initiated
1	Asola	14	5	9
2	Ayanagar	35	0	0
3	Bhatti	38	2	33
4	Chattarpur	4	not initiated	not initiated
5	Devli	11	not initiated	not initiated
6	Dera Mandi	11	0	0
7	Maidangar hi	13	not initiated	not initiated
8	Nebsarai	3	not initiated	not initiated
9	Jonapur	5	0	0
10	Saidulajaib	3	not initiated	not initiated
11	Sahoorpur	1	0	1
12	Satbari	2	not initiated	not initiated
13	Tughlakaba d	1	Nil	Nil
14	Pul Pehladpur	1	Nil	Nil
15	Ghitorni	1	Nil	0
16	Rajokri	5	1	1
17	Rangpuri	19	Nil	0
,	Total	167	8	44

• PCCF, Delhi informed that due to the slow pace of Tattima proceedings and disposal of cases in FSO courts the preparation of draft notification is also being hindered.

• DGF & SS directed that 50% of Tattima proceedings should be completed before next meeting of the Oversight Committee which has tentatively been fixed in the month of March.

[Action: Forest and Revenue]

#### 3. Status of Pending Cases in FSO Court:

Division	Total no. of cases	No. of Cases Disposed	No. of cases pending
South Forest Divisionest Division	58 (4 new cases have been taken up by FSO after last meeting)	39 cases have been disposed off out of which in 15 cases judgment has been reserved by the Ld. Forest Settlement Officer and in respect of 24 cases final orders have been passed.	19
West Forest Division	8	6 cases have been closed however, all are reserved for final order to be passed.	2

• DGF & SS directed FSO to be part of the meeting from next time and Department shall follow up all cases to ensure disposal of all cases with final orders on priority to comply with the directions of Hon'ble NGT.

[Action: Revenue Department]

Sl.	Name of	Total
No.	Village	encroachment
		Removed (in
		Ha)
1.	Aaya Nagar	Nil
2.	Chhattarpur	Nil
3.	Nebsarai	Nil
4.	Sahoorpur	Nil
5.	Devli	Nil
6.	Asola	10.99
7.	Bhatti	0.25
8.	Maidangarhi	0.16
9.	Saidulajab	0.16
10.	Satbari	Nil
11.	Jaunapur	0.56
12.	Deramandi	3.38
13.	Tughlakabad	2.14
14.	Pulpehladpur	0.31
15.	Rangpuri	5.47
16.	Rajokari	3.75
17.	Ghitorni	Nil
18	Mahipalpur	Nil
19	Rajpur	No
	Khurd	encroachment
		to be removed
	Total	27.17 Ha

(More than 10.43 Ha of Forest land has been made free of encroachment since last meeting of Oversight Committee held on 30.09.2021)

- It was informed to Oversight committee that there are many stay orders on demolition of the encroachment on Forest area. Further, the Delhi Slum and JJ Rehabilitation and Relocation Policy, 2015 possess hindrances in removal of encroachment.
- DGF & SS directed that all cases where stays have been given should be compiled by both Forest and Revenue Department and same should be submitted to him by 07/03/2022 for raising the issue with Hon'ble. Chief Justice of Hon'ble High Court, Delhi.

- DGF & SS also directed to hold a meeting with the Pr. Secretary looking after the DUSIB and chalk out a clear timeline for identification and removal of encroachment from Forest area.
- DGF & SS also directed that DCF and DC of concerned area with encroachment should hold a meeting and chalk out a clear timeline for removal of encroachment and submit the same by 21/03/2022 for monitoring by Oversight Committee.

[Action: Forest/ Delhi Police/Revenue]

#### 5. Construction of Boundary Wall:

SL. No.	Village	Boundary wall (in
		m)
1.	Asola	5,728
2.	Sahoorpur	Nil
3.	Pulpehladpur	6,874
4.	Deramandi	14,150
5.	Jonapur	2,072
6.	Tughlakabad	1,380
7.	Ayanagar	2,948
8.	Maidangarhi	1147
9.	Chhattarpur	1,118
10.	Nebsarai	520
11.	Saidulajaib	Nil
12.	Satbari	Nil
13.	Rangpuri	4178
14.	Rajokari	13000
15.	Ghitorni	450
	Total	53,565

(More than 17.99 Km of wall has been constructed after last meeting of Oversight Committee held on 30.09.2021.)

• Oversight Committee was informed that walls are being constructed to secure the area made free of encroachment.

#### 6. Status of Management Plan:

- Oversight committee was informed that Preliminary Working Plan report has been submitted by the FRI and same is being analyzed by the Department. DGF & SS directed that the process of preparation of Working Plan should be expedited by constant follow up and all effort should be made to finalize the same by end of 2022.
- DGF & SS appreciated the timely initiation for revision of Management Plan of Asola Bhati Wildlife Sanctuary.

[Action: Forest]

[Action: Forest]

DGF & SS appreciated the efforts done by all the Departments in difficult circumstances to achieve the progress till date. He also informed that a monthly report has to be submitted on working of Oversight Committee to the Hon'ble NGT and so, a continuous effort has to be done in coming days to comply with the direction of the Hon'ble NGT.

\*\*\* The meeting ended with vote of thanks to the chair. \*\*\*

This issues with the approval of the Competent Authority.

\_\_\_\_SD\_\_\_\_

(Ishwar Singh) PCCF & HOD, GNCTD

#### To:

- 1. Director General Forest & Special Secretary, MoEF&CC, Jal Wing, 4<sup>th</sup> Floor, MoEF&CC, Indira Paryavaran Bhawana, Jorbagh Road, New Delhi-110003.
- 2. Addl. Director General of Forests (FC), MoEF&CC, GOI, Jal Wing, 5th Floor, MoEF&CC, Indira Paryavaran Bhawana, Jorbagh Road, New Delhi-110003.
- 3. Commissioner of Police, Office of the Commissioner of Police, Delhi, Police Headquarters, Jai Singh Road, New Delhi 110001.
- 4. The Vice Chairman (DDA), B block, 1<sup>st</sup> Floor, Vikas Sadan, New Delhi-110073.
- 5. Divisional Commissioner, Govt. of NCT of Delhi, Office of Divisional Commissioner, Revenue Department (HQ), GNCTD, 5, Sham Nath Marg, Delhi-110054.
- 6. Principal Secretary/ Secretary (E&F), Govt. of NCT of Delhi, C-Wing, Delhi Secretariat.
- 7. Principal Secretary/ Secretary (Urban Development), Govt. of NCT of Delhi, C-Wing, Delhi Secretariat.
- 8. Spl. Commissioner of Police, Armed Police, Office of the Commissioner of Police, Delhi, Jai Singh Road, New Delhi-110001.
- 9. Director General, Forest Survey of India, Kaulagarh Road, P.O, IPE Dehradun-248195.
- 10.CCF and CWLW, Department of Forests and Wildlife, Govt. of NCT of Delhi.
- 11. Conservator of Forests, Department of Forests and Wildlife, Govt. of NCT of Delhi.
- 12.Deputy Commissioner (South), South Delhi, M.B. Road, Saket, New Delhi-110068.
- 13. Deputy Commissioner (South-West), Old Terminal Tax Building Kapashera, New Delhi-37.
- 14.Deputy Commissioner (New Delhi), New-Delhi, District Magistrate Office New Delhi, 12/1, Jam Nagar House, Sahajahan Road, New Delhi 110011.
- 15.Deputy Commissioner (South-East), Old Gargi College Building,lajpat Nagar-IV New Delhi -110024.
- 16.DCF (S), Department of Forests and Wildlife, Govt. of NCT of Delhi.
- 17.DCF (W), Department of Forests and Wildlife, Govt. of NCT of Delhi.
- 18.DCF (N), Department of Forests and Wildlife, Govt. of NCT of Delhi.
- 19.Director (Admin/ Head of Office/ Law/ Rehabiliation/ Land/ Board/ BVK/ CS/ SUR/ Allotment), Punarwas Bhawan, I.P. Estate, New Delhi-110002.

- 1. PS to Chief Secretary, Delhi Secretariat, IP Estate, IP Estate, New Delhi.
- 2. PS to Addl. Chief Secretary, Delhi Secretariat, IP Estate, IP Estate, New Delhi.

\_\_\_\_SD\_\_\_\_

(Ishwar Singh) PCCF & HOD, GNCTD

#### DEPARTMENT OF FORESTS & WILDLIFE GOVERNMENT OF NCT OF DELHI A-BLOCK, 2<sup>ND</sup> FLOOR, VIKAS BHAWAN I.P.ESTATE, NEW DELHI-110002

F.1 (2497)/Legal/HQ/20-21/[c/62]-U0

Date: //\_1/4.2022

# MINUTES OF THE FIFTH MEETING OF OVERSIGHT COMMITTEE HELD ON 03.10.2022 AT 5:30PM REGARDING THE HON'BLE NGT ORDER DATED 15.01.2021 IN O.A. NO. 58/2013 IN THE MATTER OF SONYA GHOSH VS GNCTD

In pursuance of the Hon'ble NGT Order dated 15.01.2021 in O.A. No. 58/2013 in the matter of Sonya Ghosh Vs. GNCTD, the fifth meeting of Over Sight Committee was called on 03.10.2022 at 5:30 PM under the Chairmanship of Director General Forest & Special Secretary (DGF&SS), MoEF&CC, Govt. of India. List of participants are attached.

Meeting started with welcome of all participants. At the onset, DGF&SS expressed better representation by Police Department of NCT of Delhi in the future as the matter pertains to ensuring compliance of directions of Hon'ble NGT. Thereafter, detailed presentation (enclosed herewith) was done by Department of Forest and Wildlife to brief the committee.

At the outset, the DGF&SS observed that the members of the Oversight Committee are sending their representatives for the meetings who are usually not able to take decisions and add value to the deliberations of the meeting. Therefore, it was directed by the Chairman of the Committee that the designated members of the Committee will only appear for the meetings or their representative who is able to take decisions in the matters contained in various agenda of the meeting in future.

[Action: All members of the Committee]

#### Issues discussed and decisions taken in the meeting are as follows:

#### Agenda 1: Status of Encroachment removal from Forest land

• The committee was informed that more than 6.28 Ha of Forest land has been made free of encroachment since last meeting (6 months) of Oversight Committee held on 18.02.2022.

SL. No.	Village	Encroachment removed during 01.04.2021-18.02.2022 (ha)	Encroachment removed in 18.02.2022- 30.09.2022(ha)	Division
1	Aaya Nagar	0	0.8	South
2	Chhattarpur	0	0.083	South
3	Nebsarai	2.463	1.807	South



4	Sahoorpur	0	0	South
5	Devli	0	0	South
6	Asola	7.01	0.16	South
7	Bhatti	0.84	0.54	South
8/	Maidangarhì	0	0.32	South
9	Saidulajab	0	0	South
10	Satbari	0	0	South
11	Jaunapur	0.41	0.8	South
12	Deramandi	6.15	1.07	South
13	Tughlakabad	0.36	0	South
14	Pulpehladpur	0.2	0	South
15	Rangpuri	0	0.6	West
16	Rajokri	0	0.1	West
17	Mahipalpur	0	0	West
	Total	17.433	6.28	

DGF&SS remarked on the slow pace of encroachment removal. DCF(South) and DCF(West)
were directed to hold a meeting with DC with jurisdiction over areas encroached and submit
an actionable Action plan for removal of encroachment with timelines before next meeting.
Meetings for review of action to be taken should be done regularly and minutes of all such
meetings should be sent to the MoEF&CC for regular monitoring of progress in the
compliance of directions of Hon'ble NGT

[Action: DCF(S&W), DC (South, South-East, New Delhi)]

#### Agenda 2: Status of Cases in FSO court and First Appellate cases.

 Committee was informed about the latest status of cases in FSO court and Appellate authority:

Division	Total no. of cases in FSO court	No. of Cases disposed	No. of cases pending in FSO court
South Forest Division	62	34	28 (Hearing has been completed in 8 cases judgment and orders have kept in reserved them)

Page 2 of 14

West	8	3	5 (Hearing has been completed for 3 cases and
Forest			orders have been kept reserved in them).
Division			

Division	Total no. of appeals against FSO orders filed before First Appellate authority till 30/09/2022
South Forest Division	32 (Affecting approx 100 ha of Forest land)

 DGF&SS directed DCF(South) to ensure that all orders are finalized within a month for the process of settlement of rights under IFA, 1927 and to initiate the process of final notification as per Section 20 of IFA, 1927.

Action: DM(South), ADM (South)

• DGF&SS directed the PCCF to follow up with Divisional Commissioner (Revenue) to initiate early completion of proceedings under section 18 of IFA, 1927.

[Action: PCCF, Divisional Commissioner (Revenue)]

Agenda 3: Status of the tatima proceedings till 30.09.2022:

SL. No.	Village	No. of Khasras for which Tatimma is to be Done	Tatimma Process completed	Tatimma Process Initiated
1	Asola	14	5*	10
2	Ayanagar	35	0	20
3	Bhatti	41	2*	24
4	Chattarpur	4	0	0
5	Devli	12	0	0
6	Dera Mandi	24	0	8
7	Maidangarhi	13	0	0 .
8	Nebsarai	3	0	0
9	Jonapur	25	0	6
10	Saidulajaib	3	0	0

 $\bigvee$ 

SL. No.	Village	No. of Khasras for which Tatimma is to be Done	Tatimma Process completed	Tatimma Process Initiated
11	Sahoorpur	2	0	2
12	Satbari	3	0	0
13	Tughlakabad	24	0	24
14	Pul Pehladpur	1	0	1
15	Ghitorni	1	1	1
16	Rajokri	5	0	0
17	Rangpuri	25	0	0
Total		235	8	96

<sup>\*</sup>Ground demarcation is still pending

DGF&SS remarked that the rate of completion of Tatimma proceedings was very slow. It was
directed that DCF(South) and DCF(West) shall have regular meetings with DCs concerned on
this issue and sent minutes of the meeting to the MoEF&CC for regular monitoring of
progress in the compliance of directions of Hon'ble NGT. It was also decided that the
payment of all ground demarcation shall be borne by the Department of Forest & Wildlife,
GNCTD.

[Action: DCF(S&W), DC(South, South-East, New Delhi)]

Agenda 4: Construction of Boundary Wall:

SL. No.	Village	Boundary wall (in m) taken up after last meeting till 30/09/2022
1	Asola	2705
2	Bhatti	2397
3	Sahoorpur	342
4	Pulpehladpur	2252
5	Deramandi	7079
6	Jonapur	1485
7	Tughlakabad	800
8	Ayanagar	3923

Page 4 of 14



9	Maidangarhi	1147
10	Chhattarpur	784
11	Nebsarai	1812
12	Saidulajaib	. 0
13	Satbari	0
14	Rangpuri	4178
15	Rajokari	13000
16	Ghitorni	425
Total		42329

- Committee was informed that approximately 6.7 Km of wall has been constructed &3.4 km boundary wall has been repaired since last meeting of Oversight Committee held on 18.02.2022.
- DGF&SS directed to call representative of IFCD in to be present in future meetings of committee to brief about the problems faced in early completion of the work of construction of walls, if any.

[Action: IFCD, DCF(S&W)]

#### Agenda 5: Issues pending with DUSIB regarding rehabilitation of colonies:

- Committee was informed about the latest progress in matter related to Jhuggi jhopari basti:
  - DUSIB is in possession of an exhaustive list of 675 + 82 JJ colonies which is also
    present in the website of DUSIB. A total of 103 JJ clusters out of 757 JJ clusters as
    per DUSIB's list are seen as encroachment on forest land/ Morphological Ridge
  - A review meeting was held on 14.06.2022 under the Chairmanship of Secretary to Hon'ble Environment Minister to discuss the issue regarding removal of encroachment and rehabilitation of eligible inhabitants on forest land in Rangpuri area and it was decided that Department shall take view of Law department on the same.
  - Committee was informed about the issues on which views of Law Department has been sought:
    - Point 2(i) of policy for rehabilitation and relocation of Jhuggi and Jhopri Basti dated
       11.12.2017 says:
      - "....(i) who is eligible for rehabilitation or relocation Jhuggi Jhopri Bastis which have come up before 01.01.2006 shall not be removed (as per National Capital Territory of Delhi Laws (Special Provisions) second, Act 2011) without providing them alternative housing. "

In contradiction of the above provision number 2(v) of the above stated policy clarifies:

".....Any Land Owning Agency will not demolish any Jhuggi Jhopri Basti which is eligible as per para 2(i) above unless:

1. there is any court .... "

- DUSIB submitted that DUSIB is not in any position to rehabilitate inhabitant of any
  identified area after eviction as the Affordable Rental Scheme for this purpose is
  under consideration between Central and State Government.
- Vide the judgment dated 15.02.2021 (placed at page no. 8-18/c) of the Hon'ble National Green Tribunal, Pr. Bench, New Delhi vide which the following has been directed:
- "....16. In view of above, we direct that the Delhi Government through the Chief Secretary, Delhi to ensure that requisite Notification under Section 20 of the Indian Forest Act, 1927 is issued within three months in respect of the area about which there is no controversy. Further actions to be taken by the Delhi Government may include suitable protection by fencing/wall and vigilance. Identification of the remaining area and action plan for removing the encroachments be ensured within next three months. Execution of the action plan will be primarily under the Chief Secretary Delhi, who is also the Chairman of the Ridge Management Board....."
- Clarification has been sought from the Law Department on the following points:
  - 1. Does JJ cluster Rehabilitation Policy, 2017 override the directions of the Hon'ble Courts for removal of encroachment.?
  - 2. Does Forest Department need to wait for formation of new policy for rehabilitation if present rehabilitation policy has been kept in abeyance for removing encroachment over forest land which are designated as jhugi jhopri bastis by DUSIB?
  - 3. Should Forest Department start demolition of jhugi jhopri basti irrespective of its qualification for relocation as per Rehabilitation and Relocation Policy, 2017?
- Committee was informed that the views of Forest Department on proposed colonies to be notified for rehabilitation shall be given by 07/10/2022.

[Action: PCCF]

Agenda 6: Status of notification under Section-20 of IFA-1927(Phase 1& Phase II). 6(1). Statusofnotificationundersection20(Phase-I, Southern Ridge):

SL. No.	Village	Total Area (in Ha)	Area sent for phase 1 Notification(in Ha)	Status Comments Revenue Department	of from	Status of Notification
1.	Tughlakabad	544.84	332.97	Received		File sent to DCF(S) to seek comments of Hon'ble MLAs of concerned area and

					submit with
					comments on
					received comments
					as per the directions
					of Hon'ble
				•	Minister(E&F)
2.	Rajpur khurd	5.61	5.61	Received	File sent to DCF(S)
					to seek comments of
					Hon'ble MLAs of
					concerned area and
					submit with
					comments on
					received comments
					as per the directions
					of Hon'ble
					Minister(E&F)
3.	Chattarpur	50.24	14.18	Received	Notification has been
					issued
4.	Dera Mandi	1090.36	707.12	Received	File sent to DCF(S) to
5.	Saidulajaib	34.89	6.55	Received	seek comments of
б.	Satbari	143.15	71.68	Comments sought	Hon'ble MLAs of
				from DDA in few	
				khasras.	submit with comments
7.	Jaunapur	327.53	215.57	Comments	on received comments
				Awaited	as per the directions of Hon'ble
8.	Maidangarhi	423.04	280.62	Comments	
				received	Minister(E&F)
9.	Nebsarai	49.36	9.19	Comments	
				received	
10.	Ayanagar	343.18	261.86	Comments	
				Awaited	
11.	Asola	775.48	595.63	Comments	
				received	
12.	Bhatti	1119.67	793.68	View sought from	
	***************************************			DDA	
13.	Devli	480.07	393.49	Received	
14.	Sahoorpur	276.66	246.35	Received	
15.	Mahipalpur	7.71	Nil	N/A	N/A
16.	Rajokari	277.67	222.48	Received	File sent to DCF(W)

Page **7** of **14** 

17.	Ghitorni	61.30	3.413	Received	to seek comments of Hon'ble MLAs of concerned area and submit with comments on received comments as per the directions of Hon'ble Minister (E&F)
18.	Rangpuri	150.08	89.30	Received	Notification has been issued
19.	Pul Pehladpur	56.96	Nil	N/A	N/A

- DGF&SS expressed displeasure over exclusion of areas for want of views from DDA. It was
  directed that all areas wherein no cases are pending with FSO court and Appellate authority
  should be immediately taken up for Final notification under section 20 of IFA, 1927.
- DGF&SS remarked on the unnecessary delay being done in final notification as per direction of Hon'ble NGTby seeking views of Hon'ble MLAs as it is not prescribed in the IFA, 1927.
- DGF&SS directed PCCF to immediately rectify above discrepancies and speed up the process of final notification under section 20 of IFA, 1927.

[Action: PCCF]

#### 6(2). Status of notification under section 20(Phase-II, Southern Ridge):

SL. No.	Village	Total Area (in Ha)	Area for phase 2 Notification(in Ha)	Status of Notification
1.	Tughlakabad	544.84	202.42	File sent to DCF(S) to seek comments of Hon'ble MLAs of concerned area and submit with comments on received comments as per the directions of Hon'ble Minister(E&F)
2.	Rajpur khurd	5.61	NIL	Not required
3.	Chattarpur	50.24	32.53	File sent to DCF(S) to seek comments of Hon'ble MLAs of concerned area and submit with comments on received comments as per the directions of Hon'ble

				Minister(E&F)
4.	Dera Mandi	1090.36	190.87	Draft notification has been circulated & comments are awaited from Revenue Dept.
5.	Jaunapur	327.53	110.75	File sent t o DCF(S) to seek
6.	Ayanagar	343.18	68.05	comments of Hon'ble MLAs of concerned area and submit with comments on received comments
7.	Satbari	143.15	32.80	File sent to DCF(S) to seek
8.	Saidulajaib	34.89	19.72	comments of Hon'ble MLAs of
9.	Maidangarhi	423.04	67.49	concerned area and submit with
10.	Nebsarai	49.36	18.84	comments on received comments
11.	Asola	775.48	113.91	as per the directions of Hon'ble
12.	Bhatti	1119.67	26.50	Minister(E&F)
13.	Rangpuri	150.08	24.55	
14.	Sahoorpur	276.66	26.90	
15.	Devli	480.07	65.80	
16.	Rajokari	277.67	39.46	
17.	Ghitorni	61.30	0.86	Draft notification has been
18.	Mahipalpur	7.71	Nil	circulated & comments are awaited from Revenue Dept.
19.	Pul Pehladpur	56.96	56.91	File sent to DCF(S) to seek comments of Hon'ble MLAs of concerned area and submit with comments on received comments as per the directions of Hon'ble Minister(E&F).

- DGF&SS expressed displeasure over exclusion of areas for want of views from DDA. It was
  directed that all areas wherein no cases are pending with FSO court and Appellate authority
  should be immediately taken up for Final notification under section 20 of IFA, 1927.
- DGF&SS remarked on the unnecessary delay being done in final notification as per direction of Hon'ble NGT by seeking views of Hon'ble MLAs as it is not prescribed in the IFA, 1927.
- DGF&SS directed PCCF to immediately rectify above discrepancies and speed up the process of final notification under section 20 of IFA, 1927.

[Action: PCCF]

### 6(3). Status of notification under Section20 of Other Ridges:

• Committee was informed about the progress in final notification of Reserve Forest other than southern ridge:

Name of Ridge	Total Area	Area proposed for notification	Status of Notification
Northern Ridge	170. 74 Ha	170. 74 Ha	File sent to DCF(S) and DCF(C) to seek comments of Hon'ble MLAs of concerned area and submit with comments on received comments as per
South Central Ridge	625 Ha	625 Ha	the directions of Hon'ble Minister(E&F)
Central Ridge	1300 Ha	1300 Ha	A meeting was scheduled vide Letter dated 23.6.2022 on 08.07.2022 for identifying the Khasras of Central Ridge for Final Notification under Section 20 of the IFA 1927. The documents in respect of boundaries of defence land of Delhi Cantonment are provided vide letter dated 11.07.2022. DCF(W) shall be submitting the draft notification for vetting of law department within a week.
Nanak Pura Ridge	7 Ha	8.36 Ha	As per the information received from the DDA on 27.05.2022, the land measuring area of 24 Acre falling under the Nanakpura Ridge is the owned by the L&DO/GoI and Maintenance for care lies with DDA. The notification is under process. DCF(W) shall be submitting the draft notification for vetting of law department within a week.

DGF&SS expressed displeasure delay over issue which is not in jurisdiction of Forest
Department in above areas. As informed by the Forest Department that there are no cases
pending with FSO court and Appellate authority for above areas, they should be immediately
taken up for Final notification under section 20 of IFA, 1927.



- DGF&SS remarked on the over unnecessary delay being done in final notification as per direction of Hon'ble NGT by seeking views of Hon'ble MLAs as it is not prescribed in the IFA, 1927.
- DGF&SS directed PCCF to immediately rectify above discrepancies and speed up the process
  of final notification under section 20 of IFA, 1927.

[Action: PCCF]

### Agenda 7: Status of Complaint filed by Ms. Laxmi before the NGT, Delhi on 15.07.2022

- Committee was briefed that the above complain pertains toencroachment of khasra nos. 848, 954,963,969, 725, 726, 729, 730, 731 & 963 in Village Bhatti by Hanslok Ashram.
- Committee was informed about the last hearing held on 25/07/2022in this case and latest situation of above khasras as per field verification:

Khasra nos.	Status of land
848, 954,963,969, 725, 726, 729, 730, 731 & 963	Notified as Reserve Forest u/s 4 of Indian Forest Act, 1927 and is encroachment free.
730,963 and 969 are min khasras	Tatimma proceeding required to be completed by Revenue Department. Tatimma proceedings have been initiated by SDM (Saket) and requested to fix a schedule for joint demarcation exercise so as to complete tatimma proceedings.
848	Demolition drive was conducted on 20.07.2022 by department and encroachments were removed. Presently, this land is under possession of Forest Department.
725, 726, 729 and 731	Under stay as per the order passed by Hon'ble High Court of Delhi in the matter of Arun Kumar Jain Vs DCF (South).

• DGF&CC directed DCF(S) to follow up with DC(S) to complete demarcation of area as per Tatimma proceedings is to be done within 15 days for areas. DCF(S) should also move an application for early hearing and vacation of stay order.

[Action: DCF(S) and DCF(S)]



Agenda 8: Status of cases where stay has been given.

Division	No. of Cases where stay has been given
South Forest Division	77 Cases
West Forest Division	13 Cases

• Committee was apprised that approximately 300 ha of land is affected by these orders. DGF&CC directed that DCF(S) and DCF(W) should re-examine order and give a gist of nature and reason for stay orders and date of last effective hearing within 15 days.

[Action: DCF(S&W)]

#### Other Agenda: Status of Working Plan:

• Committee was apprised about the progress in preparation of Working plan:

Date	Status
30.06.2021	FRI, Dehradun was intimated about acceptance of their proposal for preparation of Working Plan
09.08.2021	First instalment of 20% payment (15.6 Lakh) was released
04.04.2022	Team of FRI arrives in Delhi for first field survey
29.06.2022	FRI informs about completion of field survey and requested for supply of additional information. Information has been already provided to FRI as per their request.
29.09.2022	Second Instalment of 39.00 lakh has been approved
Present status	FRI will submit draft Working plan for stakeholder consultations.

PCCF was directed to ensure the release of second installment within 10 days. Director (FRI)
was direct to ensure submission of draft Working plan by end of March. Director (FRI) to be
invited for all meeting of Oversight Committee in future for informing the progress made in
this respect.

[Action: PCCF, Director (FRI)]

• The DGF&SS directed the PCCF, Delhi to designate a senior officer in the Department to closely follow up the issues of the court cases, directions, grievances, eviction of



encroachments, tatima proceedings and to coordinate with the MoEFCC so that the outstanding issues are brought to logical ends in a time bound manner.

[Action: PCCF]

Meeting ended with the vote of thanks to the chair. This issues with the approval of competent authority.

### This issues with the approval of the Competent Authority.

(Amit Anand)
DCF(P&M)

#### To,

- 1. PS to Director General Forest, MoEF&CC, Jal Wing, 4<sup>th</sup> Floor, MoEF&CC, Indira Paryavaran Bhawana, Jorbagh Road, New Delhi-110003.
- 2. PS to Addl. Director General of Forests (FC), MoEF&CC, GOI, Jal Wing, 5th Floor, MoEF&CC, Indira Paryavaran Bhawana, Jorbagh Road, New Delhi-110003.
- 3. PS to Commissioner of Police, Office of the Commissioner of Police, Delhi, Police Headquarters, Jai Singh Road, New Delhi 110001.
- 4. PS to Vice Chairman DDA, B Block, 1St Floor, Vikas Sadan, New Delhi-110073.
- 5. PS to Principal Secretary/ Secretary (Revenue), Govt. of NCT of Delhi, Office of Divisional Commissioner, Revenue Department (HQ), GNCTD, 5, Sham Nath Marg, Delhi-110054
- 6. PS to Principal Secretary/ Secretary (E&F), Govt. of NCT of Delhi, C-Wing, Delhi Secretariat.
- 7. PS to Director General (Forest), Forest Survey of India, Kaulagarh Road, P.O, IPE Dehradun-248195.
- 8. PS to Director, FRI, Kaulagarh Road, Uttrakhand Dehradun.
- 9. PS to The Principal Chief Conservator of Forests, Department of Forests and Wildlife, Govt. of NCT of Delhi.
- 10. CCF (CWLW), Department of Forests and Wildlife, Govt. of NCT of Delhi.
- 11. CCF (A), Department of Forests and Wildlife, Govt. of NCT of Delhi.
- 12. CF, Department of Forests and Wildlife, Govt. of NCT of Delhi.
- 13. Director (Admin/ Head of Office/ Law/ Rehabiliation/ Land/ Board/BVK/ CS/ SUR/ Allotment), Delhi Urban Shelter Improvement Board, Punarwas Bhawan, I.P. Estate, New Delhi-110002
- 14. DCF (S), Department of Forests and Wildlife, Govt. of NCT of Delhi.
- 15. Deputy Commissioner (South), South Delhi, M.B. Road, Saket, New Delhi-110068.
- 16. Deputy Commissioner (New Delhi), New-Delhi, District Magistrate Office New Delhi, 12/1, Jam Nagar House, Sahajahan Road, New Delhi 110011.



- 17. Deputy Commissioner (South-East), Old Gargi College Building, Lajpat Nagar-IV New Delhi -110024.
- 18. DCF (W), Department of Forests and Wildlife, Govt. of NCT of Delhi.
- 19. DCF (N), Department of Forests and Wildlife, Govt. of NCT of Delhi

### Copy for information to:

1. PS to Chief Secretary, Delhi Secretariat, IP Estate, IP Estate, New Delhi.

mit Anand)

(Amit Anand) DCF(P&M)

### DEPARTMENT OF FORESTS & WILDLIFE GOVERNMENT OF NCT OF DELHI A-BLOCK, 2<sup>ND</sup> FLOOR, VIKAS BHAWAN I.P.ESTATE, NEW DELHI-110002

Dated: 25.07.2023

# MINUTES OF THE SIXTH MEETING OF OVERSIGHT COMMITTEE HELD ON 17.05.2023 AT 4:00PM REGARDING THE HON'BLE NGT ORDER DATED 15.01.2021 IN O.A. NO. 58/2013 IN THE MATTER OF SONYA GHOSH VS GNCTD

In pursuance of the Hon'ble NGT Order dated 15.01.2021 in O.A. No. 58/2013 in the matter of Sonya Ghosh Vs. GNCTD, the sixth meeting of Over Sight Committee was convened on 17.05.2023 at 4:00 PM under the Chairmanship of Director General Forest & Special Secretary (DGF&SS), MoEF&CC, Govt. of India. List of participants are attached.

Meeting started with welcome of all participants. At the onset, DGF&SS expressed ask all the officers present to go through the directions of Hon'ble NGT again and take serious efforts to achieve the mandate of the Oversight Committee. Thereafter, detailed presentation (enclosed herewith) was done by Department of Forest and Wildlife to brief the committee.

### Issues discussed and decisions taken in the meeting are as follows:

### Agenda 1: Status of Encroachment removal from Forest land

• The committee was informed that more than 4.379 Ha of Forest land has been made free of encroachment since last meeting (7 months) of Oversight Committee held on 03.10.2022.

SL. No.		Total encro achment ide ntified as o n 05.04.201 9 (ha)	ment left	oachment removed fr om 2019 ti ll date	ment remo ved from 0	
1	Aaya N agar		12.9	1.49	0.20	South
2	Chhatta rpur		20.917	0.283	0.20	South
3	Nebsar ai		14.44	7.68	2.563	South
4	Sahoor pur	19.92	15.41	4.51	0	South
5	Devli	37.87	37.866	0.004	0	South
6	Asola	56.47	44.1	12.37	0	South

Tota	al	394.56	312.428	82.132	4.379	
17	Mahipal pur	1.43	1.43	0	0	West
16	Rajokri		14.04	3.87	0.15	West
15	Rangpu ri		14.51	6.07	0.015	West
14	Pulpehl adpur	20.59	20.17	0.42	0	South
13	Tughlak abad	33.72	31.62	2.1	0	South
12	Derama ndi	33.41	12.66	20.75	0.20	South
11	Jaunapu r	24.03	11.66	12.37	1.051	South
10	Satbari	15.21	10.19	5.02	0	South
9	Saidulaj ab	9.13	8.72	0.41	0	South
8	Maidan garhi	6.62	3.77	2.85	0	South
7	Bhatti	39.96	38.19	1.77	0	South

• DGF&SS noted the slow pace of encroachment removal and lack of efforts from DCF(South) and DCF(West) to hold regular meetings with DC of their jurisdiction over areas encroached and non-submission of an actionable Action plan for removal of encroachment with timelines as directed in last meeting. DCF(South) and DCF(West) were given last opportunity to submit an actionable Action plan for removal of encroachment with timelines. Meetings for preparation of action plan to be convened should be done regularly and minutes of all such meetings should be sent to the MoEF&CC for regular monitoring of progress in the compliance of directions of Hon'ble NGT

[Action: DCF(S&W), DC (South, South-East, New Delhi)]

### Agenda 2: Status of Cases in FSO court and First Appellate cases.

• Committee was informed about the latest status of cases in FSO court and Appellate authority:

Division	Total of cas		Case		Statu 03.10	ıs 0.2022		No. pendi	of ing	ca	ses
	70(8 cases been	have		been	,	Hearing comp 8	leted	under	(Heari proc cases).	ess	is for

admitted)		judgment and orders have kept in reserved them)	
cases have	have been disposed)		

Division	113 111 /11/	Total no. of appeals against FSO orders filed before First Appellate authority till date
South Forest Division		35 (Affecting approx 113.36 ha of Forest land)
West Forest Division	-	7 (Affecting approx 5.88 ha of Forest Land)

• DGF&SS noted increase in cases admitted by FSO since last meeting and expressed displeasure on the same since limitation period is already over. He directed that a DO letter expressing the same to be sent to Chief Secretary of GNCTD.

**Action: MoEF&CC** 

• DGF&SS directed the PCCF to follow up with Divisional Commissioner (Revenue) to initiate early completion of proceedings under section 18 of IFA, 1927.

[Action: PCCF, Divisional Commissioner(Revenue)]

Agenda 3: Status of the tatima proceedings:

SL. No.	Village	No. of Khasras for which Tatimma is to be Done	Tatimma Process completed	Tatimma Process Initiated

I	l I			I
1	Asola	14	5*	10
2	Ayanagar	35	0	20
3	Bhatti	41	2*	24
4	Chattarpur	4	0	0
5	Devli	12	0	0
6	Dera Mandi	24	0	8
7	Maidangarhi	13	0	0
8	Nebsarai	3	0	0
9	Jonapur	25	0	6
10	Saidulajaib	3	0	0
11	Sahoorpur	2	0	2
12	Satbari	3	0	0
13	Tughlakabad	24	0	24
14	Pul Pehladpur	1	0	1
15	Ghitorni	1	1	1
16	Rajokri	5	0	0
17	Rangpuri	25	0	0
	<del>                                     </del>		1	+ _ /

Total	235	8	96

\*Ground demarcation is still pending and department still doesn't have any document related to them.

• DGF&SS note the very slow rate of completion of Tattima proceedings despite commitment of Revenue Department. It was also noted that DCF(South) and DCF(West) shall have not sent any minutes of the meeting held with DCs in this regard to the MoEF&CC for regular monitoring of progress in the compliance of directions of Hon'ble NGT. **DCF(S&W) & DC(South, South-East, New Delhi)** have been given last opportunity till August, 2023 to complete all Tattima proceedings followed by final notification.

[Action: DCF(S&W), DC(South, South-East, New Delhi)]

**Agenda 4: Construction of Boundary Wall:** 

SL.	Village	Boundary wall (in m) taken up after last
No.		meeting till date
4		
1	Asola	-
2	Bhatti	496
3	Sahoorpur	-
4	Pulpehladpur	<b>'-</b>
5	Deramandi	-
6	Jonapur	200
7	Tughlakabad	-
8	Ayanagar	2435
9	Maidangarhi	661 (wall cum fencing)
10	Chhattarpur	-
11	Nebsarai	645 (wall cum fencing)
12	Saidulajaib	-
13	Satbari	-
14	Rangpuri	4178
<b>15</b>	Rajokari	13000
16	Ghitorni	425
Total	•	22040
		<u> </u>

- Committee was informed that approximately **22.04 Km** of wall has been constructed since last meeting of Oversight Committee held on 18.02.2022.
- DGF&SS directed that the data should be segregated in two parts:
  - Wall built to safeguard the existing forest area.
  - Wall built after removal of encroachment from the area to protect from further encroachment.

[Action: IFCD, DCF(S&W)]

### Agenda 5: Issues pending with DUSIB regarding rehabilitation of colonies:

- Committee was informed about the latest progress in matter related to Jhuggi jhopari basti:
- Committee was informed that the views of Forest Department on proposed colonies to be notified for rehabilitation was submitted to Law Department & the Law Department has opined that the Direction of Hon'ble court cannot be overridden by any other policy.
- Committee was also informed that as per judgement of Hon'ble Supreme Court dated 03/01/23, there is no cutoff date which can come in the way of relocating JJ basti which are encroaching the ridge. Further, as per Jhuggi jhopadi rehabilitation policy, 2015, jhuggies can be removed if there is direction of Hon'ble court to do so.
- DGF&SS directed DCF(S&W) & DC(South, South-East, New Delhi) to read orders of Hon'ble Courts and take action to put best foot forward to follow the directions. While action plan is prepared, demolition of encroachment should be done continuously.

[Action: DCF(S&W) & DC(South, South-East, New Delhi)]

Agenda 6: Status of notification under Section-20 of IFA-1927(Phase 1& Phase II).

6(1). Status of notification under section 20(Phase-I, Southern Ridge):

SL. No.	Village	Area (in Ha)	Area sent for phase 1 Notification(in Ha)	Comments	Status of Notification
1.	Tughlakabad	544.84	332.97	Received	File sent to
	Rajpur khurd	5.61	5.61		DCF(S) to seek comments of Hon'ble MLAs of concerned area and

submit with comments on received comments as per the directions of Hon'ble Minister(E&F). Letters and reminders have been sent to Hon'ble MLA for their
received comments as per the directions of Hon'ble Minister(E&F). Letters and reminders have been sent to Hon'ble MLA for their
comments as per the directions of Hon'ble Minister(E&F). Letters and reminders have been sent to Hon'ble MLA for their
per the directions of Hon'ble Minister(E&F). Letters and reminders have been sent to Hon'ble MLA for their
directions of Hon'ble Minister(E&F). Letters and reminders have been sent to Hon'ble
Hon'ble Minister(E&F). Letters and reminders have been sent to Hon'ble
Minister(E&F). Letters and reminders have been sent to Hon'ble MLA for their
Letters and reminders have been sent to Hon'ble MLA for their
reminders nave been sent to Hon'ble MLA for their
nave been sent to Hon'ble MLA for their
to Hon'ble MLA for their
valuable
comments. No
response has
peen received
from Hon'ble
MLA till date.
A final
reminder has
peen sent to
Hon'ble MLA
for their
valuable
comments.
Notification
nas been
ssued
File sent to
DCF(S) to seek
comments of
Hon'ble MLAs
of concerned
area and submit with
comments on received
comments as
per the
directions of
Hon'ble
Minister(E&F).
Letters and
reminders
nave been sent
to Hon'ble
MLA for their
valuable

14.	Sahoorpur	276.66	246.35	Received	comments. No response has been received from Hon'ble MLA till date. A final reminder has been sent to Hon'ble MLA for their valuable comments.
15.	Mahipalpur	7.71	Nil	N/A	N/A
	Rajokari	277.67	222.48	Received	Reminder
17.	Ghitorni	61.30	3.413	Received	letter dated 12.05.2023 To Hon'ble MLA for Section 20 was written to seek comennt as per directions of Hon'ble Minister (E&F) but no comments has been received in the office of WFD.
18.	Rangpuri	150.08	89.30	Received	Notification has been issued
19.	Pul Pehladpur	56.96	Nil	N/A	N/A

- DGF&SS expressed displeasure over delay in submission to notification to the GNCTD despite directions in last meeting.
- DCF(S&W) to submit all files for approval of notification of Khasras which are not under process of settlement of right in Forest Settlement Officer and Appellate authority for approval Hon'ble LG within one month.

[Action: PCCF, DCF(S&W)]

### 6(2). Status of notification under section 20(Phase-II, Southern Ridge):

SL.	Village	Total	Area for phase	Status of Notification

No.		Area (in Ha)	2 Notification(in Ha)	
1.	Tughlakabad	544.84	202.42	File sent to DCF(S) to
2.	Chattarpur	50.24	32.53	seek comments of Hon'ble MLAs of concerned area and submit with comments on received comments as per the directions of Hon'ble Minister(E&F). Letters and reminders have been sent to Hon'ble MLA for their valuable comments. No response has been received from Hon'ble MLA till date. A final reminder has been sent to Hon'ble MLA for their valuable comments.
3.	Rajpur khurd	5.61	NIL	Not required
4.	Dera Mandi	1090.36	190.87	Draft notification has been circulated & comments are awaited from the Revenue Dept. Letters and reminders have been sent to Hon'ble MLA for their valuable comments. No response has been received from Hon'ble MLA till date. A final reminder has been sent to Hon'ble MLA for their valuable comments.
5.	Jaunapur	327.53	110.75	File sent t o DCF(S) to
6.	Ayanagar	343.18	68.05	seek comments of
7.	Satbari	143.15	32.80	Hon'ble MLAs of
8.	Saidulajaib	34.89	19.72	concerned area and
9.	Maidangarhi	423.04	67.49	submit with comments
10.	Nebsarai	49.36	18.84	on received comments.
11.	Asola	775.48	113.91	Letters and reminders have been sent to
12.	Bhatti	1119.67	26.50	Hon'ble MLA for their

Q. Q.

13. 14: 15.	<del>Sahoorpur</del> Devli Pul Pehladpur	276.66 480.07 56.96	26.90 65.80	valuable comments. No response has been received from Hon'ble MLA till date. A final reminder has been sent to Hon'ble MLA for their valuable comments.
			56.91	
16.	Rangpuri	150.08	•	Reminder letter dated 12.05.2023 to Hon'ble MLA for Section 20 was
17.	Ghitorni	61.30	0.86	written to seek
18.	Mahipalpur	7.71	Nil	comments as per the
				directions of Hon'ble
19.	Rajokari	277.67	39.46 (Area has been revised to 60.73Ha.)	Minister (E&F) but no comments has been received in the office of WFD.

- DGF&SS expressed displeasure over delay in submission to notification to the GNCTD despite directions in last meeting.
- DCF(S&W) to submit all files for approval of notification of Khasras which are not under process of settlement of right in Forest Settlement Officer and Appellate authority for approval Hon'ble LG within one month.

[Action: PCCF, DCF(S&W)]

[Action: PCCF]

### 6(3). Status of notification under Section20 of Other Ridges:

• Committee was informed about the progress in final notification of Reserve forest other than southern ridge:

Name of Ridge	Area	Area proposed for notification	Status of Notification
Northern Ridge	170. 74 Ha	170. 74 Ha	File sent to DCF(S) and DCF(C) to seek comments of Hon'ble MLAs of concerned area and submit with

South Central Ridge	625 Ha	625 Ha	comments on received comments as per the directions of Hon'ble Minister(E&F). Letters and reminders have been sent to Hon'ble MLA for their valuable comments. No response has been received from Hon'ble MLA till date. A final reminder has been sent to Hon'ble MLA for their valuable comments.
Central Ridge	1300 Ha	1300 Ha	A meeting was scheduled vide Letter dated 23.06.2022 on 08.07.2022 for identifying the Khasras of Central Ridge for Final Notification under Section 20 of the IFA 1927. The documents in respect of boundaries of defence land of Delhi Cantonment are provided vide letter dated 11.07.2022. A Joint survey was scheduled on 17.10.2022 with L&DO Officer, VC (DDA), DEO Delhi cantt, CEO (DJB), Commissioner (Land DDA), DM (New Delhi), DG (CPWD), only DEO Delhi Cantt and DJB were present in joint survey. The documents of Defence Estates Office Delhi Cantt are received in the Office of DCF(West) on 21.10.2022.  Letter dates 03.05.2023 were written to different agencies for providing FSO Orders under which the land was allotted to their organisation.  A joint survey is scheduled on 19.05.2023 and 22.05.2023 for verification of land.
			The issue is being considered by the Department of Forests & Wildlife, GNCTD.
Nanak Pura Ridge	7 Ha	8.36 Ha	As per the information received from the DDA on 27.05.2022, the land measuring area of 24 Acre falling under the Nanakpura Ridge is the owned by the L&DO/GoI and Maintenance for care lies with DDA. The issue is being considered by the Department of Forests & Wildlife, GNCTD.

- DGF&SS expressed displeasure over delay in submission to notification to the GNCTD despite directions in last meeting.
- DCF(S&W) to submit all files for approval of notification of Khasras which are not under process of settlement of right in Forest Settlement Officer and Appellate authority for approval Hon'ble LG within one month.

[Action: PCCF, DCF(S&W)]

Agenda 7: Status of cases where stay has been given.

Division	No. of Cases where stay has been given	
South Forest Division	85 Cases(no. of cases has increased by 8)	
Division	14 Cases(no. of cases has increased by 1) (Out of which 5 cases are disposed off & 9 cases are ongoing)	

• PCCF, GNCTD to meet Hon'ble Chief Justice of Delhi Court to request for early hearings and disposal of issues.

[Action: DCF(S&W)]

### Agenda 8: Issues related to shifting of 63 institutions from Central Ridge as per order of Hon'ble SC dated 03.01.1996.

Committee was informed of following facts:

• Vide order dt. 03.01.1996, the Hon'ble Supreme Court directed L&DO to issue notices for relocation to all the 63 institutions operating in central ridge. The details of these 63 institutions are as under:

Type of Institution	No. of Institutions
Schools	14
Colleges	1
Playground	7
Petrol pumps	12
Govt. Agencies	10
Institutions	5
	Schools  Colleges  Playground  Petrol pumps  Govt. Agencies

7.	Essential	6
8.	Parks	5
9.	Religious	3
	Total=63	

- Vide order dt. 25.01.1996, the Hon'ble Supreme Court directed L&DO officer to issue notice to all 63 institutions to be present before the FSO for settlement of their claims already filed under Section-9 of IFA, 1927 & further directed FSO to file a report regarding the settlement of these claims before next date of hearing.
- In compliance of the above order the then FSO filed its affidavit dt. 11.03.1996, reporting its decision in respect of each & every institution.
- DCF(W) was directed to complete demarcation and submit the file for final notification within one month.

(Action: DCF(W)]

Agenda 9: Complaint filed by Sh. Pavit Singh in non-compliance of NGT order dated 15.01.2021 passed in OA No. 144/2015 of the Hon'ble NGT.

Complaint filed by Sh. Pavit Singh in non-compliance of NGT order dated 15.01.2021 passed in OA No. 144/2015 of the Hon'ble NGT:

- Committee was informed about the notice under Section 30(1) of the national green tribunal act, 2010, which has been served by Sh. Pavit Singh alleging that it has been over 2 Years and 3 Months, however, said order dated 15.01.2021 passed in Original Application No. 144/2015 titled "Jaipal Singh vs Lt. Governor, Delhi & Ors ." by NGT, Principal Bench, New Delhi has not been complied with by the members of the Oversight Committee.
- DGF&SS asked all members to adhere to the timelines given in the meeting failing which, their inaction will be reported to Hon'ble NGT for further action.

(All the members)

### **Agenda 10: Status of Working Plan:**

• Committee was apprised about the progress in preparation of Working plan:

Date	Status
30.06.2021	FRI, Dehradun was intimated about acceptance of their proposal for preparation of Working Plan

Q. Q.f-

09.08.2021	First instalment of 20% payment (15.6 Lakh) was released
04.04.2022	Team of FRI arrives in Delhi for first field survey
29.06.2022	FRI informs about completion of field survey and requested for supply of additional information. Information has been already provided to FRI as per their request.
29.09.2022	Second Instalment of 39.00 lakh has been approved
Present status	Draft Preliminary Working Plan Report (PWPR) has been received from FRI. After that a meeting to discuss the PWPR was held on 28.03.2023 at FRI with CWLW. Accordingly, detailed survey of Tree Outside Forest (TOF) is currently underway by the FRI team.  Findings of TOF Survey and comments of PWPR will be discussed in the meeting proposed in the month of June, 2023.

 PCCF was directed to monitor the progress of the preparation of Working plan closely. Director (FRI) to be invited for all meeting of Oversight Committee in future for informing the progress made in this respect.

[Action: PCCF, Director (FRI)]

Meeting ended with the vote of thanks to the chair. This issues with the approval of competent authority.

Amit Anand Deputy Conservator of Forests (P&M)

#### To,

- 1. PS to Director General Forest, MoEF&CC, Jal Wing, 4<sup>th</sup> Floor, MoEF&CC, Indira Paryavaran Bhawana, Jorbagh Road, New Delhi-110003.
- 2. PS to Addl. Director General of Forests (FC), MoEF&CC, GOI, Jal Wing, 5th Floor, MoEF&CC, Indira Paryavaran Bhawana, Jorbagh Road, New Delhi-110003.
- 3. PS to Commissioner of Police, Office of the Commissioner of Police, Delhi, Police Headquarters, Jai Singh Road, New Delhi

- 110001.
- 4. PS to Vice Chairman DDA, B Block, 1St Floor, Vikas Sadan, New Delhi-110073.
- 5. PS to Principal Secretary/ Secretary (Revenue), Govt. of NCT of Delhi, Office of Divisional Commissioner, Revenue Department (HQ), GNCTD, 5, Sham Nath Marg, Delhi-110054
- 6. PS to Principal Secretary/ Secretary (E&F), Govt. of NCT of Delhi, C-Wing, Delhi Secretariat.
- 7. PS to Director General (Forest), Forest Survey of India, Kaulagarh Road, P.O, IPE Dehradun-248195.
- 8. PS to The Principal Chief Conservator of Forests, Department of Forests and Wildlife, Govt. of NCT of Delhi.
- 9. CCF (CWLW), Department of Forests and Wildlife, Govt. of NCT of Delhi.
- 10. CCF (A), Department of Forests and Wildlife, Govt. of NCT of Delhi.
- 11. CF, Department of Forests and Wildlife, Govt. of NCT of Delhi.
- 12. Director (Admin/ Head of Office/ Law/ Rehabiliation/ Land/ Board/ BVK/ CS/ SUR/ Allotment), Delhi Urban Shelter Improvement Board, Punarwas Bhawan, I.P. Estate, New Delhi-110002
- 13. DCF (S), Department of Forests and Wildlife, Govt. of NCT of Delhi.
- 14. Deputy Commissioner (South), South Delhi, M.B. Road, Saket, New Delhi-110068.
- 15. Deputy Commissioner (New Delhi), New-Delhi, District Magistrate Office New Delhi, 12/1, Jam Nagar House, Sahajahan Road, New Delhi 110011.
- 16. Deputy Commissioner (South-East), Old Gargi College Building, Lajpat Nagar-IV New Delhi -110024.
- 17. DCF (W), Department of Forests and Wildlife, Govt. of NCT of Delhi.
- 18. DCF (N), Department of Forests and Wildlife, Govt. of NCT of Delhi

### **Copy for information to:**

1. PS to Chief Secretary, Delhi Secretariat, IP Estate, IP Estate, New Delhi.

(Amit Anand) DCF(P&M)

## GOVERNMENT OF NCT DELHI DEPARTMENT OF FROEST AND WILDLIFE 2ND FLOOR, A-BLOCK, VIKAS BHAWAN I.P. ESTATE, DELHI-110002

F.No.F1(2497)/Legal/HQ/20-21/Pt2/secglegal/4

Date: 17.11.2023

## MINUTES OF THE SEVENTH MEETING OF OVERSIGHT COMMITTEE HELD ON 14.11.2023 IN COMPLIANCE OF THE HON'BLE NGT ORDER DATED 15.01.2021 IN O.A. NO 58/2013 IN THE MATTER OF SONYA GHOSH VS GNCTD

In pursuance of the Hon'ble NGT Order dated 15.01.2021 in O.A. No. 58/2013 in the matter of Sonya Ghosh Vs. GNCTD, the seventh meeting of the Oversight Committee was convened on 14.11.2023 at 5:00 PM under the chairmanship of Director General of Forests & Special Secretary, MoEF&CC, Govt. of India. List of participants is attached.

At the outset the PCCF & HoD, DoFW, GNCTD welcomed all the participants and a brief presentation on the present status of the various agenda points was given by DCF(South). Sequence of events showing steps taken by GNCTD for notification and protection of the ridge (Annexure A) were placed before the committee, the Chairman, Oversight Committee expressed strong displeasure over the pace of progress.

After threadbare discussion, the following decisions were taken by the committee in respect of various agenda points:

#### Agenda 1: Status of encroachment removal from forest land

 The details of ridge forest land made free from encroachment since the last meeting of Oversight Committee (held on 17.05.23) was placed before the committee as below:

SI Village No	Total encroachmen t identified as on 05.04.2019 (ha)		Total encroachment removed from 2019 till date	Encroachment Left as on 14.11.23
------------------	--	--	---	--



			7110		
1	Aaya Nagar	14.5	108	1.531	12.9
2	Chhattarpur	21.3	0	0.283	20.917
3	Nebsarai	22.29	0.2	7.88	14.44
4	Sahoorpur	20.07	0	4.51	15.41
5	Devli	38.16	0	0.004	37.866
6	Asola	56.91	0	12.37	44.1
7	Bhatti	40.27	0	1.77	38.19
8	Maidangarhi	6.67	0	2.85	3.77
9	Saidulajab	9.2	0	0.41	8.72
10	Satbari	15.3	0	5.02	10.19
11	Jaunapur	24.2	0.33	12.7	11.66
12	Deramandi	33.6	0	20.75	12.66
13	Tughlakabad	33.9	0	2.1	31.62
14	Pulpehladpur	20.7	0	0.42	20.17
15	Rajokri	18.05	0	3.87	14.04
16	Rangpuri	20.7	0	6.07	14.51
17	Mahipalpur	1.4	0	0	1.43
18	Ghitorni	1.39	0.89	1.29	1.39
	Total	398.61	1.46	83.828	314.782

The committee observed that out of a total encroached land area of 398.61
 ha, only 83.828 has been removed till date. The Chairman, Oversight

Committee expressed strong list are on the slow pace of progress encroachment removal in the ridge area.

• The Chairman Oversight Committee directed the DMs and DCFs to intensify removal of encroachments in collaboration with respective DCPs in a time bound manner. The Chairman further directed that the final schedule of encroachment removal be prepared and circulated to all concerned before 28th November 2023. Further, updated status of the encroachment removed as per this schedule I be placed before the committee in the next meeting.

[Action by: DM(South, South-East, South-West, New Delhi), DCF(South, West)]

• It was decided that all concerned DMs shall nominate one officer from their district as Nodal Officer not below the rank of ADM, to coordinate with the respective DCFs in respect of matters pertaining to encroachment removal on ground. All communications in this respect should be marked to the Chairman Oversight Committee for information. Further, the DMs must ensure convening of District Task Force (DTF) meeting every fortnight which should be attended by senior officers from revenue, police and forest departments wherein they must take up encroachment removal in a time bound manner.

### [Action by: DM(South, South-East, South-West, New Delhi)]

• The committee was informed about the direction of Hon'ble Minister (E&F), Govt. of NCT of Delhi regarding not carrying out any encroachment removal without submitting the detailed encroachment removal plan to Hon'ble Chief Minister, Delhi. The Minutes of the meeting containing the direction was provided to the committee. (Annexure - I). However, it was directed by the chairman that there is no such procedure in respect of encroachment removal from forest areas.DMs and DCFs should ensure removal of encroachments strictly as per the provisions of the Indian Forest Act 1927 and he relevant rules on case to case basis .[Action by: DM (South, South East, South West, New Delhi) DCF (South, West)]

Agenda 2: Status of cases pending before FSO and First Appellate Authority (Divisional Commissioner)

 The committee was informed about the status of the cases pending with the FSO as below:

9

Division	Total no. of cases	No. of Cases Disposed	No. of cases
South Forest Division	77	40	37
West Forest Division	14	5	9

- The Chairman, Oversight Committee expressed strong displeasure on the working of Forest Settlement Officers (FSOs) and remarked that their approach so far has been very casual. Chairman further directed the FSOs should dispose of the pending cases in a time bound manner.
- The Chairman, Oversight Committee further directed that FSO should not admit any new cases without conforming with the conditions of time period as mentioned under the proclamation made under Section - 6 of the Indian Forest Act 1927 (IFA) with respect to the Ridge. Section - 6 of IFA reads as:
  - "Proclamation by Forest Settlement-officer.—When a notification has been issued under section 4, the Forest Settlement-officer shall publish in the local vernacular in every town and village in the neighborhood of the land comprised therein, a proclamation—
  - (a) specifying, as nearly as possible, the situation and limits of the proposed forest;
  - (b) explaining the consequences which, as hereinafter provided, will ensue on the reservation of such forest; and
  - (c) fixing a period of not less than three months from the date of such proclamation, and requiring every person claiming any right mentioned in section 4 or section 5 within such period either to present to the Forest Settlement-officer a written notice specifying or to appear before him and state, the nature of such right and the amount and particulars of the compensation (if any) claimed in respect thereof."
- The committee was informed that a letter had been written to the Divisional Commissioner by the PCCF on 03.01.2023 asking for a copy of the said proclamation (Annexure - II). The FSO was directed to provide a copy of the

 The committee directed the DCFs to pursue the cases pending before the FSO and First Appellate Authority diligently. Further, DCFs were also directed to properly brief the FSO about the provisions of the IFA and the limitations on admitting new cases of settlement as per proclamation issued under Section 6 of Indian Forest Act 1927 (IFA).

[Action by: DCF (South, West), FSO]

 The committee was apprised of the status of the cases pending before the First Appellate Authority, i.e. the Divisional Commissioner as below:

Division	Total no. of appeals against FSO orders pending before First Appellate authority as on 14.11.23
South Forest Division	35 (Affecting approx 113.36 ha of Forest land)
West Forest Division	7 (Affecting approx 5.88 ha of Forest Land)

- The chairman expressed strong displeasure on the status of pendency of cases before the First Appellate Authority (FAA) and directed that in light of the orders of the Hon'ble Delhi High Court, the same needs to be expedited.
- The chairman further directed that a monthly review of the pending cases before the FAA and the FSO should be done by the Divisional Commissioner to dispose of them in a time bound manner. A record of proceedings of all such meetings be marked to the Chairman, Oversight Committee.

### [Action by: Divisional Commissioner]

• The list of cases pending before the FSO and list of appeals pending before the Divisional Commissioner, including the details of the period of pender y of each case, were provided to the Committee (Annexure - III). APCCF Delhi should bring to the notice of the Chief Secretary, Delhi the pendency of the cases within next one week under information to the Chairman, Oversight Committee.

### Agenda 3: Status of tattima proceedings

- The committee was informed about cases of pending Tatimma, which is a kind of mutation deed and pertains to division of khasras between multiple parties.
- The status of tatimma proceedings as informed to the committee is as below:

SI No	Village	No. of Khasras for which Tatimma is to be Done	Tatimma Process completed	Tatimma Process Initiated	Tatimma not yet initiated
1	Asola	15	4	8	3
2	Ayanagar	35	0	20	15
3	Bhatti	41	12	19	10
4	Chattarpur	4	0	4	0
5	Devli	12	0	8	4
6	Dera Mandi	24	0	8	16
7	Maidangarhi	13	0	4	9



3	Nebsarai	3	13	2	1
)	Jonapur	25	0	6	19
0	Rajpur Khurd	3	0	0	3
11	Saidulajaib	3	0	0	3
12	Sahoorpur	2	0	2	0
13	Satbari	3	0	2	1
14	Tughlakabad	24	0	24	0
15	Pul Pehladpur	1	0	1 -	0
16	Ghitorni	1	1	0	0
17	Rajokri	5	0	1	4
18	Rangpuri	25	0	18	7
Total		239	17	125	97

The committee was informed that out of a total of 239 khasras where tattima
is to be done, the process has been completed in 17 khasras and is ongoing
in 125 khasras. The chairman directed that the process of issue of notices for
all 239 khasras should be completed immediately. Further, the Revenue
Department was directed to complete the tattima proceedings within the next
30 days by holding regular hearings.

9

**102** 

- The committee was informed that since the last meeting of the Oversight Committee dated 17.05.23, a total of 797 metres of boundary wall has been constructed in 6 villages of Southern Ridge.
- The committee was further informed that a total length of 20 km has been identified on the ground where the boundary wall shall be constructed.
- The Chairman directed DCF (South) to expedite the construction of the boundary wall. [Action by: DCF (South)]

### Agenda 5: Issues pending with DUSIB regarding rehabilitation of colonies

- Pr. Director DUSIB provided the committee with all relevant acts, rules and orders with respect to rehabilitation of colonies in NCT of Delhi.
- The Principal Director of DUSIB informed the committee that the rehabilitation
  of colonies is regulated by the DUSIB Act 2010 along with various other
  judgments of the Hon'ble Delhi High Court and the Hon'ble Supreme Court.
- The committee was informed that DoFW, GNCTD has sought the views of the Law Department, GNCTD regarding clarification of the role of DUSIB in rehabilitation of people affected by encroachment removal in forest areas and was presented in the last meeting of the oversight committee.
- Pr. Director DUSIB was directed that no rehabilitation of illegal encroachers
  can take place in forest areas. He was also informed that encroachment
  removal from forest areas cannot be delayed on the grounds of requirement
  of rehabilitation of illegal encroachers and DUSIB should cooperate with
  Forest Department in all encroachment removal activities. [Action: DUSIB]

### Agenda 6: Status of notification under Section-20 of Indian Forest Act 1927 (IFA)

The committee was informed about the progress of notification under Section
 20 of IFA 1927 in respect of Southern Ridge, South Central Ridge, Central

The committee was informed that the file for final notification under Section 20 of IFA 1927 in respect of Southern Ridge under Phase-I, comprising all encumbrance free lands, is being submitted for seeking approval of Hon'ble LG, Delhi. Subsequently, final notification under Section 20 of IFA 1927 in respect of all other lands, excluding those pending before FSO and First Appellate Authority for settlement of rights, shall be processed under Phase-II. The committee directed PCCF Delhi to expedite the process.

[Action by: DoFW]

The committee was informed that the South-Central Ridge lies in the
jurisdiction of the Delhi Development Authority (DDA) and communication has
been sent by DCF(South) to DDA to verify the khasra details of South-Central
Ridge as obtained from GSDL. The chairman directed that a copy of the said
communication be shared with the committee.

[Action by: DCF(South)]

 The chairman directed to expedite the process for final notification of Central Ridge and Northern Ridge as well as per the boundary description in the notification of 1994 and orders of FSO.

[Action by: DoFW]

• It was re-iterated by the committee that notification under Section - 20 of IFA is to be done irrespective of the ownership of the land. It was also remarked by the committee that all areas where Section - 4 notification under IFA 1927 has been done, are governed by relevant provisions of IFA 1927 and Forest(Conservation) Act 1980, and no non-forestry activity can take place in these areas without due approval. (Copy of Hon'ble SC Judgement in the case T. N. Godavarma Vs. Uol & Ors. attached as Annexure - IV)

[Action by: DCF(West, South, Central)]

 The responsibility of protection of the ridge rests with the respective agencies under whose jurisdiction the ridge lies. Each such agency must ensure that no violation of IFA 1927 and FCA 1980 occurs within their jurisdiction.



104

- The chairman assured that such activities fall under violation of Sections 3A and 3B of FCA. The sections reads as:
  - "3A. Penalty for contravention of the provisions of the Act.—Whoever contravenes or abets the contravention of any of the provisions of section 2, shall be punishable with simple imprisonment for a period which may extend to fifteen days.
  - 3B. Offences by authorities and Government departments.—
  - (1) Where any offence under this Act has been committed—
  - (a) by any department of Government, the head of the department; or
  - (b) by any authority, every person who, at the time the offence was committed, was directly in charge of, and was responsible to, the authority for the conduct of the business of the authority as well as the authority, shall be deemed to be guilty of the offence and shall be liable to be proceeded against and punished accordingly: Provided that nothing contained in this sub-section shall render the head of the department or any person referred to in clause (b), liable to any punishment if he proves that the offence was committed without his knowledge or that he exercised all due diligence to prevent the commission of such offence.
  - (2) Notwithstanding anything contained in sub-section (1), where an offence punishable under the Act has been committed by a department of Government or any authority referred to in clause (b) of sub-section (1) and it is proved that the offence has been committed with the consent or connivance of, or is attributable to any neglect on the part of, any officer, other than the head of the department, or in the case of an authority, any person other than the persons referred to in clause (b) of sub-section (1), such officer or persons shall also be deemed to be guilty of that offence and shall be liable to be proceeded against and punished accordingly."
- The chairman further mentioned that as per the recent order of MoEF&CC dated 15.05.2023 regarding FCA (Annexure V), DFO/DCF concerned has the power to book offence cases under the Act and directed the concerned DCFs to book the same wherever an offence under the Act has been committed.

[Action by: DCF(South, West, Central)]



The committee was also apprised about FCA violations in Mehrauli and other areas which fall under the ridge land RF notified under Section - 4 notification of IFA.

[Action by: DoFW]

 The chairman directed the DDA to ensure that any violation of FCA does not occur in the land of South-Central Ridge under their possession.

[Action by: Vice-Chairman, DDA]

 It was also directed that the orders of Bhurelal Committee should be studied with respect to South-Central ridge and necessary action may be initiated.

[Action by: DCF(South)]

• All development/regulating agencies including Police, DDA & MCD providing approval for building plans or starting a commercial activity should be sensitized to provisions of FCA, 1980 and direction of Hon'ble Supreme Court. Conservator of Forests Delhi was directed by the Chairman to write a DO letter to all land owning agencies apprising them of the fact that giving permissions for the non forestry activity in notified forest areas under their control, is in violation of the provisions of Forest Conservation Act(FCA), 1980 and in such cases they are liable for Prosecution under section 3A and 3B of FCA, 1980. The DO letter is to be written before 28th November 2023

[Action : CF]

### Agenda 7: Status of cases where stay has been given by various courts

- The committee was provided the detailed list of cases pending at the level of
  District courts and the Delhi High court (Annexure VI), wherein stay has
  been granted by the courts.
- The chairman directed the DoFW to pursue the cases diligently and put in all efforts for getting the stay vacated in a time bound manner.

[Action by: DCF(South & West)]

Agenda 8: Issues related to shifting of 63 institutions from Central Ridge as per order of Hon'ble SC dated 03.01.1996

The details of the 63 institutions located in the Central Ridge are as under:

S.No	Type of Institution	No. of Institutions
1.	Schools	14
2.	Colleges	. 1
3.	Playground	7
4.	Petrol pumps	12
5.	Govt. Agencies	10
6.	Institutions	5
7.	Essential	6
8.	Parks	5
9.	Religious	3
	Total	63

- The committee was informed that a few of these 63 institutions have been granted rights/allotment by the Hon'ble SC as per the order/report of the FSO in the matter. The chairman directed to check and verify the ground situation for each institution as per the Hon'ble SC's orders.
- The committee was further informed that ground verification of the area occupied by the institutions on ground and actual land use by them is being done by DCF(West). The committee noted that the present day land use by various entities must conform to the purpose for which the same has been provided to them. It was further directed that the cases where land use is different from the use permitted as per Hon'ble SC order, the same should be



- 11. Deputy Commissioner (South-East), Old Gargi College Building, Lajnat Nagar-IV, New Delhi-110024
- Chief Engineer (I&FC), Zone-1 & Zone II, L.M Bund Office Complex, Shastri Nagar, Delhi-110031
- Forest Settlement Officer, Revenue Department (South), GNCTD, M.B. Road, Saket, New Delhi-110068
- Additional Chief Secretary (Revenue) / Divisional Commissioner, 5-Sham
   Nath Marg, Prema Kunj, Civil Lines, Delhi-110054
- Director (Admin/Head of Office/ Law/Rehabilitation/Land/Board/BVK/CS/SUR/Allotment), Delhi Urban Shelter Improvement Board, Punarwas Bhawan, I.P. Estate, New Delhi-110002
- 16. APCCF(CWLW), Department of Forests and Wildlife, Govt.of NCT of Delhi
- 17. CCF (A), Department of Forests and Wildlife, Govt.of NCT of Delhi
- 18. CF, Department of Forests and Wildlife, Govt.of NCT of Delhi
- 19. DCF (S), Department of Forests and Wildlife, Govt.of NCT of Delhi
- 20. DCF (W), Department of Forests and Wildlife, Govt.of NCT of Delhi
- 21. DCF (N), Department of Forests and Wildlife, Govt.of NCT of Delhi
- 22. DCF (C), Department of Forests and Wildlife, Govt.of NCT of Delhi

#### Copy for information to:

1. PS to Chief Secretary, Delhi Secretariat, IP Estate, New Delhi

Mandeep Mittal, IFS

DCF (South)

reported as a violation of FCA2ns report should be placed before the committee in the next meeting. [Action by: DCF(West)]

#### Additional Agenda: Status of Working Plan for Delhi

The chairman expressed his displeasure at the slow pace of progress of the preparation of the working plan for Delhi and instructed FRI and DoFW to complete the same at the earliest.

The meeting ended with thanks to the chair.

Mandeep Mittal, IFS
DCF (South)

To.

- PS to Director General Forest, MoEFCC, Jal Wing, 4th Floor, MoEF&CC, Indira Paryavaran Bhawan, Jorbagh Road, New Delhi- 110003
- PS to Addl. Director General of Forest (FC), MoEFCC, Jal Wing, 4th Floor, MoEF&CC, Indira Paryavaran Bhawan, Jorbagh Road, New Delhi- 110003
- PS to Commissioner of Police, Office of the Commissioner of Police, Delhi,
   Police Headquarters, Jai Singh Road, New Delhi- 110001
- PS to Vice Chairman DDA, B Block, 1st Floor, Vikas Sadan, New Delhi 110073
- PS to Pr. Secretary/Secretary (Revenue), Govt. of NCT of Delhi, Office of the Divisional Commissioner, Revenue Department (HQ), GNCTD, 5 Sham Nath Marg, Delhi-110054
- PS to Pr. Secretary/Secretary (E&F), Govt. of NCT of Delhi, C-Wing, Delhi Secretariat
- PS to Director General (Forest), Forest Survey of India, Kaulgarh Road,
   P.O. IPE Dehradun 248195
- The Head Silviculture and Forest Management Division, Forest Research Institute, Dehradun-248006
- Deputy Commissioner (South), South Delhi, M.B. Road, Saket, New Delhi-110068
- Deputy Commissioner (New Delhi), New Delhi, District Magistrate Office, New Delhi, 12/1, Jam Nagar House, Sahajahan Road, New Delhi-110011

/64354/2024

DEPARTMENT OF FORESTS & WILDLIFE I.P.ESTATE, NEW DELHI-110002

F.No. F1(2497)/Legal/HQ/20-21/Pt2/okfpm2 Dated: 8.02.2024

Aprel MINUTES --

COMMITTEE HELD ON 29.01.2024 IN COMPLIANCE OF THE HON'BLE NGT ORDER DATED 15.01.2021 IN O.A. NO 58/2013 IN THE MATTER OF SONYA GHOSH VS GNCTD

In compliance of the Hon'ble NGT Order dated 15.01.2021 in O.A. No. 58/2013 in the matter of Sonya Ghosh Vs. GNCTD, the 8th meeting of the Oversight Committee was held on 29.01.2024 at 1:00 PM under the chairmanship of Director General of Forests & Special Secretary (DGF&SS), MoEF&CC, Govt. of India. The list of participants is attached as Annexure-A.

At the outset the DGF&SS welcomed all the participants and a brief presentation on the present status of the various agenda points was given by the CF. The following recommendations were made by the committee in respect of various agenda points:

## Agenda 1: Status of encroachment removal from forest land

- The details of ridge forest land made free from encroachment were placed before the committee (Annexure B). The committee took a positive note of encroachments removed over 2.08 Ha since the last meeting of Oversight Committee held on 14.11.23
- · The committee was apprised that the action plan for removal of encroachments in southern ridge has been divided into three categories for early and effective actions.
  - a. Khasras with Heavily built structures
  - b. Khasras with temporary structures (habitation and others)
  - c. Khasras with farm house and other structures.

- A list of khasras with encroachments under category b and c
  with total area of 80.75 ha has already been identified for
  early removal. The weekly plans for encroachment removal
  have been prepared for West Forest Division and South Forest
  Division by the concerned District Task Forces (DTFs) headed
  by the respective DMs.
- It was recommended in the meeting to prepare a schedule along with timelines for next 6 months in respect of encroachment removal in ridge reserve forest and place it before the committee in the next meeting. It was further recommended that a flowchart indicating steps of encroachment removal in respect of all categories of encroached areas be prepared so that specific issues pertaining to each area may be identified. [Action by: DM (South, South East, South West, New Delhi) DCF (South, West)]

Agenda 2: Status of notification under section 20 (Phase- I & II, Southern Ridge)

• The committee was informed about the progress of notification under Section - 20 of IFA 1927 in respect of Southern Ridge.

S.No.	Ridges	Phase 1	Status	Phase II	Status	Phase III
1.	Southern Ridge	3526.98 ha	File is submitted for approval of the Hon'ble Lt. Governor on 12.12.2023. The file is currently with DC, South.	dedicate contract contra contra contra contra contra cont	2	982.34 ha- File is being prepared.
2.	Northern Ridge	123.57 Ha.	File submitted for seeking comments/ concurrence of Revenue	erona te ta f	For phase II, proposal for notification is being	

1/64354/2024

			Department over draft notification for all areas where there are no cases pending with FSO/Appellate authority on 14.12.2023.		prepared for remaining areas.	
3.	South Central Ridge	626 Ha.	File has been submitted to DDA & Revenue Department for seeking comments/ concurrence over draft notification on 14.12.2023.  File is being	NA	NA	NA
4.	Central Ridge	На.	prepared.  DGPS survey is being conducted & draft notification is being prepared	На.	The draft notification is being prepared.	NA
5.	Nanak Pura Ridge	8.3На.	File with draft notification has been submitted on 14.12.2023 for seeking comments/concurrence DDA & Revenue Department before obtaining approval of the Hon'ble LG, GNCTD for issuing	NA	NA	NA

notification u/s 20 IFA, 1927. File is being prepared.

- It was recommended in the meeting to expedite the process of notification by coordinating with all the concerned departments and ridge managing agencies.
- The committee was apprised about the fact that the ridge reserve forest is managed by multiple agencies (details at Annexure- C
- Representatives of DDA raised a request for exclusion of area under their ownership from final notification of section-20, IFA. However, it was asserted that exclusion could only have been done by the FSO as per provisions of IFA 1927 after following the due process, had DDA approached the FSO. It was further reiterated that notification under Section 20 of IFA is to be done irrespective of the ownership of the land. It was also remarked by the committee that all areas where Section- 4 notification under IFA 1927 has been done, are governed by relevant provisions of IFA 1927 and Forest(Conservation) Act 1980, and no non-forestry activity can take place in these areas without due approval. In this regard, the committee was apprised about a self-explanatory letter written by the CF, Govt of NCT of Delhi to all ridge managing departments/agencies (Annexure- D).
- It was re-asserted that the responsibility of protection of the ridge reserve forest rests lies with the respective agencies under whose jurisdiction the ridge. Each such agency must ensure that no violation of IFA 1927 and FCA 1980 occurs within their jurisdiction. In case of any violation of FCA, 1980 appropriate actions need to be initiated, as per Acts and Rules.
- The participants were informed during the meeting that, the Supreme Court has given directions vide order dated 30.11.2023 in WPC no. 1164/2023 w.r.t the Van Sanrakshan Sanshodhan Adhiniyam, 2023(Forest (Conservation) Amendment Act, 2023). The directions is reproduced below:
  - ".... no precipitative action will be taken by the Union of India until further orders in respect of the forest, as understood in accordance with the dictionary sense."

(Annexure-D1)

-Asabesty

• It was noted the violations of FCA 1980 in South Central Ridge (626 Ha) as recorded in the minutes of the last meeting held on 14.11.2023, which is under the management of Delhi Development Authority (DDA). It was recommended that a High Level meeting at the level of MoEFCC may be called with DDA and DoFW, GNCTD with regard to South Central Ridge, Northern idle, Central Ridge and Nanakpura Ridge; as DDA is managing ridge reserve forests in all these areas. It was also recommended that the matter may be referred to REC and IRO for examination of the violations of FCA 1980 and for taking further necessary actions.

[Action by: DM (South, South East, South West, New Delhi) DCF (South, West), Ridge Managing Agencies]

Agenda 3: Status of cases pending before FSO and First Appellate Authority (Divisional Commissioner)

 The committee was informed about the status of the cases pending with the FSO as below:

Division		The same of the sa	and the second second	No. of cases pending
South Forest Division	82	41	41	41(Hearing is under process for all 41 cases).
West Forest Division	case have	have been disposed)	has been	

 The committee was apprised of the status of the cases pending before the First Appellate Authority, i.e. the Divisional Commissioner as below:

Division	Status till date	Total no. of appeals against FSO orders filed before First Appellate authority till date		
South Forest Division	32 (Affecting approx 100 ha of Forest land)	35 (Affecting approx 113.36 ha of Forest land)		
West Forest Division	• • • • • • • • • • • • • • • • • • •	7 (Affecting approx 5.88 ha of Forest Land)		

 It was recommended that in light of the orders of the Hon'ble Delhi High Court, the pendency of cases before the FSO and First Appellate Authority (FAA) needs to be expedited.

[Action by: Divisional Commissioner (FAA) & FSO]

#### Agenda 4: Status of tattima proceedings

- The status of tatimma proceedings as informed to the committee is attached (Annexure-E)
- The committee was informed that out of a total of 239 khasras
  where tattima is to be done, the process has been completed in 17
  khasras and is ongoing in 149 khasras. It was recommended that
  the process of issue of notices for all 239 khasras would be
  completed immediately. Further, the Revenue Department was
  requested to complete the tattima proceedings in association with
  Forest Department by holding regular hearings.

[Action by: DM (South, South-East, South-West, New Delhi)], DCF (South, West)]

### Agenda 5: Status of boundary wall construction

- The committee was informed that approval has been conveyed to IFCD for floating of tenders for construction of 20 km boundary wall in Southern Ridge.
- It was recommended that DCF (South)would expedite the construction of the boundary wall. [Action by: DCF (South)]

# Agenda 6: Status of cases where stay has been given by various courts

Division	No.	of	Cases	where	stay	has	been
	give	n		202-224-224			

- Azabasti

South Forest Division	130 cases
West Forest Division	14 cases (Out of which 5 cases are disposed off & 9 cases are ongoing)

- It was recommended that the DoFW would pursue the cases diligently and put in all efforts for getting the stay vacated in a time bound manner.
- [Action by: DCF(South & West)]

Agenda 7: Status of Working Plan for Delhi

Date	Status
30.06.2021	FRI, Dehradun was intimated about acceptance of their proposal for preparation of Working Plan
09.08.2021	First instalment of 20% payment (15.6 Lakh) was released
04.04.2022 Team of FRI arrives in Delhi for first field sur	
29.06.2022	FRI informs about completion of field survey and requested for supply of additional information. Information has been already provided to FRI as per their request.
29.09.2022	Second Installment of 39.00 lakh has been approved
17.11.2022	Draft Preliminary Working Plan Report (PWPR) has been received from FRI. After that a meeting to discuss the PWPR was held on 28.03.2023 at FRI with CWLW. A survey for collection of various data for preparation of the working plan is currently underway by the team of FRI, Dehradun.
Present status	A meeting was held by APCCF/HOD with FRI on 24.01.2024. As per the discussion, Vijay Ratre (IFS) informed that Part 1 of working plan is completed by FRI and part 2 will be completed in time frame of one month.

Further, FRI has also submitted additional data request to DoFW.

 It was recommended that FRI and DoFW would complete preparation of working plans at the earliest.

[Action by: FRI & DoFW]

In compliance of the directions of Hon'ble NGT, the chairman directed to schedule next meeting within one month after this meeting. Meeting ended with vote of thanks to the Chair and the Participants.

This issues with the approval of the Competent Authority.

-Asabesty

(Jabestin A., IFS)

Dy. Conservator of Forests(P&M)

## F.No. F1(2497)/Legal/HQ/20-21/Pt2/defpm2 Dated: 8.02.2024

To,

- PS to Director General Forests, MoEF&CC, Jal Wing, 4<sup>th</sup> Floor, MoEF&CC, Indira Paryavaran Bhawana, Jorbagh Road, New Delhi-110003.
- 2. PS to Addl. Director General of Forests, MoEF&CC, GOI, Jal Wing, 5th Floor, MoEF&CC, Indira Paryavaran Bhawana, Jorbagh Road, New Delhi-110003.
- 3. PS to Director General, Forest Survey of India, Kaulagarh Road, P.O, IPE Dehradun-248195.
- 4. PS to Commissioner of Police, Office of the Commissioner of Police, Delhi, Police Headquarters, Jai Singh Road, New Delhi

110001.

- 5. PS to Vice Chairman DDA, B Block, 1St Floor, Vikas Sadan, New Delhi-110073.
- PS to Additional Chief Secretary (Revenue) /Divisional Commissioner, 5- Sham Nath Marg, Prema Kunj, Civil Lines, Delhi, 110054
- PS to Principal Secretary (E&F), Govt. of NCT of Delhi, C-Wing, Delhi Secretariat.
- 8. PS to APCCF/HoD, Department of Forests and Wildlife, Govt. of NCT of Delhi.
- CCF (A), Department of Forests and Wildlife, Govt. of NCT of Delhi
- 10. The Head, Silviculture and Forest Management Division, Forest Research Institute, Dehradoon-248006.
- Deputy Commissioner (South), South Delhi, M.B. Road, Saket, New Delhi-110068.
- 12. Deputy Commissioner (New Delhi), New-Delhi, District Magistrate Office New Delhi, 12/1, Jam Nagar House, Sahajahan Road, New Delhi 110011.
- 13. Deputy Commissioner (South-East), Old Gargi College Building, Lajpat Nagar-IV New Delhi -110024.
- 14. Chief Engineer (I&FC), Zone-1 & Zone II, L.M. Bund Office Complex, Shastri Nagar, Delhi 110031.
- 15. Forest Settlement Officer/ ADM(South/South West/HQ), GNCTD, M.B. Road, Saket, New Delhi-110068.
- 16. Director (Admin/ Head of Office/ Law/ Rehabiliation/ Land/ Board/ BVK/ CS/ SUR/ Allotment), Delhi Urban Shelter Improvement Board, Punarwas Bhawan, I.P. Estate, New Delhi-110002
- 17. DCF (P&M/South/West/Central), Department of Forests and Wildlife, Govt. of NCT of Delhi.

## Copy for information to:

 PPS to Chief Secretary, Delhi Secretariat, IP Estate, IP Estate, New Delhi.

- A Jabosto

(Jabestin A., IFS)

Dy. Conservator of Forests(P&M)

## 8<sup>th</sup> OVERSIGHT COMMITTEE MEETING UNDER THE CHAIRMANSHIP OF DGF&SS ON 29.01.2024 AT 01:00 PM

ATTENDANCE SHEET

		ALIENDA	NCE SHEET	
S. No.	Name	Designation	Email and Contact Number	Signature
1.	Reena Totopo	SDM (HQ) New Sechi	98108 38088 dend @ nic-in	m
2.	S.K. Luigh	Depuly Dinector Fored-Survey of Judie Delmad.	9897297712. Shailmdrak.s Qfsi. nic. ni	Sis
3.	ABNINAN KUMAR	DCF (Welt) DOFW, GNCTD	8974131911 dctwest.gnctd@gov-in	Almar Lum
4.	J. B. Kapil	SDM (Kaltaji)	9811099544	Theop
5.	Sourcebh Sharma	CF, GNCTD	9311810076, Cf. gnctd@gov.in	he
6.	P. Viswa Kannen	CCF, GNCTD	9434285144 ccf.gnctd@gov.	is the
7.	Suncesh Boxy	ArccF	9818948257	In_
8.	ANNO CHAURAN	Dep 60 V TH	9818099042	A
9.	Ram Dulesh	Addl. DCP SED	8750870903	St
10.	Alar Agamost	ADM . Journ	98/8322200	9

S.	Name	Designation	31 Email and Contact Number	Signature
No.		•		<b>.</b>
11.	vipel pande y	DCF(N)	definest n@ gmail: con	01
12.	Vipel Pandey Mandey Mitter	DUF (8)	defronte delli Quov. in	Que
13.	· · ·			
14.				
15,				
16.				
17.				
18.				
19.				·
20.				
21.				
22.				

Annexure – B

The details of ridge forest land made free from encroachment is as given below:

SL. No.	Village	Total encroachment identified as on 05.04.2019 (ha)	Encroachment left	Total encroachment removed from 2019 till date	Encroachment removed from 14.11.2023 (in ha) to till date
1	Aaya Nagar	14.5	12.9	1.531	0
2	Chhattarpur	21.3	20.917	0.283	0
3	Nebsarai	22.29	14.28	8.2	0.16
4	Sahoorpur	20.07	15.41	4.51	0
5	Devli	38.16	37.866	0.004	0
6	Asola	56.91	42.18	14.29	1.92
7	Bhatti	40.27	38.19	1.77	0
8	Maidangarhi	6.67	3.77	2.85	0
9	Saidulajab	9.2	8.72	0.41	0
10	Satbari	15.3	10.19	5.02	0
11	Jaunapur	24.2	11.66	12.7	0
12	Deramandi	33.6	12.66	20.75	0
13	Tughlakabad	33.9	31.62	2.1	0
14	Pulpehladpur	20.7	20.17	0.42	0
15	Rajokri	18.05	14.04	3.87	0
16	Rangpuri	20.7	14.51	6.07	0

17	Mahipalpur	1.4	1.43	0	0
18	Ghitorni	1.39	1.39	1.29	0
	Total	398.61	311.903	86.068	2.08

#### Annexure - C

1. As per the records available with the Department of Forest & Wildlife, GNCTD, the details regarding ownership and management with respect to each notified ridge Reserve Forest are given below:

#### a. NORTHERN RIDGE:

Ridge Managing Agency	Area(in Hectares)
DDA	73Ha.
MCD	11Ha.
Forest	3На.
Total	87Ha.

#### b. CENTRAL RIDGE

Ridge Managing Agency	Area(in Hectares)	
Forest Department	423 Ha.	
Army(Signal Regiment)	202 На.	
DDA	85Ha.	
CPWD(Budha Jyanti & Bhagwan Mahavir Vanasthali)	37На.	
NDMC (Talkatora Garden)	25На.	
MHA	6На.	
MCD	3На.	
Northern Railways	11Ha.	
Area allotted by L&DO	70Ha.	
Total	864 Ha.	

## c. SOUTH CENTRAL RIDGE

Ridge Managing Agency	Area(in Hectares)
DDA	626 Ha.
Total	626На.

### d. SOUTHERNRIDGE

Ridge Managing Agency	Area(in Hectares)
Forest Department, DDA, SAI	6200
Total	6200На.

e. The entire 7Ha of Nanankpura Ridge is under the management of DDA.

## DEPARTMENT OF FORESTS & WILDLIFE GOVERNMENT OF NCT OF DELHI A-BLOCK, 2<sup>ND</sup> FLOOR, VIKAS BHAWAN I.P.ESTATE, NEW DELHI-110002

F1(2497)/Legal/HQ/2020-21/Part-2/dcfpm /216

Dated: 78.11.2023

To,

(As per list attached)

**Sub:** Applicability of the provisions of Forest Conservation Act(FCA), 1980-reg. Sir/Madam

Your kind attention is invited towards the Section 2 of Forest (Conservation) Act, 1980 which restricts non-forestry use of forest land. The relevant portion of the FCA, 1980 is reproduced below:

"2. Restriction on the dereservation of forests or use of forest land for non-forest purpose.—Notwithstanding anything contained in any other law for the time being in force in a State, no State Government or other authority shall make, except with the prior approval of the Central Government, any order directing,—

(i) that any reserved forest (within the meaning of the expression "reserved forest" in any law for the time being in force in that State) or any portion thereof, shall cease to be reserved;

(ii) that any forest land or any portion thereof may be used for any non-forest purpose; 1[(iii) that any forest land or any portion thereof may be assigned by way of lease or otherwise to any private person or to any authority, corporation, agency or any other organisation not owned, managed or controlled by Government;

(iv) that any forest land or any portion thereof may be cleared of trees which have grown naturally in that land or portion, for the purpose of using it for reafforestation.]"

Further, may kindly peruse judgment dated 21.07.2022 of Hon'ble Supreme Court of India in C.A.NO. 10294 OF 2013 which provides clarity over the concept of "forest land" or "forest" mentioned in above section. The relevant part of the judgment is reproduced below:

"38. Now, coming to the meaning of "forest" or "any forest land" covered by Section 2, this Court in 1997 Godavaraman's case1 has explained the legal position. Paragraphs 3 and 4 of the said decision read thus:-

"......The term "forest land", occurring in Section 2, will not only include "forest" as understood in the dictionary sense, but also any area recorded as forest in the Government record irrespective of the ownership. This is how it has to be understood for the purpose of Section 2 of the Act. The provisions enacted in the Forest Conservation Act, 1980 for the conservation of forests and the matters connected therewith must apply clearly to all forests so understood irrespective of the ownership or classification thereof...."

Thus, according to the aforesaid decision, Section 2 applies to three categories of forests:

- i. Statutorily recognized forests such as reserved or protected forests to which clause (i) of Section 2 is applicable;
- ii. The forests as understood in accordance with dictionary sense and
- iii. Any area recorded as a forest in Government records. So far as the first category of forests is concerned, it poses no difficulty as the forests under the said category covered by Clause (i) of Section 2 are statutorily recognized forests.
- 39. It is the second category which poses some difficulty. As the object of Section 2 of the 1980 Forest Act is to ensure that only sustainable growth/development takes place on forest lands. The need for giving a wider meaning to "forest" or "forest land" contemplated by the 1980 Forest Act can be well understood and justified. Moreover, the object of the 1980 Forest Act is to prevent ecological imbalance resulting from deforestation. The provision is aimed at protecting inter-dependence between the right to development of an individual and the right to the natural environment of the public at large. The Legislature has used the words "any forest" in Clauses (ii) to (iv) of Section 2 after referring to the reserved forests in Clause (i) of Section 2. The intention is to bring all the forests, whether covered by the 1927 Forest Act or not, within the sweep of the 1980 Forest Act. A dictionary always contains the meaning of the words as they are understood by people for generations. It contains the meaning of a word which is already legitimized. Lexicographers include a word in the dictionary when it is used by many in the same way. Therefore, forest as understood by its dictionary meaning is covered by Section 2."

In continuation of above, your kind attention is drawn towards the affidavit dated 15.09.1997 of the then Conservator of Forests, GNCTD filed before Hon'ble Supreme Court of India in WPC No. 202/ 1997 enlisted forest areas across NCT of Delhi, which includes details of reserve forest, protected forest and deemed forest. The areas considered as deemed forest have already been communicated to your office by Department of Forest and Wildlife, GNCTD through letter dated 11.09.2023 (copy enclosed).

The preliminary notification of Ridge Reserve Forest of Delhi under Section-4, Indian Forest Act (IFA) 1927 was done vide notification no. F.10(12)/I/PA/DCF/93/2012-17(1) dated 24.05.1994, F11(40)/PA/DCF/96(1) dated 19.03.1996 & F1(29)/PA/DC/95 dated 02.04.1996 and your kind attention is drawn to the fact that provisions of FCA, 1980 are applicable on the land notified under Section 4 of Indian Forest Act, 1927 which has been emphasized by the Hon'ble Supreme Court of India vide its order dated 07.05.2010 in WPC 202/1995. The relevant extract of the order is reproduced below:

"We are of the view, that the aforesaid order was with reference to the transitory period, namely, from the date of the issuance of the notification under Section 4 of the Forest Act, till the culmination of the process of declaration under Section 20 of the Forest Act. We are of the view, that the afore-stated direction was inevitable, in view of the fact, that in case an individual was desirous of using forest land for non-forest purposes, permission under Section 2 of the Forest (Conservation) Act, 1980 was imperative, and it is therefore, that even during the transitory period, it would be open to the Ministry of Environment and Forests, to approve a request for use of forest area for non-forest purposes, under Section 2 afore-mentioned."

The protection of Ridge & forest, as per the provisions of Forest (Conservation) Act, 1980 and the relevant orders of the Hon'ble Supreme Court of India, is the responsibility of respective ridge managing agency.

In view of the above, if any non-forestry work is proposed in ridge/ reserve forest, it is mandatory for forest & ridge managing agency to obtain following permissions/approvals as per status of land mentioned below:

	Category 1: Part of ridge notified as Forest
a	Recommendation of Ridge Management Board
Step 1:	Recommendation of Rege Mercommendation of Central Empowered Committee
Step 2:	Recommendation of Central Empowers
Step 3:	Approval of Hon'ble Supreme Court
Step 4:	Permission under Forest (Conservation) Act, 1980.
_	Category 2: Part of ridge outside notified Forest
Step 1:	Recommendation of Ridge Management Board
Step 2:	Recommendation of Central Empowered Committee
Step 3:	Approval of Hon'ble Supreme Court
Step 4:	Permission under Forest (Conservation) Act, 1980/Delhi Tree Preservation Act, 1994 (as the case may be)
Categor	y 3: Other forest areas attracting provisions of FCA, 1980.
Step 1:	Permission under Forest (Conservation) Act, 1980.

In case of forest & ridge, the proposals must be submitted to Department of Forest & Wildlife, GNCTD through concerned Dy. Conservator of Forests.

In case any violation, under FCA, 1980 i.e., use of forest land for non-forestry purpose, is done by the ridge & reserve forest managing agency, action may be initiated as per the following provisions of FCA,1980:

"Section 3A. Penalty for contravention of the provisions of the Act — Whoever contravenes or abets the contravention or any of the provisions of section 2, shall be punishable with simple imprisonment for a period which may extend to fifteen days.

Section 3B. Offences by authorities and Government departments.—

- (1) Where any offence under this Act has been committed—
- (a) by any department of Government, the head of the department; or
- (b) by **any authority, every person** who, at the time the offence was committed, was directly in charge of, and was responsible to, the authority for the conduct of the business of the authority as well as the authority, shall be deemed to be guilty of the offence and shall be liable to be proceeded against and punished accordingly:

Provided that nothing contained in this sub-section shall render the head of the department or any person referred to in clause (b), liable to any punishment if the proves that the offence was committed without his knowledge or that exercised all due diligence to prevent the commission of such offence.

(2) Notwithstanding anything contained in sub-section (1), where an offence punishable under the Act has been committed by a department of government or any authority referred to in clause (b) of sub-section (1) and

it is proved that the offence has been committed with the conser of connivance of, or is attributable to any neglect on the part, of, any officer, other than the head of the department, or in the case of an authority, any person other than the persons referred to in clause (b) of sub-section (1), such officer or persons shall also be deemed to be guilty of that offence and shall be liable to be proceeded against and punished accordingly.]"

This issue was also emphasized in the last meeting of Oversight Committee, constituted by the Hon'ble National Green Tribunal through its judgment dated 15.01.2021 in OA No. 58/2013 "Sonya Ghosh Vs. GNCTS & Ors." under chairmanship of Director General of Forests & SS, Government of India, held on 14.11.2023. The Minutes of 7th Oversight Committee was shared via email dated 21.11.2023. (copy of email is enclosed)

In view of this, you are requested to sensitize all the concerned officers/ officials of your department/ organization with regard to the contents of this letter.

## This issues with the approval of competent authority.

Yours faithfully

(Saurabh Sharma, IFS) Conservator of Forests

To.

- 1. The Commissioner of Police, Jai Singh Road, New Delhi-110001.
- The Vice Chairman, Delhi Development Authority, B- Block, 1st Floor, Vikas Sadan, New Delhi-110073
- The Commissioner, MCD Dr. S.P. Mukherjee Civic Center, JLN Marg, New Delhi-110002.
- 4. The Defence Estate Officer, Delhi Cantt. New Delhi-110010.
- 5. The Commissioner (Land), DDA, Vikas Sadan, New Delhi- 110023.
- The Executive Enineer, CPWD, Bhagwan Mahavir Vanasthali Park Malcha Marg Delhi, Delhi
- 7. The Secretary, NDMC, Palika Kendra, Parliament Street, New Delhi-110001
- 8. The Dy. Commissioner, North MCD, SPM CIVIC Centre, Minto Road New Delhi-110002

- The Land and Development Officer, Ministry of Housing & Urban Affairs, Land & Development Office, Room no. 623-A Wing, Nirman Bhawan, New Delhi-110001.
- The Deputy Director, SAI, Jawaharlal Nehru Stadium, Lodhi Road, Delhi, India.
- Engineer in Chief & Head of Department, Irrigation and Water Resources Department, Government of Uttar Pradesh, Sinchai Bhawan, Cantt Road, Udaiganj, Lucknow - 226001
- Chairman, NHAI, National Highways Authority of India, G 5&6, Sector-10, Dwarka, New Delhi – 110075.
- 13. CGM (SD, EMG & Ash Management), NTPC Limited, NTPC Bhawan, SCOPE Complex, Institutional Area, Lodhi Road, New Delhi – 110003.
- 14. The Chief Executive Officer, Delhi Cantonment Board, Delhi-110010.
- 15. The Pr. Chief Engineer Northern Railways, Baroda House, Delhi/ the Divisional Engineer (Hort.), Office of the Northern Railway Divisional Office, State Entry Road New Delhi.
- 16. JGM/ Land, DMRC, Metro Bhawan, 13, Fire Brigade Lane, Barakhmbha Road, Delhi-110001.
- 17. The Manager (Civil), HQ, DTC, Office of Sr. Manager (Civil), I.P. Estate, New Delhi-110002.
- 18. The CEO, Delhi Parks & Garden Society, 6th Floor, C-Wing, Delhi Secretariat, New Delhi.
- The Superintending Engineer (Environment) DSIIDC, Technical Center Ground Floor Building Wazirpur Delhi-110052.
- Director (HE), Directorate of Higher Education, BTE Complex, Muni Maya Ram Marg, Pitampura, Delhi-110034.
- 21. The Director, Education Department, Old Street, Delhi-110054.
- The CEO/Director, DUSIB (Delhi Urban Shelter Improvement Board), ITO, New Delhi.
- Dy. Director (Hort.) (North), PWD, 13th Floor, MSO Building, I.P Estate, New Delhi – 110002.
- Director (Horticulture), Delhi Jal Board (HQ), Varunalaya Ph-II, Jhandewalan, Karol Bagh, New Delhi-110005.
- The Director (Hort.), Environment Department, 11th Floor, MSO Building, I.P. Estate, New Delhi 110002.
- 26. The Director (Hort), NDMC, Palika Kendra, New Delhi-110001.

- 28. Chief Engineer (I&FC), Zone-I, L.M. Bund Office Complex, Shastri Nagar, Delhi-110031.
- 29. Chief Engineer (I&FC), Zone-II, L.M. Bund Office Complex, Shastri Nagar, Delhi-110031.
- 30. The DGM (CSR), NDPL, Distt. Office, T-Block, Mangol Puri, Delhi-110083.
- 31. The GM/ CSR, BSES Rajdhani Power Ltd., BSES Bhawan, Nehru Place, New Delhi-110019.

Dated: 27.11.2023 F1(2497)/Legal/HQ/2020-21/Part-2/dcfpm/216

## Copy to(for kind information):

- 1. PPS to DG Forest and Special Secretary, Ministry of Environment, Forest and Climate Change, GoI, Indira Paryavaran Bhawan Jorbagh Road New Delhi - 110 003
- 2. SO to Chief Secretary, Delhi Secretariat, IP Estate, New Delhi.
- 3. PPS to Pr. Secretary(E&F), GNCTD
- 4. PS to APCCF/HoD, Department of Forests and Wildlife, GNCTD.
- 5. PA to CCF(A), Department of Forests and Wildlife, GNCTD.
- 6. DCF(South), (West), (Central), (North), Department of Forests and Wildlife, GNCTD.

(Saurabh Sharma, IFS) Conservator of Forests

Annexure-D1 SECTION PIL-131

#### SUPREME COURT OF INDIA RECORD OF PROCEEDINGS

Writ Petition(s)(Civil) No(s). 1164/2023

ASHOK KUMAR SHARMA, INDIAN FOREST SERVICE (RETD) & ORS.

Petitioner(s)

VERSUS

UNION OF INDIA & ANR.

Respondent(s)

(IA No. 240922/2023 - STAY APPLICATION)

Date: 30-11-2023 These matters were called on for hearing today.

CORAM:

HON'BLE MR. JUSTICE B.R. GAVAI

HON'BLE MR. JUSTICE PAMIDIGHANTAM SRI NARASIMHA

For Petitioner(s) Mr Prashanto Chandra Sen, Sr. Adv.

Mr. Kaushik Choudhury, AOR

Ms. Shibani Ghosh, Adv.

Mr. Saksham Garg, Adv.

Mr. Jyotirmoy Chatterjee, Adv.

Ms. Khyati Jain, Adv.

Ms. Akshata Chhabra, Adv.

Mr. Gopal Sankaranarayanan, Sr. Adv.

Mr. Satyajit Sarna, Adv.

Mr. Prashant Padmanabbhan, Adv.

Ms. Rea Mehta, Adv.

Mr. Rahul Kukreja, Adv.

Mr. Vishal Sinha, Adv.

For Respondent(s) Mr. Balbir Singh, A.S.G.

Mr. Gurmeet Singh Makker, AOR

Mr. Naman Tandon, Adv.

Dr. Misha Kumar, Adv.

Ms. Suhashini Sen, Adv.

UPON hearing the counsel the Court made the following O R D E R

#### I.A. NO.240922/23 IN W.P.(C) NO.1164/2023

#### & W.P.(C) NO.1336/2023 @ DIARY NO.46970/2023

- W.P.(C) No. 1336/2023 @ Diary No.46970/2023 is taken on Board.
- Issue notice in W.P.(C) No. 1336/2023 @ Diary No.46970/2023.

## I.A. NO.240922/23 IN W.P.(C) NO.1164/2023

#### & W.P.(C) NO.1336/2023 @ DIARY NO.46970/2023

- 1. W.P.(C) No. 1336/2023 @ Diary No.46970/2023 is taken on Board.
- 2. Issue notice in W.P.(C) No. 1336/2023 @ Diary No.46970/2023.

1

- 3. It is the contention of the learned senior counsel for the petitioners that the Forest (Conservation) Amendment Act, 2023 has an effect of diluting the definition of forest as defined by this Court in the judgment of this Court passed on 12.12.1996 in T.N. Godavarman v. Union of India in W.P. (C) No.202/1995.
- 4. It is submitted that as per T.N. Godavarman judgment (supra) the forest as understood in accordance with the dictionary sense are also included in the definition of forest.
- 5. It is further submitted that Section 1A is likely to restrict the definition of forest and exclude the aforesaid category of forest, as understood in accordance with the dictionary sense, from the ambit of the Forest Conservation Act.
- 6. Shri Balbir Singh, learned Additional Solicitor General of India, on instructions, makes a statement that there is no intention to dilute the scope of forest as defined in the judgment of this Court in T.N. Godavarman (supra). He submits that the exemptions which will be granted under sub-section (2) of Section 1A would be in accordance with the guidelines that the Central Government would be notifying in accordance with sub-section (3) thereof. He submits that the guidelines are being finalized and would be notified in a short period. However, in order to address the concern of the petitioners, he makes a statement that no percepetative actions will be taken by the Union of India until further orders in respect of the forest, as understood in accordance with the dictionary sense.
- Four weeks' time is granted for filing reply.
- 8. Rejoinder affidavit, if any, be filed within two weeks thereafter.
- List after six weeks.

Annexure – E

The status of tatimma proceedings as informed to the committee is as given below:

S.No.	Village	No. of Khasras for	Tatimma	Tatimma
		which Tatimma is to be Done Process		Process
			completed	Initiated
1.	Asola	15	4	12
2.	Ayanagar	35	0	20
3.	Bhatti	41	12	31
4.	Chattarpur	4	0	4
5.	Devli	12	0	8
6.	Dera Mandi	24	0	8
7.	Maidangarhi	13	0	4
8.	Nebsarai	3	0	2
9.	Jonapur	25	0	6
10.	Rajpur Khurd	3	0	0
11.	Saidulajaib	3	0	0
12.	Sahoorpur	2	0	2
13.	Satbari	3	0	2

14.	Tughlakabad	24	0	24
15.	PulPehladpur	1	0	1
16.	Ghitorni	1	1	1
17.	Rajokri	5	0	0
18.	Rangpuri	25	0	24
	Total	239	17	149

### DEPARTMENT OF FORESTS & WILDLIFE GOVERNMENT OF NCT OF DELHI A-BLOCK, 2<sup>ND</sup> FLOOR, VIKAS BHAWAN I.P.ESTATE, NEW DELHI-110002

F.No. 1(2497)/Legal/HQ/20-21/Pt3 139 - 56 Dated the D. April, 2024

Minutes of the 9<sup>th</sup> meeting of the Oversight Committee constituted in compliance with the order of Hon'ble NGT (Principal Bench), New Delhi dated 15.01.2021, held in Krishna Conference Hall, Indira Paryawaran Bhawan, New Delhi on 13.03.2024 at 15:00 hrs.

In compliance with the order dated 15.01.2021 of the Hon'ble NGT, the Principal Bench, New Delhi in the matter O.A. No. 58/2013 titled *Sonya Ghosh Vs. GNCTD*; the 9<sup>th</sup> meeting of the Oversight Committee (hereafter mentioned as the Committee) was held on 13.03.2024 at 15:00 hrs. under the Chairmanship of the Director General of Forests & Special Secretary (DGF&SS), MoEF&CC, Govt. of India. The list of participants in the meeting is enclosedin Annexure-A.

At the outset, the DGF&SS welcomed all the participants. Thereafter, the Conservator of Forests, Department of Forests and Wildlife (DoFW), Government of NCT of Delhi (GNCTD) made a presentation on the current status of actions carried out by the DoFW under the agenda items considered in the meeting. After discussions and deliberations in the meeting, the following recommendations/directions were made by the Committee:

# Agenda 1: Status of encroachment removal from the forest landin the NCT of Delhi.

- a) The details of ridge forest land made free from encroachments as provided in Annexure-B were placed before the Committee. The Committee noted that encroachments from nearly 5.34 hectares of forest land in the Southern Ridge forests were removed by the DoFW, GNCTD since the last report submitted by it on 29.01.2024.
- b) Suitable/efficient machinery may be arranged and sufficient labor force may be mobilized timely to achieve rapid progress on eviction of encroachments. [Action: DoFW, GNCTD]
- c) The Committee was informed by the DoFW, GNCTD that i) weekly plans were already prepared by the DCF (West) for removal of forest encroachments recorded in the villages of Ghitorni (50-day plan), Rangpuri (40-day plan), and Rajokari (6-day plan), ii) The DCF (South) prepared Encroachment Removal Plan (ERP) for the villages of Bhatti and Dera Mandi (7- week plan). The plans were conveyed to the DM (South) vide letters dated 16.02.2024 and 07.03.2024. The Committee however desired to know the status of implementation of the Encroachment Removal Plan for the remaining areas. [Action: DoFW, GNCTD]

- Page 2 of 6 136
- d) The Committee recommended that the District Task Force (DTF)of the concerned District should hold fortnightly meetings to review and execute the encroachment removal plans in respect of the Ridge Reserve Forest. [Action: Concerned DM, DoFW, GNCTD]
- e) In this regard, the Committee recommended that a high-level meeting between the MoEFCC, DDA and the Department of Forests and Wildlife, GNCTD be convened to discuss eco-restoration and way forward for ridge reserve forests. [Action;DoFW, GNCTD and MoEF&CC,GoI]

#### Agenda 2: Status of notification under section 20 of the IndianForest Act, 1927.

a) The Committee was informed as provided in Annexure **C** about the current status of notification of forest land under Section 20 of the Indian Forest Act, 1927. The Committee however recommended that the Revenue Department, GNCTD should expedite the process of final notification of the forest land in the Southern Ridge under Section 20 of the Indian Forest Act, 1927. The Committee also desired that the progress of notification of forest land under section 20 of the Indian Forest Act, 1927 with their Khasra details may be apprised to the Committee in the next meeting.

#### [Action: Divisional Commissioner, Concerned DM, DoFW, GNCTD]

- b) It was noted by the Committee in its 7<sup>th</sup> meeting held on 14.11,2023 that violations of the Van (Sanrakshan Evam Samvardhan) Adhiniyam 1980, were recorded in the South Central Ridge (626 ha), which had been under the management control of the Delhi Development Authority (DDA). The Committee reiterated that the responsibility for the protection of the ridge reserve forest lies with the respective land-owning agencies under whose jurisdiction the ridge forest is situated. The concerned land-owning agency must ensure that no violation of any provision of the Indian Forest Act, 1927 or Van (Sanrakshan Evam Samvardhan) Adhiniyam 1980. In case any violation of any provision of any of these two Acts is made/found,appropriate action should be initiated by the DoFW, GNCTD as per the extant relevant Acts and Rules. [Action: All Ridge Management Agencies, DoFW, GNCTD]
- c) It was also recommended that the factual status of the forest encroachments in the NCT, Delhi be referred to the Regional Office (RO), MoEF&CC, Govt. of India, Lucknow along-with the details of violations of the Van (Sanrakshan Evam Samvardhan) Adhiniyam 1980 for examination and initiating/taking further necessary actions. [Action: DoFW, GNCTD and RO, Lucknow, MoEF&CC]

# Agenda 3: Status of cases pending before the Forest Settlement Officer (FSO) and the First Appellate Authority (Divisional Commissioner, GNCTD).

a) The Committee was informed about the current status of the cases pending with the FSO as below;

South Forest Division, NCT, Delhi		Total no. of cases	No. of Cases Disposed	No. of cases pending	
		92	46	46	
West Division, NCT, Delhi	Forest	15	5	10	

b) The Committee was also apprised of the current status of the cases pending before the First Appellate Authority, i.e. the Divisional Commissioner, GNCTD as below;

Forest Division	Total number of appeals against FSO orders filed before the First Appellate Authority
South Forest Division, NCT Delhi	36 (covering approx. 113.36 ha of forest land)
West Forest Division, NCT Delhi	7(covering approx. 5.88 ha of forestland)

c) The Committee was apprised about a DO letter sent by the DGF & SS, MoEFCC to the Chief Secretary, GNCTD for timely disposal of appeals. The Committee further reiterated that the cases before the FSO and the First Appellate Authority (FAA) may be settled at the earliest.

[Action: Divisional Commissioner (FAA), FSO, DoFW, GNCTD]

#### Agenda 4: Status of tattima proceedings in respect of the notifiedforest lands.

- a) The status of tattima proceedings as informed by the DoFW, GNCTD before the Committee is given in Annexure-D.
- b) It was informed that the process has been completed in 17 khasras. Accordingly, the Committee advised the Revenue Department, GNCTD, that the process in respect of remaining khasras was to be completed in time bound manner in coordination with the DoFW, GNCTD. [Action: Concerned DM, DoFW, GNCTD]

### Agenda 5: Status of boundary wall construction to protect ridge forest land.

a) The Committee was apprised that the work for the construction of 20 km long boundary wall to protect the Southern Ridge has been initiated by the Irrigation and Flood Control Department (IFCD), GNCTD on 25.01.2024. A plan was also

- prepared to construct/repair a boundary wall of 3.54 km to protect the Central Ridge forest.
- b) The Committee advised the DoFW, GNCTD that the construction of boundary walls and eco-restoration of evicted areas are of utmost importance. Hence, it should be executed on priority.
- c) The Committee was also apprised of the huge budgetary constraints /limitations faced by the DoFW, GNCTD in the BE 2024-25 of the Government of NCT of Delhi. Accordingly, the Committee recommended that the DoFW, GNCTD may take up the matter with the Chief Secretary, GNCTD to resolve the issue so that progress of the construction of boundary walls and eco- restoration of the evicted areas are not hampered. [Action: DoFW, GNCTD]

# Agenda 6: Status of cases where stays of proceedings were awarded by various Hon'ble Courts.

 a) The Department of Forest and Wildlife, GNCTD submitted thefollowing status in respect of litigation pending before various Hon'ble Courts;

Division	No. of cases disposed of (since the last meeting)	No. of Cases where proceedings are still under stay
South Forest Division, NCT, Delhi	10 cases	120 cases
West Forest Division, NCT Delhi	5 cases	9 cases

b) The Committee advised that the DoFW, GNCTD should pursue the cases diligently in different courts and put in efforts to get the stays of proceedings vacated expeditiously. [Action by: DoFW, GNCTD]

# Agenda 7: Status of preparation of Working Plans for the Forest Divisions in NCT of Delhi.

a) The DoFW, GNCTD informed that the preparation of working plans for all the four Divisions of NCT Delhi by the FRI was initiated on 30<sup>th</sup> June 2021. As of now, Part I of the working plans was completed, and Part II would get completed in a month. A timeline as intimated by DoFW, GNCTD regarding preparation of the working plans for the Forest Divisions in the NCT, Delhi is enclosed as Annexure – E.

b) However, the Committee advised that the FRI and the DoFW, GNCTD should complete the preparation of working plans for the Forest Divisions in NCT Delhi in a time-bound manner. The timeline prepared should be intimated to the Committee in the next meeting. [Action: FRI & DoFW, GNCTD]

The meeting ended with a vote of thanks to the Chair and all theparticipants.

(Mandeep Mittal IFS) Dy. Conservator of Forests (P&M)/LO

F.No. F1(2497)/Legal/HQ/20-21/Pt3/139-56

Dated: 05 .04.2024

To,

- 1. PS to Addl. Director General of Forests (FC), MoEF&CC, GOI, IndiraParyavaran Bhawana, Jorbagh Road, New Delhi-110003.
- 2. PS to Director General, Forest Survey of India, Kaulagarh Road, P.O, IPE Dehradun-248195.
- 3. PS to Commissioner of Police, Office of the Commissioner of Police, Delhi, Police Headquarters, Jai Singh Road, New Delhi 110001.
- 4. PS to Vice Chairman DDA, B Block, 1St Floor, Vikas Sadan, New Delhi-110073.
- PS to Additional Chief Secretary (Revenue) / Divisional Commissioner, 5-Sham Nath Marg, Prema Kunj, Civil Lines, Delhi, 110054
- 6. PS to Principal Secretary (E&F), Govt. of NCT of Delhi, C-Wing, DelhiSecretariat.
- PS to APCCF/HoD, Department of Forests and Wildlife, Govt. of NCT of Delhi.
- 8. The Head, Silviculture and Forest Management Division, Forest Research Institute, Dehradoon-248006.
- 9. The Deputy Commissioner (South), South Delhi, M.B. Road, Saket, New Delhi-110068.
- The Deputy Commissioner (New Delhi), New Delhi, District Magistrate Office New Delhi, 12/1, Jam Nagar House, Sahajahan Road, New Delhi 110011.
- The Deputy Commissioner (South-East), Old Gargi College Building, Lajpat Nagar-IV New Delhi -11002

- 12. The Deputy Commissioner (South-West), 1286, Old Delhi Gurgaon Rd, Kapas Hera Extension, Kapas Hera Estate, New Delhi, Delhi 110037.
- The DCF (P&M/South/West/Central), Department of Forests and Wildlife, Govt. of NCT of Delhi.
- 14. Chief Engineer (I&FC), Zone-1 & Zone II, L.M. Bund Office Complex, Shastri Nagar, Delhi 110031.
- Forest Settlement Officer/ ADM (South/South West/HQ), GNCTD, M.B. Road, Saket, New Delhi-110068.
- Director (Admin/ Head of Office/ Law/ Rehabilitation/ Land/ Board/ BVK/ CS/ SUR/ Allotment), Delhi Urban Shelter Improvement Board, Punarwas Bhawan, I.P. Estate, New Delhi-110002

#### Copy for information to:

- 1. PS to Director General Forest, MoEF&CC, Jal Wing, 4<sup>th</sup> Floor, MoEF&CC, Indira Paryavaran Bhawana, Jorbagh Road, New Delhi- 110003.
- 2. PPS to Chief Secretary, Delhi Secretariat, IP Estate, New Delhi.

(Mandeep Mittal IFS)
Dy. Conservator of Forests (P&M)/LO

## ATTENDANCE SHEET

**Subject:** 9th Meeting of Oversight Committee under chairmanship of DG&SS reg. section 20 on 13.03.2024 at 3:00PM

S.N	Name & Designation (Department)	Department	Email ID /Contact
1.	Suneesh Buxy APCCF/HoD	DoFW	9868948253
2.	P. Vishwa Kannan CCF	DoFW	9434285144
3.	Saurabh Sharma CF	DoFW	9311810076
4.	Jabestin A. DCF (P&M)	DoFW	9531937669
5.	S.K. Singh DD, FSI	FSI	98997897712
6.	Anoop Thakur Director LM DDA	DDA	9873634545
7.	Vipul Pandey DCF (South)	DoFW	9594272800
8.	Kuldeep Singh AE, I&FC	I&FC	9968617272
9.	Raveendra Kumar SE, I&FC	I&FC	9958865617
10.	Vivek Chauhan EE CD-V	I&FC	9958890105
11.	Atul Bhartoga NT, O/o SDM Vasant Vihar	Revenue Department	9650791838
12.	Ashok Vishnoi Addl. DCP(South)	Police	8750870803
13.	Radhey Sham Meena SDM, Saket	Revenue Department	9119111191
14.	Mandeep Mittal DCF (West)	DoFW	9891403625

Annexure-B

The details of ridge forest land made free from encroachment:

SL. No.	Village	Total encroachment identified as on 05.04.2019 (ha)	Encroachment left	Total encroachment removed from 2019 till date	Encroachment removed from 29.01.2024(in ha) to till date	Division
1	Aaya Nagar	14.5	12.9	1.731	0.241	South
2	Chhattarpur	21.3	20.917	0.283	0	South
3	Nebsarai	22.29	14.28	8.2	0	South
4	Sahoorpur	20.07	15.41	4.51	0	South
5	Devli	38.16	37.866	0.004	0	South
6	Asola	56.91	38.17	18.74	4.45	South
7	Bhatti	40.27	38.19	1.77	0	South
8	Maidangarhi	6.67	3.77	2.85	0	South
9	Saidulajab	9.2	8.72	0.41	0	South
10	Satbari	15.3	10.19	5.02	0	South
11	Jaunapur	24.2	11.66	12.7	0	South
12	Deramandi	33.6	12.66	20.75	0	South
13	Tughlakabad	33.9	31.62	2.5	0.4	South
14	Pulpehladpur	20.7	20.17	0.42	0	South
15	Rajokri	18.05	14.04	3.87	0	West
16	Rangpuri	20.7	14.257	6.323	0. 253	West
17	Mahipalpur	1.4	1.43	0	0	West
18	Ghitorni	1.39	1.39	1.29	0	West
	Total	398.61	308.552	91.118	5.34	

155 **143** 

#### ANNEXURE C

#### Status of notification under section 20

Southern	Phase 1	· All the khasras satisfying following conditions were identified in the first
Ridge		phase:
		· Free from encroachment;
		· No pending Tattima proceedings; and
		<ul> <li>No pending litigation before Courts, Forest Settlement Officer (FSO) and Appellate Authority</li> </ul>
		<ul> <li>Phase-I constitute approximately 3630.04 ha &amp; 58.4% area of Southern Ridge</li> </ul>
		Final notifications under section 20 in respect of 2 villages have been issued under Phase-I comprising a total area of 96.16 ha
		<ul> <li>Current status: . Additional area of 3526.98 ha in 13 villages has been concurred by Law and Revenue Departments and has been submitted for approval of the Hon'ble Lt. Governor on 12.12.2023. The file is currently with DC, South.</li> </ul>
	Phase 2	· Those khasras have been identified where there are encroachment, but no litigations are pending before FSO and Appellate Authority.
		· Those khasras where Tattima proceedings are not required/pending.
		Those Khasras which were left during phase 1 due to certain reasons are taken up in phase II.
		<ul> <li>Khasras in Phase-II constitute approximately 1594.52 ha &amp;</li> <li>25.71% area of Southern Ridge</li> </ul>
		· Current status: File is being prepared.
	Phase 3	· All the khasras where rights and concessions are yet to be settled by FSO and Appellate Authority
		Those khasras where Tattima proceedings are yet to be completed by Revenue Department, will be taken up for notifications after the completion of all required action by FSO and Revenue Department in due course of time. Khasras in <b>Phase-III</b> constitute approximately <b>982.34 ha &amp; 15.8% area of Southern Ridge</b> .

	156 <b>144</b>					
Name of Ridge	Area proposed for notificatio n	Status of Notification				
Norther n Ridge						
Phase I	123.57	Phase I final notification of Northern Ridge (All the khasras satisfying certain conditions i.e., Free from encroachment; No pending Tattima proceedings; and No pending litigation before Courts, Forest Settlement Officer (FSO) and Appellate Authority) was submitted for concurrence of Revenue Department over draft notification on 14.12.2023 for 123.57 Ha. of Northern Ridge.  The file was returned by the Revenue Department raising query regarding khasra numbers proposed in the draft final notification while preliminary notification under section 4 of IFA, 1927 was as per boundary details, stating that this might raise disputes in respect of demarcation.  File is being prepared for resubmission.				
Phase II		Phase II- Final notification of Northern Ridge (where there are encroachments have been identified where no litigations are pending before FSO and Appellate Authority, Khasras which were left during phase 1 due to certain reasons and Khasras for which Tattima proceedings are not required) for approximately 7.057 Ha.  The proposal is being prepared and shall be submitted when the proposal of Phase-I is resubmitted.				

Name of Ridge	Total Area (Ha)	Area Proposed for Notification (Ha)	Status
South Central Ridge	626	626	<ul> <li>•File submitted to DDA &amp; Revenue Department for comments/ concurrence over draft notification on 14.12.2023.</li> <li>•File was returned by DDA on 04.01.2024 mentioning extracts of the file has been taken and further necessary action will be taken accordingly.</li> <li>•File was returned by Revenue Department on 15.01.2024 mentioning no case pertaining to villages of South Central Ridge i.e., Lado Sarai, Masoodpur, Mehrauli, Ladha Sarai, Katwaria Sarai, Ber Sarai and Adhchini is pending at the court of FSO/ADM(South).</li> <li>•Further has informed that these villages have been urbanized and under the ownership of DDA. Therefore requested to take up this matter with DDA.</li> <li>•Further Revenue Department has raised a query regarding khasra numbers of the villages in the South Central Ridge as notification dated 1994 does not mention khasra details.</li> <li>•In this regard it is to mention that the proposal for notification been prepared based on khasra available with GSDL and boundary description as mentioned in notification Notification dated 24.05.1994.</li> <li>File is being prepared for resubmission.</li> </ul>

Name of Ridge	Total Area (Ha)	Status				
Central Ridge	864	Chief Secretor Forests up 2. DGPS Sur of 83 inst	24 & 23.0 retary, GN ander Security of Contitutions, Statistions, Statistics	O2.2024 were had NCTD regarding tion-20,IFA, 192 entral Ridge is present in/on to 53 institutions were had been sent to the se	1.2024, 02.02.2  The description of the periphery of were found on grands.	airmanship of on of Reserve a list is prep Central Ridge
		Category	Total		Status	
				Excluded from proposed RF by FSO/Hon'ble Supreme Court		
		Institutions found on ground	53	37	13	3

Name of Ridge	Total Area	Area proposed for notification  Phase 1	Status of Notification
Nanak Pura Ridge	7 Ha	8.36 На	<ul> <li>File with draft notification submitted on 14.12.2023 for comments/ concurrence of DDA &amp; Revenue Department.</li> <li>File was returned by DDA on 04.01.2024 mentioning the extracts of the file has been taken and further necessary action will be taken accordingly.</li> <li>File was returned by Revenue Department on 09.01.2024 informing a meeting was conducted on 03.01.2024 with all concerned land owning agencies (DDA, Revenue &amp; Cantonment Board, Defense State Office) including RO (West Forest Division).</li> <li>It was decided that DoFW may issue preliminary notification under Section-4 of IFA, 1927 by khasra no. and inviting claims and objections thereafter before issuing notification under section 20 of IFA, 1927.</li> <li>However, the proposal for notification has been prepared based on khasra available with GSDL and boundary description as mentioned in notification Notification dated 19.03.1996.</li> </ul>

ANNEXURE-D

## **Status of Tattima proceedings**

SL. No.	Village	No. of Khasras for which Tatimma is to be Done	Tatimma Process completed	Tatimma Process Initiated
1	Asola	15	4*	12
2	Ayanagar	35	0	20
3	Bhatti	41	12	31
4	Chattarpur	4	0	4
5	Devli	12	0	8
6	Dera Mandi	24	0	8
7	Maidangarhi	13	0	4
8	Nebsarai	3	0	2
9	Jonapur	25	0	6
10	Rajpur Khurd	3	0	0
11	Saidulajaib	3	0	0
12	Sahoorpur	2	0	2
13	Satbari	3	0	2
14	Tughlakabad	24	0	24
15	Pul Pehladpur	1	0	1
16	Ghitorni	1	1	0
17	Rajokri	5	0	5
18	Rangpuri	25	0	24

#### Annexure-E

#### **Status of Working Plan**

Date	Status
30.06.2021	FRI, Dehradun was intimated about acceptance of their proposal for preparation of Working Plan
09.08.2021	First instalment of 20% payment (15.6 Lakh) was released
04.04.2022	Team of FRI arrives in Delhi for first field survey
29.06.2022	FRI informs about completion of field survey and requested for supply of additional information. Information has been already provided to FRI as per their request.
29.09.2022	Second Installment of 39.00 lakh has been approved
17.11.2023	Draft Preliminary Working Plan Report (PWPR) has been received from FRI. After that a meeting to discuss the PWPR was held on 28.03.2023 at FRI with CWLW. A survey for collection of various data for preparation of the working plan is currently underway by the team of FRI, Dehradun.
Present status	Part 1 of working plan is completed by FRI and part 2 will be completed in time frame of one month.

#### DEPARTMENT OF FORESTS & WILDLIFE GOVERNMENT OF NCT OF DELHI A-BLOCK, 2<sup>ND</sup> FLOOR, VIKAS BHAWAN I.P.ESTATE, NEW DELHI-110002

F.No. 1(2497)/Legal/HQ/20-21/Pt3/dcfpm r3 2024

Dated the .2.1 May,

Minutes of the 10<sup>th</sup> meeting of the Oversight Committee constituted in compliance with the order of Hon'ble NGT (Principal Bench), New Delhi

In compliance with the order of Hon'ble NGT dated 15.01.2021 in O.A. No. 58/2013 in the matter of Sonya Ghosh Vs. GNCTD, the 10<sup>th</sup> meeting of the Oversight Committee was held on 01.05.2024 at 3:00 PM under the Chairmanship of Director General of Forests & Special Secretary, MoEF&CC, Govt. of India. The list of participants is attached as **Annexure-A**.

At the outset, the DGF&SS welcomed all participants in the meeting and advised collective efforts for expeditious implementation of the planned work activities to comply with the order of the Hon'ble Court. Thereafter, a brief presentation on the present status of various agenda items was given by the Additional Principal Chief Conservator of Forests & HoD, Department of Forests and Wildlife (DoFW), Government of NCT of Delhi (GNCTD). After detailed deliberations, the following recommendations were made by the Committee: -

Agenda 1: Status of encroachment removal from the forest land in the NCT of Delhi.

- a. The details of ridge forest land made free from encroachments as provided in Annexure-B were placed before the Committee. The committee noted that there has been no significant progress in the eviction of encroachments since the last report submitted on 13.03.2024.
- b. The committee was informed by the Department of Forest and Wildlife, GNCTD, that due to the Model Code of Conduct enforced by the Election Commission of India, the department is currently unable to proceed with encroachment removal drives in the NCT of Delhi. The committee recommended expediting the process once the restrictions are lifted.
- c. The committee also recommended that suitable/efficient machinery may be arranged and sufficient labour force may be mobilized timely to achieve rapid progress on the eviction of encroachments. [Action: DoFW, GNCTD]
- d. The Committee was informed by the DoFW, GNCTD that weekly plans have been prepared by the DCF (West) for the removal of forest encroachments recorded in the villages of Ghitorni (50-day plan), Rangpuri (40-day plan), and Rajokari (6-day plan). The DCF (South) has prepared an Encroachment

Removal Plan (ERP) for the villages of Bhatti and Dera Mandi (7-week plan). The plans were conveyed to the DM (South) vide letters dated 16.02.2024 and 07.03.2024. The Committee however desired to know the status of implementation of the Encroachment Removal Plan for the remaining areas. [Action: DoFW, GNCTD]

e. The Committee recommended that the District Task Force (DTF) of the concerned District should hold fortnightly meetings to review and execute the encroachment removal plans in respect of the Ridge Reserve Forest.

[Action: Concerned DM, DoFW, GNCTD]

Agenda 2: Status of notification under section 20 of the Indian Forest Act, 1927.

a. The Committee was informed as provided in Annexure C about the current status of notification of forest land under Section 20 of the Indian Forest Act, 1927. The Committee however recommended that the DDA & Revenue Department, GNCTD should expedite the processing of files submitted for final notification of the forest land in the Southern Ridge, South Central Ridge & Nanakpura Ridge under Section 20 of the Indian Forest Act, 1927. The Committee also recommended that the progress of notification of forest land under section 20 of the Indian Forest Act, 1927 with their Khasra details may be apprised to the Committee in the next meeting.

[Action: FSO, Divisional Commissioner, Concerned DM, DoFW, GNCTD]

- b. The committee was apprised of a court order dated 08.11.2023 of the Hon'ble High Court of Delhi in W.P.(C). No. 9965/2016 "Devinder Vs. LG & Ors." The relevant part of the order is reproduced below:
  - "8. The NGT passed the order on 15.01.2021, since then more than 2 years and 10 months have elapsed and till date, the concerned Chief Secretary has not taken any action, which shows complete disregard to the orders passed by the Court.
  - 9. Therefore, I am of the view that prima facie the Chief Secretary is in contempt of the order dated 15.01.2021 passed by the NGT and is liable to be prosecuted under the Contempt of Courts Act, 1971.
  - 10. As a last and final opportunity a period of two weeks are granted to comply with the order dated 15.01.2021. If the said notification is not issued within 2 weeks from today, the Chief Secretary shall appear through VC on the next date of hearing."

In W.P.(C) 9965/2026 titled as Devinder Singh Vs. Lt. Governor & Ors. the

Hon'ble High Court passed the directions vide order dated 15.12.2023 produced below:

- "2. Admittedly, out of an area of about 7784 hectares of the Ridge land, Section 20 notification under the Indian Forest Act, 1927 has been moved only for an area of 96.16 hectares leaving an area of about 7688 hectares of Ridge land non-notified under section 20 of the Indian Forest Act, 1927.
- 6. Mr. Satyakam, learned ASC states that 2 weeks may be granted to the respondent to file a better affidavit and the respondent shall also ensure that substantial portion of 7688 hectares of Ridge land would be notified under Section 20 of the Indian Forest Act.
- 7. In addition, Mr. Satyakam, learned ASC also assures that the respondent shall take extra efforts and employ more people to ensure that not a single inch of the Ridge land is encroached.
- 8. At request of Mr. Satyakam, learned ASC, L&DO and DDA is impleaded as a necessary party. Mr. Kirtiman Singh, learned CGSC accepts notice for L&DO and Mr. Satyakam, learned ASC accepts notice for DDA. L&DO and DDA are impleaded only for the ensuring implementation of the notification dated 19.05.2004 and for handing over of forest land to the Department of Forest, GNCTD."
- c. In compliance of the above mentioned order, 13 meetings have been conducted on the following dates: 23.01.2024, 29.01.2024, 02.02.2024, 09.02.2024, 16.02.2024, 23.02.2024, 01.03.2024, 07.03.2024, 18.03.2024, 20.03.2024, 01.04.2024, 05.04.2024 & 16.04.2024 under the Chairmanship of the Chief Secretary, GNCTD, regarding the Final Notification of Reserve Forests under Section-20, IFA, 1927. The committee was informed by APCCF/ HoD that the DPGS survey and demarcation of the central ridge has been completed by the DCF(W).
- d. The committee re-iterated that in case of any rights/claims preferred by claimants, the same may be accepted or rejected by the Forest Settlement Officer/First Appellate Authority as per the IFA, 1927. Further, in the case of any non-forestry work in Forest Areas/Ridge/Morphological Ridge, prior permission of the competent authorities must be obtained under the Van (Sanrakshan Evam Samvardhan) Adhiniyam 1980.
- e. It was noted by the Committee in its <sup>† h</sup> meeting held on 14.11.2023 that violations of the Van (Sanrakshan Evam Samvardhan) Adhiniyam 1980, were recorded in the South Central Ridge (total ridge area 626 ha), which had been under the management control of the Delhi Development Authority

(DDA). The Committee reiterated that the responsibility for the protection of the ridge reserve forest lies with the respective land-owning agencies under whose jurisdiction the ridge forest is situated. The concerned land- owning agency must ensure that there is no violation of any provision of the Indian Forest Act, 1927 or Van (Sanrakshan Evam Samvardhan) Adhiniyam 1980. In case any violation of any provision of any of these two Acts or of other Acts related to forest and wildlife is made/ found, appropriate action should be initiated by the DoFW, GNCTD at the earliest as per the extant relevant Acts and Rules. Status in this matter should be placed by the Department of Forest and Wildlife, Government of NCT of Delhi before the Oversight Committee in its next meeting. The extent of encroachment in the forests, violations of any provision of the Indian Forest Act, 1927 or Van (Sanrakshan Evam Samvardhan) Adhiniyam 1980 or any other Acts and Rules related to forest and wildlife; and actions taken on encroachments and violations should be included in the status report to be placed before the Oversight Committee in its next meeting.

[Action: All Land owning/Ridge Management Agencies, DoFW, GNCTD]

- f. It was recommended in the meeting that the factual status on encroachment in the forests, violations of any provision of the Indian Forest Act, 1927 or Van (Sanrakshan Evam Samvardhan) Adhiniyam 1980 or any other Acts and Rules related to forest and wildlife; and actions taken on encroachments and violations be referred by the Department of Forest and Wildlife, Government of NCT of Delhi to the Regional Office (RO), MoEF&CC, Govt. of India, Lucknow for examination and initiating/taking further necessary actions in the matter. Status in this matter should be placed by the Department of Forest and Wildlife, Government of NCT of Delhi before the Oversight Committee in its next meeting. The officer-in-charge of the Regional Office (RO), MoEF&CC, Govt. of India, Lucknow may also be requested to attend the next meeting of the Oversight Committee as a special Invitee. [Action: DoFW, GNCTD and RO, Lucknow, MoEF&CC]
- g. It was recommended that a high-level meeting would be convened at the level of the Ministry of Environment, Forest and Climate Change (MoEFCC) with the DDA and the Department of Forests and Wildlife, Government of NCT of Delhi on formulation and implementation of suitable strategies to avoid violation of the Indian Forest Act, 1927 and the Forest (Conservation) Act, 1980/ Van (Sanrakshan Evam Samvardhan) Adhiniyam, 1980 in the forest areas. The meeting would be in respect of the Ridge Reserve Forests

under the DDA. The agenda items of the meeting would be prepared and shared by the Department of Forests and Wildlife, Government of NCT of Delhi with the MoEF&CC within a week and thereafter, the meeting would be convened within another one week.

[Action by: Department of Forests and Wildlife, Government of NCT of Delhi]

Agenda 3: Status of cases pending before the Forest Settlement Officer (FSO) and the First Appellate Authority (Divisional Commissioner, GNCTD).

 a. The Committee was informed about the current status of the cases pending with the FSO as below;

Division	Total no. of cases	No. of Cases Disposed	No. of cases pending
South Forest Division, NCT, Delhi	92	46	46
West Forest Division, NCT, Delhi	15	5	10

 The Committee was also apprised of the current status of the cases pending before the First Appellate Authority, i.e. the Divisional Commissioner, GNCTD as below;

Forest Division	Total number of appeals against FSO orders filed before the First Appellate Authority	
South Forest Division, NCT Delhi	36 (covering approx. 113.36 ha of forest land)	
West Forest Division, NCT Delhi	7(covering approx. 5.88 ha of forest land)	

c. The Committee was apprised about a DO letter sent by the DGF & SS, MoEFCC to the Chief Secretary, GNCTD for timely disposal of appeals. The Committee further reiterated that the cases before the FSO and the First Appellate Authority (FAA) may be settled at the earliest.

[Action: Divisional Commissioner (FAA), FSO, DoFW, GNCTD]

Agenda 4: Status of tattima proceedings in respect of the notified forest lands.

- a. The status of tattima proceedings as informed by the DoFW, GNCTD before the Committee is given in Annexure-D.
- b. It was informed that the process has been completed in 17 khasras The Committee advised the Revenue Department, GNCTD to complete the process in respect of remaining khasras in a time-bound manner and in coordination with the DoFW, GNCTD. [Action: Concerned DM, DoFW, GNCTD]

#### Agenda 5: Status of boundary wall construction to protect ridge forest land.

- a. The Committee was apprised that the work for the construction of a 20 km long boundary wall to protect the Southern Ridge has been initiated by the Irrigation and Flood Control Department (IFCD), GNCTD on 25.01.2024. A plan was also prepared to construct/repair a boundary wall of 3.54 km to protect the Central Ridge forest.
- b. The Committee advised the DoFW, GNCTD that the construction of boundary walls and eco-restoration of the evicted areas are of utmost importance. Hence, it should be executed on priority.
- c. The Committee was also apprised of the budgetary constraints /limitations faced by the DoFW, GNCTD in the BE 2024-25 of the Government of NCT of Delhi. Accordingly, the Committee recommended that the DoFW, GNCTD may take up the matter with the Chief Secretary, GNCTD to resolve the issue so that progress of the construction of boundary walls and ecorestoration of the evicted areas are not hampered. [Action: DoFW, GNCTD]

## Agenda 6: Status of cases where stays of proceedings were awarded by various Hon'ble Courts.

 a. The Department of Forest and Wildlife, GNCTD submitted the following status in respect of litigation pending before various Hon'ble Courts;

Division	No. of cases disposed the last meeting)	of (since where proceedings are still under stay
South Forest Division, NCT, Delhi	2 cases	118 cases
West Forest Division, NCT Delhi	-	9 cases

b. The Committee advised that the DoFW, GNCTD should pursue the cases diligently in different courts and put in efforts to get the stays of proceedings vacated expeditiously. [Action by: DoFW, GNCTD]

Agenda 7: Status of preparation of Working Plans for the Forest Divisions in NCT of Delhi.

a. The DoFW, GNCTD informed that the preparation of working plans for all the four Divisions of NCT Delhi by the FRI was initiated on 30<sup>th</sup> June 2021. As of now, Part I of the working plans was completed, and Part II would get completed in a month.

A timeline as intimated by DoFW, GNCTD regarding the preparation of the working plans for the Forest Divisions in the NCT, Delhi is enclosed as **Annexure** – **E.** 

b. The Committee advised that the FRI and the DoFW, GNCTD should complete the preparation of working plans for the Forest Divisions in NCT Delhi in a time-bound manner. The timeline prepared should be intimated to the Committee in the next meeting. [Action: FRI & DoFW, GNCTD]

The meeting ended with a vote of thanks to the Chair and the participants.

A Jabeoto 24/05/2027 (Jabestin A., IFS) Dy. Conservator of Forests (P&M)

F.No. F1(2497)/Legal/HQ/20-21/ Pt3 .05.2024

Dated:

To,

 PS to Addl. Director General of Forests (FC), MoEF&CC, GOI, Indira Paryavaran Bhawana, Jorbagh Road, New Delhi-110003.

PS to Director General, Forest Survey of India, Kaulagarh Road, P.O, IPE Dehradun-248195.

3. PS to Commissioner of Police, Office of the Commissioner of Police, Delhi, Police Headquarters, Jai Singh Road, New Delhi 110001.

 PS to Vice Chairman DDA, B Block, 1St Floor, Vikas Sadan, New Delhi-110073.

5. PS to Additional Chief Secretary (Revenue) /Divisional Commissioner, 5-Sham Nath Marg, Prema Kunj, Civil Lines, Delhi, 110054

- 6. PS to Principal Secretary (E&F), Govt. of NCT of Delhi, C-Wing, Delhi
- 7. PS to APCCF/HoD, Department of Forests and Wildlife, Govt. of NCT of Delhi.
- 8. The Head, Silviculture and Forest Management Division, Forest Research Institute, Dehradoon-248006.
- 9. The Deputy Commissioner (South), South Delhi, M.B. Road, Saket, New Delhi-110068.
- 10. The Deputy Commissioner (New Delhi), New Delhi, District Magistrate Office New Delhi, 12/1, Jam Nagar House, Sahajahan Road, New Delhi 110011.
- 11. The Deputy Commissioner (South-East), Old Gargi College Building, Lajpat Nagar-IV New Delhi -110002.
- 12. The Deputy Commissioner (South-West), 1286, Old Delhi Gurgaon Rd, Kapas Hera Extension, Kapas Hera Estate, New Delhi, Delhi 110037.
- 13. The DCF (P&M/South/West/Central), Department of Forests and Wildlife, Govt. of NCT of Delhi.
- 14. Chief Engineer (I&FC), Zone-1 & Zone II, L.M. Bund Office Complex, Shastri Nagar, Delhi 110031.
- 15. Forest Settlement Officer/ ADM (South/South West/HQ), GNCTD, M.B. Road, Saket, New Delhi-110068.
- 16. Director (Admin/ Head of Office/ Law/ Rehabilitation/ Land/ Board/ BVK/ CS/ SUR/ Allotment), Delhi Urban Shelter Improvement Board, Punarwas Bhawan, I.P. Estate, New Delhi-110002

#### Copy for information to:

- 1. PS to Director General Forest, MoEF&CC, Jal Wing, 4h Floor, MoEF&CC, Indira Paryavaran Bhawana, Jorbagh Road, New Delhi- 110003.
- 2. PPS to Chief Secretary, Delhi Secretariat, IP Estate, New Delhi.

24 05 2024

Dy. Conservator of Forests (P&M)

# DEPARTMENT OF FORESTS & WILDLIFE GOVERNMENT OF NCT OF DELHI A-BLOCK, 2<sup>ND</sup> FLOOR, VIKAS BHAWANI.P.ESTATE, NEW DELHI-110002

Time:03:00 PM

Date: 01. 05.2024

## $\underline{10^{th}}$ MEETING OF OVERSIGHT COMMITTEE UNDER CHAIRMANSHIP OF DGF &SS, MOEFCC ON 01.05.2024 AT 3:00PM

#### ATTENDANCE SHEET

S. No.	Name	Department & Designation	Mobile No.	
1.	S.K. Meena	DDA, Dy. Director (Horticulture)	9560449995	
2.	Vijendra Kumar	ADM DDA	9718401305	
3.	Suneesh Buxy	APCCF	9868948253	
4.	Saurabh Sharma	CF, GNCTD	9311810076	
5.	Jabestin A.	DCF(HQ), DoFW, GNCTD	9531937669	
6.	Vipul Pandey	DCF(S)	9971566106	
7.	Anoop Thakur	Director Land Management-I	9873634545	
8.	Ashok Vishnoi	Addl. DCP South	8750870803	
9.	Raveendra Kumar	SE(I&FC)	995886517	
10.	Jitendra Kr.	SE(I&FC)	9958870957	
11.	Vivek Chauhan	EE CD(V)	9958890105	
12.	V.M. Pandey	AE	7007145862	

 $\label{lem:annexure-B} \label{lem:annexure-B} The details of ridge forest land made free from encroachment:$ 

SL. No.	Village	Divisio n	in the second se	Total encroachment removed from 2019 till date (in ha.)	Encroachment removed from forest area since 9 <sup>th</sup> meeting of Oversight Committee held on 13.03.2024	Encroachment left
1	Aaya Nagar	South	14.5	1.731	0.241	12.9
2	Chhattarpur	South	21.3	0.283	0	20.917
3	Nebsarai	South	22.29	8.2	0	14.28
4	Sahoorpur	South	20.07	4.51	0	15.41
5	Devli	South	38.16	0.004	0	37.866
6	Asola	South	56.91	18.74	4.45	38.17
7	Bhatti	South	40.27	1.77	0	38.19
8	Maidangarhi	South	6.67	2.85	0	3.77
9	Saidulajab	South	9.2	0.41	0	8.72
10	Satbari	South	15.3	5.02	0	10.19
11	Jaunapur	South	24.2	12.7	0	11.66
12	Deramandi	South	33.6	20.75	0	12.66
13	Tughlakaba d	South	33.9	2.5	0.4	31.62
14	Pulpehladpu r	South	20.7	0.42	0	20.17
15	Rajokri	West	18.05	3.87	0	14.04
16	Rangpuri	West	20.7	6.323	0.253	14.257

17	Mahipalpur	West	1.4	0	0	1.43
18	Ghitorni	West	1.39	1.29	0	1.39
	Total		398.61	91.118	5.34	308.552

#### Annexure-C

#### Status of notification under section 20

Southern Phase 1	· All the khasras satisfying following conditions were identified in the firs
Ridge	phase:
	· Free from encroachment;
	No pending Tattima proceedings; and
	<ul> <li>No pending litigation before Courts, Forest Settlement Officer (FSO) and Appellate Authority</li> </ul>
	Phase-I constitute approximately 3630.04 ha & 58.4% area of Southern Ridge
	<ul> <li>Final notifications under section 20 in respect of 2 villages have been issued under Phase-I comprising a total area of 96.16 ha</li> </ul>
	Current status: Additional area of 3526.98 ha in 13 villages has been concurred by Law and Revenue Departments and has been submitted for approval of the Hon'ble Lt. Governor on 12.12.2023. The file is currently with DC, South.
Phase 2	<ul> <li>Those khasras have been identified where there are encroachment, but no litigations are pending before FSO and Appellate Authority.</li> </ul>
	· Those khasras where Tattima proceedings are not required/pending.
	Those Khasras which were left during phase 1 due to certain reasons are taken up in phase II.
	Khasras in Phase-II constitute approximately 1594.52 ha & 25.71% area of Southern Ridge
	Current status: File is being prepared.

Phase 3	<ul> <li>All the khasras where rights and concessions are yet to be settled by FSO and Appellate Authority</li> </ul>
	Those khasras where Tattima proceedings are yet to be completed by Revenue Department, will be taken up for notifications after the completion of all required action by FSO and Revenue Department in due course of time. Khasras in Phase-III constitute approximately 982.34 ha & 15.8% area of Southern Ridge.

Name of Ridge	Area proposed for notification	Status of Notification
Norther n Ridge		
Phase I	123.57	Phase I final notification of Northern Ridge (All the khasras satisfying certain conditions i.e., Free from encroachment; No pending Tattima proceedings; and No pending litigation before Courts, Forest Settlement Officer (FSO) and Appellate Authority) was submitted for concurrence of Revenue Department over draft notification on 14.12.2023 for 123.57 Ha. of Northern Ridge.  The file was returned by the Revenue Department raising query regarding khasra numbers proposed in the draft final notification while preliminary notification under section 4 of IFA, 1927 was as per boundary details, stating that this might raise disputes in respect of
		demarcation.  File is being prepared for resubmission.
Phase II	2.22	Phase II- Final notification of Northern Ridge (where there are encroachments have been identified where no litigations are pending before FSO and Appellate Authority, Khasras which were left during phase 1 due to certain reasons and Khasras for which Tattima proceedings are not required) for approximately 7.057 Ha.
		The proposal is being prepared and shall be submitted when the proposal of Phase-I is resubmitted.

Name of Ridge	Total Area (Ha)	Area Proposed for Notification (Ha)	Status
South Central Ridge	626	626	<ul> <li>File submitted to DDA &amp; Revenue Department for comments/ concurrence over draft notification on 14.12.2023.</li> <li>File was returned by DDA on 04.01.2024 mentioning extracts of the file has been taken and further necessary action will be taken accordingly.</li> <li>File was returned by Revenue Department on 15.01.2024 mentioning no case pertaining to villages of South Central Ridge i.e., Lado Sarai, Masoodpur, Mehrauli, Ladha Sarai, Katwaria Sarai, Ber Sarai and Adhchini is pending at the court of FSO/ADM(South).</li> <li>Further has informed that these villages have been urbanized and under the ownership of DDA. Therefore requested to take up this matter with DDA.</li> <li>Further Revenue Department has raised a query regarding khasra numbers of the villages in the South Central Ridge as notification dated 1994 does not mention khasra details.</li> <li>In this regard it is to mention that the proposal for notification been prepared based on khasra available with GSDL and boundary description as mentioned in notification Notification dated 24.05.1994.</li> <li>File is being prepared for resubmission.</li> </ul>

Name of Ridge	Total Area (Ha)	Status
Central Ridge	864	<ol> <li>In this regard, 13 meetings have been conducted till date on following dates 23.01.2024 29.01.2024, 02.02.2024, 09.02.2024, 16.02.2024, 23.02.2024, 01.03.2024, 07.03.2024, 18.03.2024, 20.03.2024, 01.04.2024, 05.04.2024 &amp; 16.04.2024 were held under the chairmanship of Chief Secretary, GNCTD regarding Final Notification of Reserve Forests under Section-20,IFA, 1927.</li> </ol>
		2. <b>DGPS Survey of Central Ridge is completed</b> and <b>a list is prepared of 83 institutions</b> present in/on the periphery of Central Ridge. Out of 83 institutions, 52 institutions were found on ground and 30 were not found on ground.
		<ol> <li>Further land records of allotted institutes on ground are being retrieved by L&amp;DO for analysis in case of excess area occupied by each institution.</li> </ol>
		4. Draft Notification for section 20 is under process.

Total Name of Ridge Area		notification	Status of Notification
		Phase 1	
Nanak Pura Ridge	7 Ha	8.36 На	<ul> <li>File with draft notification submitted on 14.12.2023 for comments/ concurrence of DDA &amp; Revenue Department.</li> <li>File was returned by DDA on 04.01.2024 mentioning the extracts of the file has been taken and further necessary action will be taken accordingly.</li> <li>File was returned by Revenue Department on 09.01.2024 informing a meeting was conducted on 03.01.2024 with all concerned land owning agencies (DDA, Revenue &amp; Cantonment Board, Defense State Office) including RO (West Forest Division).</li> <li>It was decided that DoFW may issue preliminary notification under Section-4 of IFA, 1927 by khasra no. and inviting claims and objections thereafter before issuing notification under section 20 of IFA, 1927.</li> <li>However, the proposal for notification has been prepared based on khasra available with GSDL and boundary description as mentioned in notification Notification dated 19.03.1996.</li> <li>File is being prepared for resubmission.</li> </ul>

ANNEXURE-D

## Status of Tattima proceedings

SL. No.	Village	No. of Khasras for which Tatimma is to be Done	Tatimma Process completed	Tatimma Process Initiated
1	Asola	15	4*	12
2	Ayanagar	35	0	20
3	Bhatti	41	12	31
4	Chattarpur	4	0	4
5	Devli	12	0	8
6	Dera Mandi	24	0	8
7	Maidangarhi	13	0	4
8	Nebsarai	3	0	2
9	Jonapur	25	0	6
10	Rajpur Khurd	3	0	0
11	Saidulajaib	3	0	0
12	Sahoorpur	2	0	2
13	Satbari	3	0	2
14	Tughlakabad	24	0	24
15	Pul Pehladpur	1	0	1
16	Ghitorni	1	. 1	0
17	Rajokri	5	0	5
18	Rangpuri	25	0	24

#### ANNEXURE-E

#### Status of Working Plan

Date	Status
30.06.2021	FRI, Dehradun was intimated about acceptance of their proposal for preparation of Working Plan
09.08.2021	First instalment of 20% payment (15.6 Lakh) was released
04.04.2022	Team of FRI arrives in Delhi for first field survey
29.06.2022	FRI informs about completion of field survey and requested for supply of additional information. Information has been already provided to FRI as per their request.
29.09.2022	Second Installment of 39.00 lakh has been approved
17.11.2023	Draft Preliminary Working Plan Report (PWPR) has been received from FRI. After that a meeting to discuss the PWPR was held on 28.03.2023 at FRI with CWLW. A survey for collection of various data for preparation of the working plan is currently underway by the team of FRI, Dehradun.
Present status	Part 1 of working plan is completed by FRI and part 2 is under process.

#### DEPARTMENT OF FORESTS & WILDLIFE GOVERNMENT OF NCT OF DELHI A-BLOCK, 2<sup>ND</sup> FLOOR, VIKAS BHAWAN I.P.ESTATE, NEW DELHI-110002

F.No. F1(2497)/Legal/HQ/20-21/Pt3 | 2575-92

Dated: \9.07.2024

MINUTES OF THE 11TH MEETING OF OVERSIGHT COMMITTEE HELD ON 18.07.2024 AT 1200 HOURS CONSTITUTED IN COMPLIANCE WITH THE ORDER OF HON'BLE NGT (PRINCIPAL BENCH), NEW DELHI

The 11th Meeting of the Oversight Committee constituted by the Hon'ble NGT, New Delhi in the matter OA No. 58 of 2013 (Sonya Ghosh vs. GNCTD) was convened on 18.07.2024 at 1200 hours in the Krishna Conference Room, MoEFCC, New Delhi.

A meeting notice dated 15.07.2024 in this regard was issued by the Nodal Agency i.e., PCCF, Delhi for necessary coordination and compliance of the orders passed by the Hon'ble NGT, New Delhi.

However, it was found that the members of the Committee viz. Principal Secretary / Secretary (Revenue), Govt. of NCT of Delhi, Director General, Forest Survey of India, Dehradun, Deputy Commissioner (South), Delhi Deputy Commissioner (South-West), Delhi, Deputy Commissioner (New Delhi), Delhi, and the Deputy Commissioner (South East), Delhi were not present in the meeting. Also, their representatives were not present in the meeting. Further, no intimation on reasons for non-attending the meeting was placed in the meeting.

Accordingly, APCCF Delhi was requested to bring to the notice of the Chief Secretary, Govt. of NCT of Delhi about the facts stated above. Further, APCCF may request through the Chief Secretary for the presence of either the members or their representatives in the meeting in view of the importance of the subject.

As several members were not present in the meeting, it was decided that the meeting shall be held on 29.07.2024 at 10:00 AM in the Krishna Conference Room, MoEFCC, New Delhi.

The APCCF, Delhi Government is accordingly requested to issue the meeting notice and coordinate for the presence of all members in the meeting.

[Action : APCCF, GNCT Delhi]

This issues with the approval of the Competent Authority.

(Jabestin A., IFS)

Dv. Conservator of Forests (P&M)

F.No. F1(2497)/Legal/HQ/20-21/Pt3/2575-92 To. Dated: 19.07.2024

- 1. Director General, Forest Survey of India, Kaulagarh Road, P.O, IPE Dehradun-248195.
- 2. Commissioner of Police, Office of the Commissioner of Police, Delhi, Police Headquarters, Jai Singh Road, New Delhi 110001.
- 3. Vice Chairman DDA, B Block, 1St Floor, Vikas Sadan, New Delhi-110073.
- 4. Additional Chief Secretary (Revenue) /Divisional Commissioner, 5- Sham Nath Marg, Prema Kunj, Civil Lines, Delhi , 110054
- 5. Principal Secretary (E&F), Govt. of NCT of Delhi, C-Wing, Delhi Secretariat.
- 6. APCCF & HoD, Department of Forests and Wildlife, Govt. of NCT of Delhi.
- 7. CCF (A), Department of Forests and Wildlife, Govt. of NCT of Delhi
- 8. The Head, Silviculture and Forest Management Division, Forest Research Institute, Dehradoon-248006.
- 9. Deputy Commissioner (South), South Delhi, M.B. Road, Saket, New Delhi-110068.
- 10. Deputy Commissioner (New Delhi), New-Delhi, District Magistrate Office New Delhi, 12/1, Jam Nagar House, Sahajahan Road, New Delhi 110011.
- 11. Deputy Commissioner (South-East), Old Gargi College Building, Lajpat Nagar-IV New Delhi -110024.
- 12. Chief Engineer (I&FC), Zone-1 & Zone II, L.M. Bund Office Complex, Shastri Nagar, Delhi 110031.
- 13. Forest Settlement Officer/ ADM(South/South West/HQ), GNCTD, M.B. Road, Saket, New Delhi-110068.
- 14. Director (Admin/ Head of Office/ Law/ Rehabiliation/ Land/ Board/ BVK/ CS/ SUR/ Allotment), Delhi Urban Shelter Improvement Board, Punarwas Bhawan, I.P. Estate, New Delhi-110002
- 15. DCF (P&M/South/West/Central), Department of Forests and Wildlife, Govt. of NCT of Delhi.

#### Copy for information to:

- 1. PS to Director General Forest, MoEF&CC, Jal Wing, 4th Floor, MoEF&CC, Indira Paryavaran Bhawana, Jorbagh Road, New Delhi-110003.
- 2. PS to Addl. Director General of Forests (FC), MoEF&CC, GOI, Jal Wing, 5th Floor, MoEF&CC, Indira Paryavaran Bhawana, Jorbagh Road, New Delhi-110003.
- 3. PPS to Chief Secretary, Delhi Secretariat, IP Estate, IP Estate, New Delhi.

(Jabestin A., IFS) Dy. Conservator of Forests (P&M) F.No.1(2497)/Legal/HQ/20-21/Pt3/ 3909 - 26 DEPARTMENT OF FORESTS & WILDLIFE GOVERNMENT OF NCT OF DELHI A-BLOCK, 2ND FLOOR, VIKAS BHAWAN I.P.ESTATE, NEW DELHI-110002

Dated the 28rd August, 2024

Minutes of the XII Meeting of the Oversight Committee constituted in compliance with the order of Hon'ble NGT (Principal Bench), New Delhi held on 29.07.2024 at 10:00 hrs in the Indira Paryavaran Bhavan, Jorbagh, New Delhi.

The XII meeting of the Oversight Committee constituted by the Hon'ble NGT, New Delhi in the matter O.A. No. 58/2013 titled (Sonya Ghosh Vs. Govt. of NCT of Delhi) was convened on 29.07.2024 at 10:00 hrs under the Chairmanship of the Director General of Forests & Special Secretary, MoEF&CC, Govt. of India. The list of participants is attached as Annexure- A.

At the outset, the DGF&SS, MoEFCC welcomed all the participants in the meeting. Thereafter, a brief presentation on the present status of various agenda items was given by the Department of Forests and Wildlife (DFWL), Government of NCT of Delhi (GNCTD). After detailed deliberations, the following decisions/recommendations were arrived at by the committee:

# Agenda 1: Status of encroachment removal from the forest land in the NCT of Delhi.

- a. The details of ridge forest land made free from encroachments as provided in Annexure-B were placed before the Committee. The committee noted that there was no significant progress in the eviction of encroachments since the last report submitted by the GNCTD before the Oversight Committee on 13.03.2024.
- b. The Committee recommended that the District Task Force (DTF) of the concerned District should hold fortnightly meetings to review and execute encroachment removal plans in respect of the Ridge

Reserve Forests immediately.

c. The Committee was informed as per Annexure-C about the current status of notification of forest land under Section 20 of the Indian Forest Act, 1927. The Committee was also appraised by the DM (South) that the villages falling in the final Notification of the Southern Ridge Forests were urbanized, and the urbanized villages transferred to the purview of the DDA for further necessary action.

d. However, it was emphasized that the responsibility for protecting the ridge lies with the respective land-owning agencies under whose jurisdiction the ridge falls. The Delhi Forest Department should ensure that no violation of any provision under the Indian Forest Act (IFA) 1927 or the Van (Sanrakshan Evam Samvardhan) Adhiniyam 1980 takes place in the forests irrespective of

ownership.

e. It was recommended that a high-level meeting as decided earlier be convened with the VC, DDA along with officials of Land Management, DG, CPWD regarding formulation and implementation of suitable strategies to avoid violation of the Indian Forest Act, 1927 and the Van (Sanrakshan Evam Samvardhan) Adhiniyam, 1980 in the forest areas.

[ Action: DFWL/ Revenue Department, GNCTD/

All landowning agencies]

Agenda 2: Status of construction of boundary wall to protect the ridge forests in Delhi.

The Committee was apprised of the budgetary constraints/ limitations faced by DoFW, GNCTD in gaining progress with the construction of a boundary wall to protect the ridge forests.

Accordingly, the Committee recommended that the Department of Forests & Wildlife(DFWL), GNCTD must take up the matter related to the shortage of funds at the level of the Chief Secretary, GNCTD for necessary financial assistance for the construction of a boundary wall for the protection of the ridge forests in Delhi.

[ Action: DFWL, GNCTD]

#### Agenda 3: Status of preparation of Working Plans for the Forest Divisions in NCT of Delhi.

a. The DoFW, GNCTD informed that the preparation of working plans for all four Divisions of NCT Delhi by the FRI was initiated on 30th June 2021. As of now, Part I of the working plans was completed, and Part II would be completed in a month. A timeline as intimated by DoFW, GNCTD regarding the preparation of the working plans for the Forest Divisions in the NCT, Delhi is enclosed

b. However, the Committee advised that the FRI, Dehra Dun, and the DoFW, GNCTD should complete the preparation of working plans (including their approval by Central Government) for the Forest Divisions in NCT

Delhi immediately, if possible, in six months.

[Action: FRI &DoFW, GNCTD]

After detailed discussions, the following recommendations were made in the meeting;

- i. The Delhi Forest Department should take the lead for sensitizing the user agencies including government departments regarding the provisions of the Van (Sanrakshan Evam Samvardhan) Adhiniyam, 1980 regarding the use of forest land for non-forestry purposes.
- ii. Necessary actions should be taken by the Delhi Forest Department immediately as per applicable Acts/Rules/Guidelines for any violation of the Van (Sanrakshan Evam Samvardhan) Adhiniyam 1980 or Indian Forest Act.
- iii. Status on existing violations of the Van (Sanrakshan Evam Samvardhan) Adhiniyam 1980 should be submitted immediately to the Regional Office of the Ministry (MoEF&CC) for taking further necessary actions.
- iv. The monthly meeting of the Oversight Committee to be timely convened by the DFWL, GNCTD as per the directions of the Hon'ble Tribunal.
- v. The Member Secretary of the Oversight Committee to ensure that the minutes of the meeting are submitted

within three working days after the meeting and members of the Committee are intimated about the meetings in time so that a full-fledged meeting of the committee can be held to carry out the task assigned by the Hon'ble Tribunal to the Committee.

The meeting ended with a vote of thanks to the Chair and all the participants.

(Jabestin A, IFS)
Dy. Conservator of Forests (P&M)

F.No.1(2497)/Legal/HQ/20-21/Pt3 3909 - 26

Dated: 28.8.24

To,

- PS to Addl. Director General of Forests (FC), MoEF&CC, GOI, Indira Paryavaran Bhawana, Jorbagh Road, NewDelhi-110003.
- PS to Director General, Forest Survey of India, Kaulagarh Road, P.O, IPE Dehradun-248195.
- 3. PS to Commissioner of Police, Office of the Commissioner of Police, Delhi Police Headquarters, Jai Singh Road, New Delhi-110001.
- 4. PS to Vice Chairman DDA, B-Block, 1St Floor, Vikas Sadan, New Delhi-110073.
- PS to Additional Chief Secretary (Revenue)/ Divisional Commissioner, 5-Sham Nath Marg, Prema Kunj, Civil Lines, Delhi, 110054.
- PS to Principal Secretary (E&F), Govt. of NCTof Delhi, C-Wing, Delhi Secretariat, New Delhi - 110002.
- PS to APCCF/HoD, Department of Forests and Wildlife, Govt. of NCT of Delhi.
- 8. The Head, Silviculture and Forest Management Division,

- Forest Research Institute, Dehradun-248006.
- The Deputy Commissioner (South), South Delhi, M.B.Road, Saket, New Delhi-110068.
- 10. The Deputy Commissioner (New Delhi), New Delhi, District Magistrate Office New Delhi, 12/1, Jam Nagar House, Sahajahan Road, New Delhi-110011.

11. The Deputy Commissioner (South-East), Old Gargi College Building, Lajpat Nagar- IV, New Delhi-110024.

- 12. The Deputy Commissioner (South-West), 1286, Old Delhi Gurgaon Rd, Kapashera Extension, Kapashera Estate, New Delhi, Delhi 110037.
- 13. The DCF (P&M/South/West/Central), Department of Forests and Wildlife, Govt. of NCT of Delhi.
- 14. Chief Engineer (I&FC), Zone-1 & Zone II, L.M. Bund Office Complex, Shastri Nagar, Delhi 110031.
- 15. Forest Settlement Officer/ ADM (South/South West/HQ), GNCTD, M.B. Road, Saket, New Delhi-110068.
- 16. Director (Admin/ Head of Office/ Law/ Rehabilitation/ Land/ Board/ BVK/ CS/SUR/Allotment), Delhi Urban Shelter Improvement Board, Punarwas Bhawan, I.P. Estate, New Delhi-110002.

### Copy for information to:

- PS to Director General Forest, MoEF&CC, Jal Wing, 4thFloor, MoEF&CC, Indira Paryavaran Bhawan, Jorbagh Road, New Delhi-110003.
- PPS to Chief Secretary, Delhi Secretariat, IP Estate, New Delhi- 110002.

#### Annexure- A

# DEPARTMENT OF FORESTS & WILDLIFE GOVERNMENT OF NCT OF DELHI A-BLOCK, 2<sup>ND</sup> FLOOR, VIKAS BHAWANI.P.ESTATE, NEW DELHI-110002

Time:10:00 AM 07.2024 Date: 29.

# 12th MEETING OF OVERSIGHT COMMITTEE UNDER CHAIRMANSHIP OF DGF &SS, MOEFCC ON 29.07.2024 AT 10:00AM

#### **ATTENDANCE SHEET**

S. No.	Name	Department & Designation	Mobile No.
1.	Rajesh S.	MOEFCC, IGF (FPD)	9968534165
2.	Vinod Kumar	MOEFCC, ACF (FPD)	8178531280
3.	Vijendra Kumar	ADM DDA	9718401305
4.	Suneesh Buxy	APCCF, DoFW, GNCTD	9868948253
5.	Saurabh Sharma	CF, DoFW, GNCTD	9311810076
6.	Vipul Pandey	DCF(S), DoFW, GNCTD	9971566106
7.	Anamika	DCF (Central) DoFW, GNCTD	8130979292
8.	Mandeep Mittal	DCF (West), DoFW, GNCTD	9891403625
9.	Balram Meena	Revenue, GNCTD ADM (SW)	9560304176
10.	M. Chaitanya Prasad	DM (SOUTH)	7005636466

Rameshwar Dayal	Dir Horticulture DDA	9599923772
S.K. Meena	Dy. Director (Horticulture)	9560449990
Ajay Kadian	Director LM, DDA	9999280848
S.K. Singh	FSI, Dy. Director	9897297712
Reena Toppo	SDM (Vasant Vihar) DC (New Delhi)	9810838088
J.B. Kapil	SDM (Kalkaji)	9811099544
Mohan Lal	SO (NGT), Revenue Department	9968074903
Achin Garg	A DCP/South District, Delhi Police	9818099067
	S.K. Meena Ajay Kadian S.K. Singh Reena Toppo  J.B. Kapil  Mohan Lal	S.K. Meena  DDA  S.K. Meena  Dy. Director (Horticulture)  Ajay Kadian  Director LM, DDA  S.K. Singh  FSI, Dy. Director  Reena Toppo  SDM (Vasant Vihar) DC (New Delhi)  J.B. Kapil  SDM (Kalkaji)  Mohan Lal  SO (NGT), Revenue Department

188

SL. No.	Village	Total encroac hment identifi ed as on 05.0 4.2019 (ha)		[] [ [ [ [ [ ] ] [ ] ] [ [ ] [ ] [ ] [	Encroachme nt removed fr om 01.05.202 4(in ha) to till date	Division
1	Aaya Naga r	14.5	12.9	1.731	0	South
2	Chhattarpu r	21.3	20.917	0.283	0	South
3	Nebsarai	22.29	14.28	8.2	0	South
4	Sahoorpur	20.07	15.41	4.51	0	South
5	Devli	38.16	37.866	0.004	0	South
6	Asola	56.91	38.17	18.74	0	South
7	Bhatti	40.27	38.19	1.77	0	South
8	Maidangar hi	6.67	3.77	2.85	0	South
9	Saidulajab	9.2	8.72	0.41	0	South
10	Satbari	15.3	10.19	5.02	0	South
11	Jaunapur	24.2	11.66	12.7	0	South
12	Deramandi	33.6	12.66	20.75	0	South
13	Tughlakab ad	33.9	31.62	2.5	0	South
14	Pulpehladp ur	20.7	20.17	0.42	0	South
15	Rajokri	18.05	14.04	3.87	0	West
16	Rangpuri	20.7	14.257	6.323	0	West
17	Mahipalpur	1.4	1.43	0	0	West
18	Ghitorni	1.39	1.39	1.29	0	West
	Total	398.61	308.552	91.118	0	

Annexure C

Status of notification under section 20 of the Indian Forest Act, 1927.

## Southern Ridge

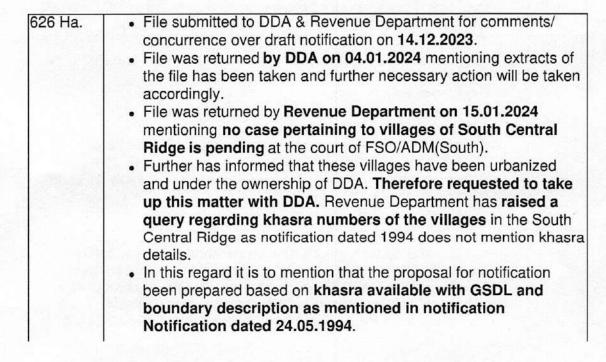
Phase 1	All the khasras meeting the following criteria were identified in the     first phase from a passage ment, with no panding Tatting
	first phase: free from encroachment, with no pending Tattima proceedings, and no pending litigation before Courts, Forest
	Settlement Officer (FSO), or Appellate Authority.  • Phase-I constitute approximately 3630.04 ha & 58.4% area of Southern Ridge
	<ul> <li>Final notifications under section 20 in respect of 2 villages have been issued under Phase-I comprising a total area of 96.16 ha. Additional area of 3526.98 ha in 13 villages is proposed for notification.</li> </ul>
	Law Department: Draft notification vetted by Law Department on 14.12.2023.
	Hon'ble Minister (Revenue): Directed on 08.01.2024 to verify compliance with legal provisions (sections 5-18 of IFA, 1927) such as proclamation by FSO, inquiry by FSO, orders on claims, appeal etc before recommending for decision.
	<ul> <li>District Magistrate (South): Provided list of pending cases at FSO/ADM (South district) for excluding khasras from draft notification.</li> </ul>
	<ul> <li>Sought clarification on inclusion of Kh No 1593 in Asola Village.</li> <li>It is mentioned that the Gaon Sabha lands were allotted by Director Panchayat to other departments and the same have been claimed</li> </ul>
	by the Forest Department on the basis of STF report, which were not notified u/s 4 of IFA 1927. It is also mentioned that 13 villages mentioned in the draft notification have been urbanized, and may further be taken up with DDA for further necessary action.
	District Magistrate (SW): Confirmed no pending settlement cases for listed villages on 29.05.2024, recommending notification under section 20 of IFA, 1927, for reserve forests.
	<ul> <li>ACS (Revenue)/Div. Commissioner: Advised Forest Department to consider district inputs before proceeding, noted on 03.06.2024.</li> <li>Current status: File is being prepared for resubmission.</li> </ul>
Phase 2	<ul> <li>Those khasras have been identified where there are encroachment but no litigations are pending before FSO and Appellate Authority.</li> <li>Those khasras where Tattima proceedings are not required/pending.</li> </ul>
	<ul> <li>Those Khasras which were left during phase 1 due to certain reasons are taken up in phase II.</li> <li>Khasras in Phase-II constitute approximately 1594.52 ha &amp;</li> </ul>
	<ul> <li>25.71% area of Southern Ridge</li> <li>Current status: File submitted to DCF(South) to comply with comments of HQ.</li> </ul>
Phase 3	All the khasras where rights and concessions are yet to be settled by FSO and Appellate Authority. Those khasras where Tattima proceedings are yet to be completed by Revenue Department, will be taken up for notifications after the completion of all required action by FSO and Revenue Department in due course of time. Khasras in Phase-III constitute approximately 982.34 ha &

15.8% area of Southern Ridge.

#### Northern Ridge

<u>Phase I</u> 123.57 Ha.	pending Tattima proceedings; and No pending litigation before Courts, Forest Settlement Officer (FSO) and Appellate Authority) was submitted for concurrence of Revenue Department over draft notification on 14.12.2023 for 123.57 Ha. of Northern Ridge.  • The file was returned by the Revenue Department raising query regarding khasra numbers proposed in the draft final notification while preliminary notification under section 4 of IFA, 1927 was as per boundary details, stating that this might raise disputes in respect of demarcation.  File is being prepared for resubmission.
Phase II-	<ul> <li>Final notification of Northern Ridge (where there are encroachments have been identified where no litigations are pending before FSO and Appellate Authority, Khasras which were left during phase 1 due to certain reasons and Khasras for which Tattima proceedings are not required) for approximately 7.057 Ha.</li> <li>The proposal is being prepared and shall be submitted when the proposal of Phase-I is resubmitted.</li> </ul>

#### **South Central Ridge**



 The file is being submitted to the Principal Secretary (E&F) to seek personal attention and send a DO letter to DDA for requesting a demarcation report along with khasra details.

#### **Central Ridge**

<ul> <li>DGPS Survey of Central Ridge is completed and a list is prepared of 83 institutions present in/on the periphery of Central Ridge.</li> </ul>
<ul> <li>File for notification of reserve forest under section 20 of IFA, 1927 was submitted for approval of competent authority on 13.05.2024.</li> </ul>

#### Nanak Pura Ridge

8.36 Ha.	<ul> <li>File with draft notification was returned by DDA on 04.01.2024 mentioning the extracts of the file has been taken and further necessary action will be taken accordingly.</li> <li>File was returned by Revenue Department on 09.01.2024 stating that DoFW may issue preliminary notification under Section-4 of IFA, 1927 by khasra no. and inviting claims and objections thereafter before issuing notification under section 20 of IFA, 1927.</li> <li>However, it is clarified that the proposal for notification has been prepared based on khasra available with GSDL and boundary description as mentioned in notification dated 19.03.1996. Any individual/organization having legitimate rights in the Nanakpura Ridge should have gone to the FSO for Settlement of their claim. No new claims can be accepted as 28 years have already passed since the Notification of the said area as Reserved Forest under Section-4 of Indian Forest Act 1927.A letter dated 30.04.2024 has</li> </ul>

Annexure-D

Status of Working Plan preparation.

Date	Status
30.06.2021	FRI, Dehradun was intimated about acceptance of their proposal for preparation of Working Plan
09.08.2021	First instalment of 20% payment (15.6 Lakh) was released
04.04.2022	Team of FRI arrives in Delhi for first field survey
29.06.2022	FRI informs about completion of field survey and requested for supply of additional information. Information has been already provided to FRI as per their request.
29.09.2022	Second Installment of 39.00 lakh has been approved
17.11.2023 Draft Preliminary Working Plan Report (PWPR) has bee received from FRI. After that a meeting to discuss the Pwas held on 28.03.2023 at FRI with CWLW. A survey for collection of various data for preparation of the working currently underway by the team of FRI, Dehradun.	
Present status	Part 1 of working plan is completed by FRI and part 2 is under process.

#### DEPARTMENT OF FORESTS & WILDLIFE GOVERNMENT OF NCT OF DELHI A-BLOCK, 2<sup>ND</sup> FLOOR, VIKAS BHAWAN I.P. ESTATE, NEW DELHI-110002

F.No.1(2497)/Legal/HQ/20-21/Pt3/ 5/23-40

Dated: 30.09. 2024.

Minutes of the XIII Meeting of the Oversight Committee constituted in compliance with the order of Hon'ble NGT (Principal Bench), New Delhi held on 06.09.2024 at 5:00 pm in the Indira Paryavaran Bhavan, Jorbagh, New Delhi.

The XIII meeting of the Oversight Committee constituted by the Hon'ble NGT, New Delhi in the matter O.A. No. 58/2013 titled (Sonya Ghosh Vs. Govt. of NCT of Delhi) was convened on 06.09.2024 at 5:00 pm under the Chairmanship of Director General of Forests & Special Secretary, MoEF&CC, Govt. of India. The list of participants is attached as **Annexure-A**.

At the outset, the DGF&SS welcomed all participants in the meeting. Thereafter, a brief presentation on the present status of various agenda items was given by the Department of Forests & Wildlife (DoFW), Government of NCT of Delhi (GNCTD). After detailed deliberations, the following recommendations were made by the Committee:

#### Agenda 1: Status of encroachment removal from the forest land in the NCT of Delhi.

- a. The details of the ridge forest land freed from encroachments, as provided in Annexure-B, were placed before the Committee. The Committee noted that there was no significant progress in the eviction of encroachments since the last report submitted by the GNCTD to the Oversight Committee on 29.07.2024. The Committee recommended that the concerned departments would take necessary actions to expedite the eviction process.
- b. The Committee recommended that the District Task Force (DTF) of the concerned District would hold fortnightly meetings to review and execute encroachment removal action plans for the Ridge Reserve Forests.
- c. The Committee was informed by the DCF (South) of the efforts taken by the NCT Forest Department since the last DTF meetings, chaired by the DM (South) and the DM (New Delhi) on 02.04.2024 and 01.08.2024, respectively. Several letters dated 17.05.2024, 03.07.2024, and 02.09.2024 were sent to the DM (South), and letters dated 13.08.2024 were sent to the SDM (Vasant Vihar) and the DM (South West), requesting the deputation of concerned officials from the Revenue Department to conduct the encroachment removal drive through the DTF.
- d. It was also reported that regular notices were issued to the encroachers and letters were sent requesting police protection for the eviction programmes.
- e. The Committee was informed, as provided in **Annexure C**, about the current status of notification of forest land under Section 20 of the Indian Forest Act, 1927. The Committee recommended to expedite the process for final notification for Ridge.

f. The Committee was apprised of the offenses reported in Buddha Jayanti Park. It was recommended in the meeting that the factual status of violations of any provision of the Indian Forest Act, 1927 or Van (Sanrakshan Evam Samvardhan) Adhiniyam 1980 or any other Acts and Rules related to forest and wildlife; and actions taken on violations or referred by the Department of Forest and Wildlife, Government of NCT of Delhi to the Regional Office (RO), MoEF&CC, Govt. of India, Lucknow for examination and initiating/taking further necessary actions in the matter.

(Action: DOFW, GNCTD and RO, Lucknow, MoEF&CC].

#### Agenda 2: Status of boundary wall construction to protect ridge forest land.

- a. The Committee was apprised that a plan was prepared to construct/repair a boundary wall of 3.54 km to protect the Central Ridge Forest & 20km stretchin Southern Ridge. However, due to budget constraints, the department is unable to take up any repair/construction of the boundary wall. [Action:DoFW, GNCTD]
- b. The Committee was also apprised of the budgetary constraints faced by the Department of Forests and Wildlife (DoFW), GNCTD, which affected progress in constructing the boundary wall to protect the ridge forests and conducting encroachment removal drives.
- c. Accordingly, the Committee reiterated its recommendation that the Department of Forests and Wildlife, GNCTD, take up the issue of fund shortage with the Chief Secretary, GNCTD, to secure the necessary financial assistance for the protection of the ridge. [Action:

DoFW, GNCTD]

## Agenda 3: Status of preparation of Working Plans for the Forest Divisions in NCT of Delhi.

- a. The DoFW, GNCTD informed that the preparation of working plans for all four Divisions of NCT Delhi by the FRI was initiated on 30<sup>th</sup> June 2021. As of now, Part I of the working plans has been completed, and Part II will be completed in a month. A timeline as intimated by DoFW, GNCTD regarding the preparation of the working plans for the Forest Divisions in the NCT, Delhi is enclosed as **Annexure D**.
- b. However, the Committee advised that the FRI, Dehradun and the DoFW, GNCTD should complete the preparation of working plans including their approval by the Central Government) for the Forest Divisions in NCT Delhi immediately. [Action: FRI & DoFW, GNCTD]

# After detailed discussions, the following recommendations were also ade in the meeting:

a. The status of existing violations of the Van (Sanrakshan Evam Samvardhan) Adhiniyam 1980 should be submitted immediately to the Regional Office of the Ministry of Environment, Forest and Climate Change (MoEF&CC) for further necessary actions.

- b. The Chairman desired that a research plan be developed by ICFRE to explore the adoption of more appropriate smart trees and smart forests for implementation in Delhi, with the goal of providing optimal ecosystem services for the NCT of Delhi.
- c. The action taken report of the 13th meeting should be submitted in the next meeting.

The meeting ended with a vote of thanks to the Chair and all theparticipants.

30 09 2024 (Jabestin A, IFS) Dy. Conservator of Forests (P&M)

F.No.1(2497)/Legal/HQ/20-21/Pt3 / 5/23 - 40

Dated: 30/09/24

To,

- PS to Addl. Director General of Forests (FC), MoEF&CC, GOI, Indira Paryavaran Bhawana, Jorbagh Road, NewDelhi-110003.
- PS to Director General, Forest Survey of India, Kaulagarh Road, P.O, IPE Dehradun-248195.
- 3. PS to Commissioner of Police, Office of the Commissioner of Police, Delhi Police Headquarters, Jai Singh Road, New Delhi-110001.
- 4. PS to Vice Chairman DDA, B-Block, 1st Floor, Vikas Sadan, New Delhi-110073.
- 5. PS to Additional Chief Secretary (Revenue)/ Divisional Commissioner, 5-Sham Nath Marg, Prema Kunj, Civil Lines, Delhi, 110054.
- 6. PS to Principal Secretary (E&F), Govt. of NCT of Delhi, C-Wing, Delhi Secretariat, New Delhi 110002.
- 7. PS to APCCF/HoD, Department of Forests and Wildlife, Govt. of NCT of Delhi.
- 8. The Head, Silviculture and Forest Management Division, Forest Research Institute, Dehradun-248006.
- The Deputy Commissioner (South), South Delhi, M.B. Road, Saket, New Delhi-110068.
- The Deputy Commissioner (New Delhi), New Delhi, District Magistrate Office New Delhi, 12/1, Jam Nagar House, Sahajahan Road, New Delhi-110011.
- 11. The Deputy Commissioner (South-East), Old Gargi College Building, Lajpat Nagar- IV, New Delhi-110024.
- 12. The Deputy Commissioner (South-West), 1286, Old Delhi Gurgaon Rd, Kapashera Extension, Kapashera Estate, New Delhi, Delhi 110037.

- 13. The DCF (P&M/South/West/Central), Department of Forests and Wildlife, Govt. of NCT of Delhi.
- 14. Chief Engineer (I&FC), Zone-1 & Zone II, L.M. Bund Office Complex, Shastri Nagar, Delhi

15. Forest Settlement Officer/ ADM (South/South West/HQ), GNCTD, M.B. Road, Saket, New Delhi-110068.

16. Director (Admin/ Head of Office/ Law/ Rehabilitation/ Land/ Board/ BVK/ CS/SUR/Allotment), Delhi Urban Shelter Improvement Board, Punarwas Bhawan, I.P. Estate, New Delhi-110002.

#### Copy for information to:

- PS to Director General Forest. MoEF&CC, Jal Wing, 4<sup>th</sup> Floor, MoEF&CC, Indira Paryavaran Bhawan, Jorbagh Road, New Delhi-110003.
- 2. PPS to Chief Secretary, Delhi Secretariat, IP Estate, New Delhi- 110002.

30/09/2024.

(Jabestin A, IFS)

Dy. Conservator of Forests (P&M)

#### DEPARTMENT OF FORESTS & WILDLIFE GOVERNMENT OF NCT OF DELHI A-BLOCK, 2<sup>ND</sup> FLOOR, VIKAS BHAWAN I.P. ESTATE, NEW DELHI-110002

Time: 5:00 PM

Date: 06.09.2024

 $\frac{13^{th}\,MEETING\,OF\,OVERSIGHT\,COMMITTEE\,UNDER\,CHAIRMANSHIP\,OF}{DGF\&SS,\,MOEFCC\,ON\,06.09.2024\,AT\,5:00PM}$ 

#### ATTENDANCE SHEET

S. No.	Name	Department & Designation	Mobile No. 9968534165	
1.	Sh. Rajesh S.	MOEFCC, IGF (FPD)		
2.	Sh. Vinod Kumar MOEFCC, ACF (FPD)		8178531280	
3.	Sh. Sanjay Kumar Chauhan	MOEFCC, AIGF		
4.	Sh. Vijendra Kumar	ADM DDA	9718401305	
5.	Dr. P. Vishwakannan	CCF, DoFW, GNCTD	9434285144	
6.	Sh. Saurabh Sharma	CF, DoFW, GNCTD	9311810076	
7.	Sh. Vipul Pandey	dey DCF(S), DoFW, GNCTD		
8.	Sh. Jabestin A.	DCF (P&M) DoFW, GNCTD	9531937669	
9.	Sh. Vikram Singh	Inspector, Delhi Police	7503370500	
10.	Sh. Abhinendra	ACP, Delhi Police (South District)	9911122383	
11.	Sh. Ram Dulesh	Addl. DCP, Douth East District		
12.	Sh. M. Chaitanya Prasad	DM (SOUTH)	7005636466	
13.	Sh. S.K. Meena	.K. Meena Dy. Director (Horticulture)		
14.	Sh. Ajay Kadian	Director LM, DDA	9999280848	
15.	Sh. Prateek Raj	SDM (Vasant Vihar)	8900916004	

#### Annexure -B

SL. No.	Village	Total encroachment identified as on 05.0 4.2019 (ha)		Total encroachment removeded from 2019 till date	Encroachmen t removed fr om 29.07.2024(in ha) to tilldate	Division
1	Aaya Nagar	14.5	12.9	1.731	0	South
2	Chhattarpur	21.3	20.87	0.32	0.1	South
3	Nebsarai	22.29	14.28	8.2	0	South
4	Sahoorpur	20.07	15.41	4.51	0	South
5	Devli	38.16	37.866	0.004	0	South
6	Asola	56.91	38.17	18.74	0	South
7	Bhatti	40.27	38.19	1.77	0	South
8	Maidangarhi	6.67	3.77	2.85	0	South
9	Saidulajab	9.2	8.72	0.41	0	South
10	Satbari	15.3	10.19	5.02	. 0	South
11	Jaunapur	24.2	11.66	12.7	0	South
12	Deramandi	33.6	12.66	20.75	0	South
13	Tughlakabad	33.9	31.62	2.5	0	South
14	Pulpehladpur	20.7	20.17	0.42	0	South
15	Rajokri	18.05	14.04	3.87	0	West
16	Rangpuri	20.7	14.257	6.323	0	West
17	Mahipalpur	1.4	1.43	0	0	West
18	Ghitorni	1.39	1.39	1.29	0	West
	Total	398.61	308.552	91.21	0.1	

#### Annexure C

Status of notification under section 20 of the Indian Forest Act, 1927.

## Southern Ridge

Phase 1	<ul> <li>All the khasras meeting the following criteria were identified in the first phase: free from encroachment, with no pending Tattima proceedings, and no pending litigation before Courts, Forest Settlement Officer (FSO), or</li> </ul>
	Appellate Authority.  • Phase-I constitute approximately 3630.04 ha & 58.4% area of Southern
	Ridge.
	<ul> <li>Final notifications under section 20 in respect of 2 villages have been issued under Phase-I comprising a total area of 96.16 ha. Additional area of 3526.98</li> </ul>
	ha in 13 villages is proposed for notification.
	• Law Department: Draft notification vetted by Law Department on 14.12.2023.
	Hon'ble Minister (Revenue): Directed on 08.01.2024 to verify compliance
	with legal provisions (sections 5-18 of IFA, 1927) suchas proclamation by
	FSO, inquiry by FSO, orders on claims, appeal etc before recommending for decision.
455	• District Magistrate (South): Provided list of pending cases at FSO/ADM
	(South district) for excluding khasras from draft notification.
	<ul> <li>Sought clarification on inclusion of Kh No 1593 in Asola Village. It is mentioned that the Gaon Sabha lands were allotted by DirectorPanchayat to other departments and the same have been claimed by the Forest Department on the basis of STF report, which were not notified u/s 4 of IFA 1927. It is also mentioned that 13 villages mentioned in the draft notification have been urbanized, and may further be taken up with DDA for further necessary action. District Magistrate (SW): Confirmed no pending settlement cases for the confirmed in the draft notification have been urbanized, and may further be taken up with DDA for further necessary action. District Magistrate (SW): Confirmed no pending settlement cases for the confirmed no pending set</li></ul>
	listed villages on 29.05.2024, recommending notification under section 20 of
	<ul> <li>IFA, 1927, for reserve forests.</li> <li>ACS (Revenue)/Div. Commissioner: Advised Forest Department considered district inputs before proceeding, noted on 03.06.2024.</li> </ul>
	<ul> <li>Current status: File is in movement for comments of DM (New Delhi) &amp; DDA</li> </ul>
Phase 2	<ul> <li>Those khasras have been identified where there are encroachment, but no litigations are pending before FSO and Appellate Authority.</li> </ul>
	<ul> <li>Those khasras where Tattima proceedings are not required/pending.</li> </ul>
	<ul> <li>Those Khasras which were left during phase 1 due to certain reasons are taken up in phase II.</li> </ul>
	<ul> <li>Khasras in Phase-II constitute approximately 1594.52 ha &amp;25.71% area of Southern Ridge Current status: File submitted to DCF(South) to comply withcomments of HQ.</li> </ul>

#### Phase 3

• All the khasras where rights and concessions are yet to be settled by FSO and Appellate Authority. Those khasras where Tattima proceedings are yet to be completed by Revenue Department, willbe taken up for notifications after the completion of all required action by FSO and Revenue Department in due course of time. Khasras in Phase-III constitute approximately 982.34 ha & 15.8% area of Southern Ridge.

Northern Ridge

#### Phase I final notification of Northern Ridge (All the khasras satisfying certain Phase I conditions i.e., Free from encroachment; No pending Tattima proceedings; and No pending litigation before Courts, Forest Settlement 123.57 Officer (FSO) and AppellateAuthority) was submitted for concurrence of Ha Revenue Department over draft notification on 14.12.2023 for 123.57 Ha. of Northern Ridge. The file was returned by the Revenue Department raising query regarding khasra numbers proposed in the draft final notification while preliminary notification under section of IFA, 1927 was as per boundary details, stating that this might raise disputes in respect of demarcation. Current status: The file is currently with DCF(Central) for their comments on the submission from the Revenue Department Final notification of Northern Ridge (where there are encroachments have Phase been identified where no litigations are pending before FSO and Appellate II-Authority, Khasras whichwere left during phase 1 due to certain reasons and Khasras for which Tattima proceedings are not required) for approximately 7.057 Ha. Current status: The file is being prepared by DCF (Central)

South Central Ridge

#### 626 Ha. File submitted to DDA & Revenue Department for comments concurrence over draft notification on 14.12.2023. • File was returned by DDA on 04.01.2024 mentioning extracts of the file has been taken and further necessary action will be taken accordingly. Further, in the meeting held with DDA & CPWD on 20.08.2024 under the chairmanship of DG&SS, DDA has mentioned that they will provide the comments in a File was returned by Revenue Department on 15.01.2024 mentioning no case pertaining to villages of South CentralRidge is pending at the court of FSO/ADM(South). Further has informed that these villages have been urbanized and under the ownership of DDA. Therefore, requested to take up this matter with DDA. Revenue Department has raised a query regarding khasra numbers of the villages in the South Central Ridge as notification dated 1994 does not mention khasra details. In this regard it is to mention that the proposal for notificationbeen prepared

based on khasra available with GSDL and boundary description as mentioned in notification Notification dated 24.05.1994.

Current status: The file is currently being prepared for resubmission once the comments from the DDA are received.

#### Central Ridge

#### 864 Ha

- DGPS Survey of Central Ridge is completed and a list is prepared of 83 institutions present in/on the periphery of Central Ridge. Out of 83 institutions, 50 institutions were found on ground, out of these 18 institutions possess excess area than the allotment made by Land and Development Office.
- Current status: The draft notification has been resubmitted by DCF(West) with inputs from the Worthy Chief Secretary. The file currently being prepared for resubmission.

#### Nanak Pura Ridge

#### 8.36 Ha

- File was returned by Revenue Department on 09.01.2024 statingthat DoFW
  may issue preliminary notification under Section-4 of IFA, 1927 by khasra
  no. and inviting claims and objections thereafter before issuing notification
  under section 20 of IFA, 1927.
- However, it is clarified that the proposal for notification has been prepared based on khasra available with GSDL and boundary description as mentioned in notification dated 19.03.1996. Any individual/organization having legitimate rights in the Nanakpura Ridge should have gone to the FSO for Settlement of their claim. No new claims can be accepted as 28 years have already passedsince the Notification of the said area as Reserved Forest under Section-4 of Indian Forest Act 1927.

#### Comments received from DDA on 29.07.2024:

- The plan which has been superimposed on Google Map is not correct and does not correspondence to the list of khasra no. provided.
- Land to be notified is L&DO land.
- The L&DO land measuring 18 Acres (7.2ha) of Nanakpura has been transferred vide Notification No. 1810 dt. 12.07.1974.
- The land measuring 06.00 Acres (2.4ha) of Nankpura (Shahji Market)
  has also been transferred vide notification no. 4719 dt. 21.08.1975 to
  DDA, the said land or any portion thereof as may be so required, at the
  disposal of Central Govt.

#### Current status:

• The file is currently with DCF(W) to address the comments from the DDA

received on 29.07.2024. It is being prepared for compliance with these comments and for further action with L& DO.

#### Annexure-D

#### Status of Working Plan

Date	Status			
30.06.2021	FRI, Dehradun was intimated about acceptance of their proposal for preparation of Working Plan			
09.08.2021	First instalment of 20% payment (15.6 Lakh) was released			
04.04.2022	Team of FRI arrives in Delhi for first field survey			
29.06.2022	FRI informs about completion of field survey and requested for supply of additional information. Information has been alreadyprovided to FRI as per their request.			
29.09.2022	Second Installment of 39.00 lakh has been approved			
Draft Preliminary Working Plan Report (PWPR) has been received from FRI. After that a meeting to discuss the PWPR was held on 28.03.202 with CWLW. A survey for collection of various data for preparation of the value plan is currently under way by the team of FRI, Dehradun.				
Present status	Part 1 of working plan is completed by FRI and part 2 is under process.			

#### DEPARTMENT OF FORESTS & WILDLIFE GOVERNMENT OF NCT OF DELHI A-BLOCK, 2<sup>ND</sup> FLOOR, VIKAS BHAWAN I.P.ESTATE, NEW DELHI-110002

F.No.1(2497)/Legal/HQ/20-21/Pt3/ 5706-24

Dated: 18/10/24

Minutes of the 14th Meeting of the Oversight Committee constituted in compliance with the order of Hon'ble NGT (Principal Bench), New Delhi held on 07.10.2024 at 4:30 pm in the Indira Paryavaran Bhavan, Jorbagh, New Delhi.

The 14th meeting of the Oversight Committee constituted by the Hon'ble NGT, New Delhi in the matter O.A. No. 58/2013 titled (Sonya Ghosh Vs. Govt. of NCT of Delhi) was convened on 07.10.2024 at 4:30 pm under the Chairmanship of the Director General of Forests & Special Secretary, MoEF&CC, Govt. of India. The list of participants is given in **Annexure-A**.

At the outset, the DGF&SS welcomed all the participants in the meeting. Thereafter, a brief presentation on the present status of various agenda items was given by the Department of Forests & Wildlife (DoFW), Government of NCT of Delhi (GNCTD). After detailed deliberations, the following recommendations were made by the Committee;

Agenda 1: Status of encroachment removal from the forest land in the NCT of Delhi.

- a. The details of the ridge forest land freed from encroachments, as provided in Annexure-B, were placed before the Committee. The Committee noted that there was no significant progress in the eviction of encroachments since the last report submitted by the GNCTD to the Oversight Committee on 29.07.2024. Further, despite the Committee's recommendation to hold regular DTF meetings to carry out eviction of forest encroachments, no meeting of the DTF has been held since 13<sup>th</sup> meeting of this Committee.
- b. The Committee again recommended that the District Task Force (DTF) of the concerned District should hold fortnightly meetings to execute encroachment removal in respect of the Ridge Reserve Forests, as per the action plan. The Department of Forest and Wildlife should take proactive action to evict the encroachments.
- c. The Committee also recommended that Department of Forests & Wildlife should apprise the matter to the Chief Secretary, GNCTD for expediting the encroachment removal process in Ridge Reserve Forests.

[Action: DOFW, GNCTD, Concerned DM/NCTD].

#### Agenda 2: Status of boundary wall construction to protect ridge forest land.

a. The Committee was apprised that a plan was prepared to construct/repair boundary wall of 3.54 km to protect the Central Ridge forest and 20km stretch in Southern Ridge. However, due to budget constraints, the department has not been able to take up any repair/construction of boundary wall.

b. The Committee was informed that Department of Forests & Wildlife has submitted a file for an allocation of additional fund in the Modified RE 2023- 24

and BE 2024-25.

c. The Committee recommended the Department of Forests & Wildlife to take up the issue of fund shortage with the Chief Secretary, GNCTD, to secure the financial assistance.

[Action: DoFW, GNCTD]

## Agenda 3: Status of preparation of Working Plans for the Forest Divisions in NCT of Delhi.

- a. The Committee was informed that the preparation of working plans for all the four Divisions of NCT Delhi by the FRI was initiated on 30<sup>th</sup> June 2021. The Part I of the Working Plan has been submitted by the FRI on 26.09.2024, and Part II is under process. A timeline as intimated by the DoFW, GNCTD regarding preparation of the working plans for the Forest Divisions in the NCT, Delhi is enclosed as **Annexure D**.
  - b. However, the Committee advised that the FRI, Dehradun and the DoFW, GNCTD should complete the preparation of working plans including their approval by the Central Government for the Forest Divisions in NCT Delhi on a top priority.

[Action: FRI & DoFW, GNCTD].

c. The Committee recommended the Department of Forests and Wildlife to expedite and take up with the ICFRE regarding a research project to explore the adaptation of suitable plantation models for implementation in Delhi to provide optimum ecosystem services.

[Action: ICFRE & DoFW, GNCTD].

#### Agenda 4. Violation under the Act

a) The Delhi Forest Department should take the lead forsensitizing the user agencies including government departments regarding the provisions of the Van (Sanrakshan Evam Samvardhan) Adhiniyam, 1980 regarding the use of forest land for non-forestry purposes.

[Action: GNCTD].

b) Necessary actions should be taken by the Delhi Forest Department immediately as per applicable Acts/Rules/Guidelines for any violation of the Van (Sanrakshan Evam Samvardhan) Adhiniyam 1980 or Indian Forest Act. Actions taken may kindly be presented in the next meeting.

[Action: GNCTD].

c) . Status on existing violations of the Van (Sanrakshan Evam Samvardhan) Adhiniyam 1980 should be submitted immediately to the Regional Office of the Ministry (MoEF&CC) for taking further necessary actions. The status may kindly be presented in the next meeting.

[Action: GNCTD].

#### Agenda Item No. 5 - Section 20 Notification

The status and the way forward would be presented by the Delhi Forest Department in the next meeting.

[Action: GNCTD].

#### Agenda Item No. - 6 - Others

The monthly meeting of the Oversight Committee to be timely convened by the DFWL, GNCTD as per the directions of the Hon'ble Tribunal.

[Action: GNCTD].

The meeting ended with a vote of thanks to the Chair and the Participants.

(Jabestin A, IFS)

Dy. Conservator of Forests (P&M)

F.No.1(2497)/Legal/HQ/20-21/Pt3/5706-24

Dated: 18/10/24

To,

- 1. Director General, Forest Survey of India, Kaulagarh Road, P.O, IPE Dehradun-248195.
- 2. Commissioner of Police, Office of the Commissioner of Police, Delhi, Police Headquarters, Jai Singh Road, New Delhi 110001.
- 3. Vice Chairman DDA, B Block, 1st Floor, Vikas Sadan, New Delhi-110073.
- 4. Additional Chief Secretary (Revenue) /Divisional Commissioner, 5- Sham Nath Marg, Prema Kunj, Civil Lines, Delhi , 110054

- 5. Principal Secretary (E&F), Govt. of NCT of Delhi, C-Wing, Delhi Secretariat.
- 6. Deputy Director General of Forests, Regional Office, Lucknow, Ministry of Environment, Forest & Climate Change
- 7. APCCF & HoD, Department of Forests and Wildlife, Govt. of NCT of Delhi.
- 8. CCF (A), Department of Forests and Wildlife, Govt. of NCT of Delhi
- 9. The Head, Silviculture and Forest Management Division, Forest Research Institute, Dehradoon-248006.
- Deputy Commissioner (South), South Delhi, M.B. Road, Saket, New Delhi-110068.
- 11. Deputy Commissioner (New Delhi), New-Delhi, District Magistrate Office New Delhi, 12/1, Jam Nagar House, Sahajahan Road, New Delhi 110011.
- Deputy Commissioner (South-East), Old Gargi College Building, Lajpat Nagar-IV New Delhi -110024.
- 13. Chief Engineer (I&FC), Zone-1 & Zone II, L.M. Bund Office Complex, Shastri Nagar, Delhi 110031.
- Forest Settlement Officer/ ADM(South/South West/HQ), GNCTD, M.B. Road, Saket, New Delhi-110068.
- Director (Admin/ Head of Office/ Law/ Rehabiliation/ Land/ Board/ BVK/ CS/ SUR/ Allotment), Delhi Urban Shelter Improvement Board, Punarwas Bhawan, I.P. Estate, New Delhi-110002
- DCF (P&M/South/West/Central), Department of Forests and Wildlife, Govt. of NCT of Delhi.

#### Copy for information to:

- 1. PS to Director General Forest, MoEF&CC, Jal Wing,  $4^{
  m th}$  Floor, MoEF&CC, Indira Paryavaran Bhawana, Jorbagh Road, New Delhi-110003.
- 2. PS to Addl. Director General of Forests (FC), MoEF&CC, GOI, Jal Wing, 5th Floor, MoEF&CC, Indira Paryavaran Bhawana, Jorbagh Road, New Delhi- 110003.
- 3. PPS to Chief Secretary, Delhi Secretariat, IP Estate, IP Estate, New Delhi.

(Jabestin A, IFS)

Dy. Conservator of Forests (P&M)

#### Annexure- A

# DEPARTMENT OF FORESTS & WILDLIFE GOVERNMENT OF NCT OF DELHI A-BLOCK, 2<sup>ND</sup> FLOOR, VIKAS BHAWANI.P.ESTATE, NEW DELHI-110002

Time:4:30 PM

Date: 07. 10.2024

## 14th MEETING OF OVERSIGHT COMMITTEE UNDER CHAIRMANSHIP OF DGF &SS, MOEFCC ON 07.10.2024 AT 4:30PM

ATTENDANCE SHEET

S. No.	Name	Department & Designation	Mobile No.	
1.	Sh. S. S. Kandpal	APCCF, DoFW, GNCTD		
2.	Sh. Rajesh S.	MOEFCC, IGF (FPD)	9968534165	
3.	Sh. Vijendra Kumar	ADM DDA	9718401305	
4.	Dr. P. Vishwakannan	CCF, DoFW, GNCTD	9434285144	
5.	Sh. Saurabh Sharma	CF, DoFW, GNCTD	9311810076	
6.	Smt. Chestha Singh	DCF, DoFW, GNCTD	8130618418	
7.	Sh. Ankit Kumar	Sh. Ankit Kumar DoFW, GNCTD		
8.	Sh. Anoop Thakur Director Land Management I, DDA		9873634545	
9.	Sh. Ashok Vishnoi	Sh. Ashok Vishnoi Addl. DCP, South		
10.	Sh. Ram Dulesh	Addl. DCP, South East District		
11.	Sh. Suvendra Kumar	Dy. Director (Horticulture)DDA	9560449995	
12.	Smt. Prachi Gangwar	RO, MOEFCC		
13.	Smt. Anita Yadav	Revenue, SDM (Saket)		
14.	Sh. Ravi Kumar	Legal Associate, FPD MOEFCC		

S. No.	Name	Department & Designation	Mobile No.
15.	Sh.Ashutosh Upadhaya	Ex. Engineer (Civil), DDA Hort. Dept.	

#### Annexure -B

SL. No.	Village	Total encroachment identified as on 05.04.2019 (ha)	Encroachment left	Total encroachment removed from 2019 till date	Division
1	Aaya Nagar	14.5	12.9	1.731	South
2	Chhattarpur	21.3	20.87	0.32	South
3	Nebsarai	22.29	14.28	8.2	South
4	Sahoorpur	20.07	15.41	4.51	South
5	Devli	38.16	37.866	0.004	South
6	Asola	56.91	38.17	18.74	South
7	Bhatti	40.27	38.19	1.77	South
8	Maidangarhi	6.67	3.77	2.85	South
9	Saidulajab	9.2	8.72	0.41	South
10	Satbari	15.3	10.19	5.02	South
11	Jaunapur	24.2	11.66	12.7	South
12	Deramandi	33.6	12.66	20.75	South
13	Tughlakabad	33.9	31.62	2.5	South
14	Pulpehladpur	20.7	20.17	0.42	South
15	Rajokri	18.05	14.04	3.87	West
16	Rangpuri	20.7	14.257	6.323	West
17	Mahipalpur	1.4	1.43	0	West
18	Ghitorni	1.39	1.39	1.29	West
	Total	398.61	308.552	91.21	

#### Annexure C

 $Status\ of\ notification\ under\ section\ 20\ of\ the\ Indian\ Forest\ Act,\ 1927.$ 

## Southern Ridge

All the khasras meeting the following criteria were identified in the first
phase: free from encroachment, with no pending Tattima proceedings, and no pending litigation before Courts, Forest Settlement Officer (FSO), or Appellate Authority.
<ul> <li>Phase-I constitute approximately 3630.04 ha &amp; 58.4% area of Southern Ridge</li> </ul>
<ul> <li>Final notifications under section 20 in respect of 2 villages have been issued under Phase-I comprising a total area of 96.16 ha. Additional area of 3526.98 ha in 13 villages is proposed for notification.</li> </ul>
• Current status: File is in movement for comments of DM (New Delhi) & DDA
<ul> <li>Those khasras have been identified where there are encroachment, but no litigations are pending before FSO and Appellate Authority.</li> </ul>
<ul> <li>Those khasras where Tattima proceedings are not required/pending.</li> </ul>
<ul> <li>Those Khasras which were left during phase 1 due to certain reasons are taken up in phase II.</li> </ul>
<ul> <li>Khasras in Phase-II constitute approximately 1594.52 ha &amp;</li> <li>25.71% area of Southern Ridge</li> </ul>
<ul> <li>Current status: File submitted to DCF(South) to comply with comments of HQ.</li> </ul>
<ul> <li>All the khasras where rights and concessions are yet to be settled by FSO and Appellate Authority. Those khasras where Tattima proceedings are yet to be completed by Revenue Department, will be taken up for notifications after the completion of all required action by FSO and Revenue Department in due course of time. Khasras in Phase-III constitute approximately 982.34 ha &amp; 15.8% area of Southern Ridge.</li> </ul>

## Northern Ridge

Phase I 123.57 Ha.	<ul> <li>Phase I final notification of Northern Ridge (All the khasras satisfying certain conditions i.e., Free from encroachment; No pending Tattima proceedings; and No pending litigation before Courts, Forest Settlement Officer (FSO) and Appellate Authority)</li> <li>The file was returned by the Revenue Department raising query regarding khasra numbers proposed in the draft final notification while preliminary notification under section 4 of IFA, 1927 was as per boundary details, stating that this might raise disputes in respect of demarcation.</li> <li>Current status: The file is currently with DCF(Central) for their comments on the submission from the Revenue Department</li> </ul>
Phase II-	<ul> <li>Final notification of Northern Ridge (where there are encroachments have been identified where no litigations are pending before FSO and Appellate Authority, Khasras which were left during phase 1 due to certain reasons and Khasras for which Tattima proceedings are not required) for approximately 7.057 Ha.</li> <li>Current status: The file is being prepared by DCF (Central)</li> </ul>

#### South Central Ridge

626 Ha.	<ul> <li>The file has been returned by the Revenue Department, along with a list of cases pending in the court of FSO/ADM (South District) and a query regarding khasra numbers. As the preliminary notification under Section 4 of the IFA, 1927, does not include information about the khasras; it was only notified by boundary description.</li> <li>File has been returned by DDA after extracting relevant details. Further, in the meeting held with DDA &amp; CPWD on 20.08 2024 under the chairmanthin of DCASS DDA has montioned that they will</li> </ul>
æ	<ul> <li>the chairmanship of DG&amp;SS, DDA has mentioned that they will provide the comments in a week.</li> <li>Current status: The file is currently being prepared for resubmission once the comments from the DDA are received.</li> </ul>

#### Central Ridge

864 Ha.	<ul> <li>DGPS Survey of Central Ridge is completed and a list is prepared of</li> </ul>
	83 institutions present in/on the periphery of Central Ridge. Out of
	83 institutions, 50 institutions were found on ground, out of these 18
	institutions possess excess area than the allotment made by Land and Development Office.
	<ul> <li>Current status: The draft notification has been resubmitted by DCF(West) with inputs from the Worthy Chief Secretary. The file is currently being prepared for resubmission.</li> </ul>

Nanak Pura Ridge

8.36 На.	<ul> <li>File was returned by Revenue Department on 09.01.2024 stating that DoFW may issue preliminary notification under Section-4 of IFA, 1927 by khasra no. and inviting claims and objections thereafter before issuing notification under section 20 of IFA, 1927.         Comments received from DDA:     </li> <li>The plan which has been superimposed on Google Map is not correct and does not correspondence to the list of khasra no.</li> </ul>
	<ul> <li>provided.</li> <li>Land to be notified is L&amp;DO land.</li> <li>The L&amp;DO land measuring 18 Acres (7.2ha)of Nanakpura has been transferred vide Notification No. 1810 dt. 12.07.1974</li> <li>The land measuring 06.00 Acres (2.4ha) of Nankpura (Shahji Market) has also been transferred vide notification no. 4719 dt. 21.08.1975 to DDA, the said land or any portion thereof as may be so required, at the disposal of Central Govt.</li> <li>Current status: Layout map received from L&amp;DO on 23.09.2024. File is being prepared for resubmission.</li> </ul>

#### Annexure-D

Status of Working Plan

Date	Status			
30.06.2021	FRI, Dehradun was intimated about acceptance of their proposal for preparation of Working Plan			
09.08.2021	First instalment of 20% payment (15.6 Lakh) was released			
11.02.2022	(Draft) Preliminary Working Plan Report of National Capital Territory of Delhi received on email to PCCF from Head Silviculture & Fores Management Division, FRI on 11.02.2022			
04.04.2022	Team of FRI arrives in Delhi for first field survey			
29.06.2022	FRI informs about completion of field survey and requested for supply of additional information. Information has been already provided to FRI as per their request.			
29.09.2022	Second Installment of 39.00 lakh has been approved			
31.03.2023	CWLW attended the meeting regarding Working Plan at FRI. A surve for collection of various field data for preparation of the working pla was scheduled by the team of FRI, Dehradun from 29th April, 2023 ti 19th May, 2023			
26.09.2024	Part 1 of working plan is submitted on 26.09.2024 by FRI and part under process.			

### DEPARTMENT OF FORESTS & WILDLIFE GOVERNMENT OF NCT OF DELHI A-BLOCK, 2<sup>ND</sup> FLOOR, VIKAS BHAWAN I.P.ESTATE, NEW DELHI-110002

F.No.1(2497)/Legal/HQ/20-21/Pt3/ 7379. 97

Dated: 9-12-24

Minutes of the 15th Meeting of the Oversight Committee constituted in compliance with the order of Hon'ble NGT (Principal Bench), New Delhi held on 06.11.2024 at 3:00 pm in the Indira Paryavaran Bhavan, Jorbagh, New Delhi.

The 15th meeting of the Oversight Committee constituted by the Hon'ble NGT, New Delhi in the matter O.A. No. 58/2013 titled (Sonya Ghosh Vs. Govt. of NCT of Delhi) was convened on 06.11.2024 at 3:00 pm under the Chairmanship of the Director General of Forests & Special Secretary, MoEF&CC, Govt. of India. The list of participants is given in **Annexure-A**.

At the outset, the DGF&SS welcomed all the participants in the meeting. Thereafter, a brief presentation on the present status of various agenda items was given by the Department of Forests & Wildlife (DoFW), Government of NCT of Delhi (GNCTD). After detailed deliberations, the following recommendations were made by the Committee;

# Agenda 1: Status of encroachment removal from the forest land in the NCT of Delhi.

- a. The details of the ridge forest land freed from encroachments, as provided in **Annexure-B**, were placed before the Committee. The Committee noted that there was no significant progress in the eviction of encroachments since the last report submitted by the GNCTD to the Oversight Committee on 29.07.2024. The committee was informed that for removal of encroachments in Southern Ridge in South District, the next DTF meeting under the chairmanship of DM (South) is scheduled on 12.11.2024.
- b. The Committee recommended that DCF (West) should pursue with DM (New Delhi) to hold regular fortnightly meetings of DTF for encroachment removal in Ridge Reserve Forests within New Delhi District.
- c. The Committee again recommended that the District Task Force (DTF) of the concerned District should hold regular fortnightly meetings for encroachment removal in Ridge Reserve Forests. The Department of Forest and Wildlife should actively pursue the preparation of encroachment removal schedule in these meetings and subsequent removal of encroachments in a time bound manner.

[Action: DOFW, GNCTD, Concerned DM/GNCTD].



## Agenda 2: Status of boundary wall construction to protect ridge forest land.

- a. The Committee was apprised that a plan was prepared to construct/repair boundary wall of 3.54 km to protect the Central Ridge forest and 20km stretch in Southern Ridge. However, due to budget constraints, the department has not been able to take up any repair/construction of boundary wall.
- b. The Committee was informed that the file is under submission with the State Government regarding Allocation of additional fund requirement in Modified RE 2023-24 and BE 2024-25.
- c. The Committee recommended that the Department of Forests & Wildlife, GNCTD should apprise the issue of fund shortage to Pr. Secretary Finance, GNCTD citing the directions from the Hon'ble Courts and recommendations of the Oversight Committee regarding the protection of ridge.

[Action: DoFW, GNCTD]

## Agenda 3: Status of preparation of Working Plans for the Forest Divisions in NCT of Delhi.

- a. The Committee was informed that the preparation of working plans for all the four Divisions of NCT Delhi by the FRI was initiated on 30<sup>th</sup> June 2021. The Part I of the Working Plan has been submitted by the FRI on 26.09.2024, and Part II is under process. A meeting is scheduled by DoFW with FRI for providing comprehensive overview and briefing on the details of Working Plan vide email dated 30.10.2024.
- a. However, the Committee advised that the FRI, Dehradun and the DoFW, GNCTD should complete the preparation of working plans including their approval by the Central Government for the Forest Divisions in NCT Delhi on a top priority. [Action: FRI & DoFW, GNCTD].
- b. The committee was informed that a letter dated 08.10.2024 was written to DG, ICFRE for development of research plan for identification of smart trees and smart forests for providing optimal ecosystem services in Delhi and the reply of ICFRE is awaited. The Committee recommended that the Department of Forests & Wildlife should expedite discussions with ICFRE regarding the proposed research project. ICFRE may also be invited in the next meeting of Oversight Committee.

[Action: ICFRE & DoFW, GNCTD].

# Agenda 4: Violations under the Van (Sanrakshan Evam Samvardhan) Adhiniyam 1980

a) The Committee was informed that a survey of the South Central Ridge was conducted jointly by the South Forest Division, Department of Forests & Wildlife and DDA to assess the extent of encroachments and violations.



The Committee recommended that the Department of Forests & Wildlife should issue show cause notices immediately for any violation of the Van (Sanrakshan Evam Samvardhan) Adhiniyam 1980 as per applicable Acts/Rules/Guidelines. Further all necessary actions shall be taken by the department of forests and wildlife, Government of NCT of Delhi as per the provisions of the Van (Sanrakshan Evam Samvardhan) Adhiniyam, 1980, Indian Forest Act,1927 and other Acts and Rules in case of violations reported/found under these Acts and Rules.

b) The committee recommended that the status of all violations under the Van (Sanrakshan Evam Samvardhan) Adhiniyam, 1980, within NCT of Delhi should be submitted to the Regional Office of the Ministry (MoEF&CC) for further necessary actions and update on this status should be presented in the next meeting.

[Action: GNCTD].

c) The committee recommended that the status of all violations under the Van (Sanrakshan Evam Samvardhan) Adhiniyam, 1980, within NCT of Delhi should be submitted to the Regional Office of the Ministry (MoEF&CC) for further necessary actions and update on this status should be presented in the next meeting.

[Action: GNCTD].

- d) The committee was informed that the Department of Forests & Wildlife has been regularly sensitizing the user agencies, including government departments, about the provisions of the Van (Sanrakshan Evam Samvardhan) Adhiniyam, 1980 regarding the use of forest land for non-forestry purposes. A letter dated 28.11.2023 has been written to all land owning agencies.
- e) The Committee was informed that, as per a letter dated 23.10.2024 from the APCCF & HoD to the Director General of CPWD, name of erring officials were sought regarding violation of Van (Sanrakshan Evam Samvardhan) Adhiniyam, 1980 for offence at Budha Jayanti Park. Since no reply has been received till date, it was recommended to give a show cause notice in this matter to DG, CPWD with a copy to the Secretary of the concerned Ministry in Government of India and Regional Office of the Ministry (MoEF&CC).

[Action: GNCTD].

#### Agenda Item No. 5 - Section 20 Notification

- a) The committee recommended to expedite the process of notification under section-20 of IFA, 1927.
- b) The committee recommended that APCCF & HoD, Department of Forests & Wildlife, GNCTD, should hold a meeting with Secretary (Revenue) cum



Divisional Commissioner, to expedite the tattima proceedings in cases of khasras having multiple divided ownerships.

[Action: GNCTD].

The meeting ended with a vote of thanks to the Chair and the Participants.

(Ankit Kumar, IFS) Dy. Conservator of Forests (P&M)

F.No.1(2497)/Legal/HQ/20-21/Pt3/7379 - 97

Dated: 69. 12. 24

03/12/2024

To,

- 1. Director General, Forest Survey of India, Kaulagarh Road, P.O, IPE Dehradun-248195.
- 2. Commissioner of Police, Office of the Commissioner of Police, Delhi, Police Headquarters, Jai Singh Road, New Delhi 110001.
- 3. Vice Chairman DDA, B Block, 1st Floor, Vikas Sadan, New Delhi-110073.
- 4. Additional Chief Secretary (Revenue) / Divisional Commissioner, 5- Sham Nath Marg, Prema Kunj, Civil Lines, Delhi, 110054
- 5. Principal Secretary (E&F), Govt. of NCT of Delhi, C-Wing, Delhi Secretariat.
- 6. Deputy Director General of Forests, Regional Office, Lucknow, Ministry of Environment, Forest & Climate Change
- 7. APCCF & HoD, Department of Forests and Wildlife, Govt. of NCT of Delhi.
- 8. CCF (A), Department of Forests and Wildlife, Govt. of NCT of Delhi
- 9. The Head, Silviculture and Forest Management Division, Forest Research Institute, Dehradoon-248006.
- 10. Deputy Commissioner (South), South Delhi, M.B. Road, Saket, New Delhi-110068.
- Deputy Commissioner (New Delhi), New-Delhi, District Magistrate Office New Delhi, 12/1, Jam Nagar House, Sahajahan Road, New Delhi 110011.
- 12. Deputy Commissioner (South-East), Old Gargi College Building, Lajpat Nagar-IV New Delhi -110024.
- 13. Chief Engineer (I&FC), Zone-1 & Zone II, L.M. Bund Office Complex, Shastri Nagar, Delhi 110031.
- 14. Forest Settlement Officer/ ADM(South/South West/HQ), GNCTD, M.B. Road, Saket, New Delhi-110068.
- 15. Director (Admin/ Head of Office/ Law/ Rehabiliation/ Land/ Board/ BVK/ CS/

SUR/ Allotment), Delhi Urban Shelter Improvement Board, Punarwas Bhawan, I.P. Estate, New Delhi-110002

16. DCF (P&M/South/West/Central), Department of Forests and Wildlife, Govt. of NCT of Delhi.

#### Copy for information to:

- 1. PS to Director General Forest, MoEF&CC, Jal Wing, 4<sup>th</sup> Floor, MoEF&CC, Indira Paryavaran Bhawana, Jorbagh Road, New Delhi-110003.
- 2. PS to Addl. Director General of Forests (FC), MoEF&CC, GOI, Jal Wing, 5th Floor, MoEF&CC, Indira Paryavaran Bhawana, Jorbagh Road, New Delhi- 110003.
- 3. PPS to Chief Secretary, Delhi Secretariat, IP Estate, IP Estate, New Delhi.

(Ankit Kumar, IFS)

Dy. Conservator of Forests (P&M)

Annexure- A

### DEPARTMENT OF FORESTS & WILDLIFE GOVERNMENT OF NCT OF DELHI A-BLOCK, 2<sup>ND</sup> FLOOR, VIKAS BHAWANI.P.ESTATE, NEW DELHI-110002

Time:03:00 PM Date: 06. 11.2024

# 15<sup>th</sup> MEETING OF OVERSIGHT COMMITTEE UNDER CHAIRMANSHIP OF DGF &SS, MOEFCC ON 06.11.2024 AT 3:00PM

#### ATTENDANCE SHEET

S. No.	Name	Department & Designation  DDA, Dy. Director (Horticulture)	
1.	Sh. S.K. Meena		
2.	Sh. Vijendra Kumar	ADM DDA	
3.	Smt. Prachi Gargwar	DIG, RO, Lko	
4.	Sh. S.S. Kandpal	APCCF & HoD, DoFW	
5.	Sh. Saurabh Sharma	CF, DoFW GNCTD	
6.	Sh. Ankit Kumar	DCF(P&M), DoFW, GNCTD	
7.	Smt. Anamika	DCF (Central) DoFW, GNCTD	
8.	Sh. Vipul Pandey	DCF(S) DoFW, GNCTD	
9.	Sh. Amit Gemawat	DCF (West) DoFW, GNCTD	
10.	Sh. Balram Meena	ADM (SW)	
11.	Sh. Rahul Saini	ADM (SOUTH)	
12.	Smt. Ambika Ratnoo	SDM, SE	
13.	Sh. Prateek Raj	SDM Vasant Vihar	
14.	Smt. Aishnaya Sharma	Add. DCP SED	
15.	Sh. Ajay Kadian	Director LM II DDA	
16.	Sh. Achin Garg, IPS	Add. DCP I/South District	

SL. No.	Village	Total encroachment identified as on 05.04.2019 (ha)	Total encroachment removed from 2019 till date (Ha)	Encroachment Left (Ha)	Division
1	Aaya Nagar	14.5	1.73	12.77	South
2	Chhattarpur	21.3	0.32	20.98	South
3	Nebsarai	22.29	8.2	14.09	South
4	Sahoorpur	20.07	4.51	15.56	South
5	Devli	38.16	0.004	38.16	South
6	Asola	56.91	18.74	38.17	South
7	Bhatti	40.27	1.77	38.50	South
8	Maidangarhi	6.67	2.85	3.82	South
9	Saidulajab	9.2	0.41	8.79	South
10	Satbari	15.3	5.02	10.28	South
11	Jaunapur	24.2	12.7	11.50	South
12 Deramandi		33.6	20.75	12.85	South
13	Tughlakabad	33.9	2.5	31.40	South
14	Pulpehladpur	20.7	0.42	20.28	South
15	Rajokri	18.05	3.87	14.18	West
16	Rangpuri	20.7	6.323	14.38	West
17	Mahipalpur	1.40	0	1.40	West
18	Ghitorni	1.39	1.29	0.10	West
	Total	398.61	91.40	307.21	

Annexure-C

Status of Notification under section 20 of the Indian Forest Act, 1927.

## Southern Ridge

Phase 1	<ul> <li>All the khasras meeting the following criteria were identified in the first phase: free from encroachment, with no pending Tattima proceedings, and no pending litigation before Courts, Forest Settlement Officer (FSO), or Appellate Authority.</li> </ul>			
	<ul> <li>Phase-I constitute approximately 3630.04 ha &amp; 58.4% area of Southern Ridge</li> </ul>			
	<ul> <li>Final notifications under section 20 in respect of 2 villages have been issued under Phase-I comprising a total area of 96.16 ha. Additional area of 3526.98 ha in 13 villages is proposed for notification.</li> </ul>			
	<ul> <li>Current status: File is in movement for comments of DM (New Delhi) &amp; DDA</li> </ul>			
Phase 2	<ul> <li>Those khasras have been identified where there are encroachment, but no litigations are pending before FSO and Appellate Authority, those khasras where Tattima proceedings are not required/pending &amp; those Khasras which were left during phase 1 due to certain reasons are taken up in phase II.</li> </ul>			
	<ul> <li>Khasras in Phase-II constitute approximately 1594.52 ha &amp; 25.71% area of Southern Ridge</li> </ul>			
	<ul> <li>Current status: <u>File submitted to DCF(South) to comply with comments of HQ</u>.</li> </ul>			
Phase 3	<ul> <li>All the khasras where rights and concessions are yet to be settled by FSO and Appellate Authority. Those khasras where Tattima proceedings are yet to be completed by Revenue Department, will be taken up for notifications after the completion of all required action by FSO and Revenue Department in due course of time.</li> </ul>			
	<ul> <li>Khasras in Phase-III constitute approximately 982.34 ha &amp; 15.8% area of Southern Ridge.</li> </ul>			

Name of Ridge	Status			
Northern Ridge	<ul> <li>Phase I - 123.57 Ha.</li> <li>Phase I final notification of Northern Ridge (All the khasras satisfying certain conditions i.e., Free from encroachment; No pending Tattima proceedings; and No pending litigation before Courts, Forest Settlement Officer (FSO) and Appellate Authority)</li> <li>The file was returned by the Revenue Department raising query regarding khasra numbers proposed in the draft final notification while preliminary notification under section 4 of IFA, 1927 was as per boundary details, stating that this might raise disputes in respect of demarcation.</li> <li>Current status: The file is currently with DCF(Central) for their comments on the submission from the Revenue Department</li> </ul>			
	<ul> <li>Phase II-</li> <li>Final notification of Northern Ridge (where there are encroachments have been identified where no litigations are pending before FSO and Appellate Authority, Khasras which were left during phase 1 due to certain reasons and Khasras for which Tattima proceedings are not required) for approximately 7.057 Ha.</li> <li>Current status: The file is being prepared by DCF (Central)</li> </ul>			

Name of Ridge	Total Area (Ha)	Status
South Central Ridge	Phase 1- 626	<ul> <li>The file has been returned by the Revenue Department, along with a list of cases pending in the court of FSO/ADM (South District) and a query regarding khasra numbers. As the preliminary notification under Section 4 of the IFA, 1927, does not include information about the khasras; it was only notified by boundary description.</li> </ul>
		These villages have been urbanized and the land owning agency is the DDA.
		<b>Current status:</b> Vide email dated 13.09.2024 from DDA, out of 7 villages in South Central Ridge, comments have been received for only 3 villages i.e. Adhchini, Ber Sarai & Katwaria.
		<ul> <li>Comments on remaining 04 villages i.e. Lado Sarai, Ladha Sarai, Masoodpur &amp; Mehrauli are still pending from DDA.</li> </ul>
		The file is currently being prepared for resubmission once the comments from the DDA are received.

Name of Ridge	Total Area (Ha)	Status
Central Ridge	1006.32	<ul> <li>DGPS Survey of Central Ridge is completed and a list is prepared of 83 institutions present in/on the periphery of Central Ridge. Out of 83 institutions, 50 institutions were found on ground, out of these 18 institutions possess excess area than the allotment made by Land and Development Office.</li> </ul>
		Current status: The draft notification has been resubmitted by DCF(West) with inputs from the Worthy Chief Secretary. The file is currently being prepared for resubmission.

Name of Ridge	Total Area (Ha)	Status
Nanak Pura Ridge	8.3ha.	<ul> <li>File was returned by Revenue Department on 09.01.2024 stating that DoFW may issue preliminary notification under Section-4 of IFA, 1927 by khasra no. and inviting claims and objections thereafter before issuing notification under section 20 of IFA, 1927.</li> </ul>
		Comments received from DDA:
		<ul> <li>The plan which has been superimposed on Google Map is not correct and does not correspondence to the list of khasra no. provided.</li> </ul>
		Land to be notified is L&DO land.
		<ul> <li>The L&amp;DO land measuring 18 Acres (7.2ha)of Nanakpura has been transferred vide Notification No. 1810 dt. 12.07.1974</li> </ul>
		<ul> <li>The land measuring 06.00 Acres (2.4ha) of Nankpura (Shahji Market) has also been transferred vide notification no. 4719 dt. 21.08.1975 to DDA, the said land or any portion thereof as may be so required, at the disposal of Central Govt.</li> </ul>
		Current status: Layout map received from L&DO on 23.09.2024.
		File is being prepared for resubmission.

#### DEPARTMENT OF FORESTS & WILDLIFE GOVERNMENT OF NCT OF DELHI A-BLOCK, 2<sup>ND</sup> FLOOR, VIKAS BHAWAN I.P.ESTATE, NEW DELHI-110002

F.No.1(2497)/Legal/HQ/20-21/Pt3/ 7817 - 35

Dated: 24/12/24

Minutes of the 16th Meeting of the Oversight Committee constituted in compliance with the order of Hon'ble NGT (Principal Bench), New Delhi held on 16.12.2024 at 3:00 pm in the Indira Paryavaran Bhavan, Jorbagh, New Delhi.

The 16th meeting of the Oversight Committee constituted by the Hon'ble NGT New Delhi in the matter O.A. No. 58/2013 titled (Sonya Ghosh Vs. Govt. of NCT of Delhi) was convened on 16.12.2024 at 3:00 pm under the Chairmanship of the Director General of Forests & Special Secretary, Ministry of Environment, Forests and Climate Change, Govt. of India. The list of participants is given in Annexure- A.

At the outset, the DGF&SS welcomed all the participants in the meeting. Thereafter, a brief presentation on the present status of various agenda items was given by the Department of Forests & Wildlife (DoFW), Government of NCT of Delhi (GNCTD). After detailed deliberations, the following recommendations were made by the Committee;

# Agenda 1: Status of encroachment removal from the forest land in the NCT of Delhi.

- a. The details of the ridge forest land from where encroachments were removed, as provided in **Annexure-B**, were placed before the Committee. The Committee noted that there was no significant progress in the eviction of encroachments since the last report submitted by the GNCTD to the Oversight Committee on 06.11,2024.
- b. The committee was informed regarding removal of encroachments in Southern Ridge in South District, (02) District Task Force (DTF) meetings were held on 12.11.2024 and 19.11.2024 by DM (South) for scheduling the encroachment eviction program from the forest land. The minutes of meeting and schedule for encroachment eviction program was handed over to the Forest Department in the present meeting of the Oversight Committee.
- c. As chairpersons of respective DTFs, DM (South) and DM (New Delhi) were requested to accord high priority to encroachment removal to comply with the direction of Hon'ble Court.
- d. APCCF & HOD, Department of Forests and Wildlife, GNCTD was requested to apprise the above issues to the Chief Secretary, GNCTD with a request for suitable intervention.
- e. The Department of Forests & Wildlife informed that DCF(Central) vide letter dated 02.07.2024 had written to DDA regarding encroachment of 300 sqft (approx) in Northern Ridge at A-55, Malka Ganj, Kamla Nehru Ridge area. Thereafter, demolition drive was conducted by DDA in the said area and a

report was received from DDA vide letter dated 09.08.2024.

However, it has been found that malba is still present at the demolition site. Accordingly, a show cause notice has been issued to DDA vide letter dated 12.12.2024 and further directed to remove the malba from the site.

The Oversight Committee recommended that in the above case, further enquiry may be conducted to determine whether it is a violation of Van (Sanrakshan Evam Samvardhan) Adhiniyam, 1980 or not.

[Action: DOFW, GNCTD, Concerned DM/GNCTD]

## Agenda 2: Status of boundary wall construction to protect ridge forestland.

- a. The Committee was informed that due to budget constraints, the department has not been able to take up any repair/construction of boundary wall.
- b. The Committee was informed that budget is being asked from the State Government for the said work since last year and budget has not been received. The requirement will be projected in RE 2024-25 and BE 2025-26. As soon as the budget is received the said work will be executed on priority.
- c. The Department of Forests & Wildlife, GNCTD was requested to submit a note in this regard to Chief Secretary and ACS (Finance), GNCTD.

[Action: DoFW, GNCTD]

# Agenda 3: Status of preparation of Working Plans for the Forest Divisions in NCT of Delhi.

- a. The Committee was informed that the preparation of working plans for all the four Divisions of NCT Delhi by the FRI was initiated on 30th June 2021. The Part I of the Working Plan has been submitted by the FRI on 26.09.2024, and Part II is under process. A meeting was held on 06.12.2024 with FRI for providing comprehensive overview and briefing on the details of Working Plan.
- b. The committee was informed that a letter dated 08.10.2024 and reminder letter 05.11.2024 was written to DG, ICFRE for development of research plan for identification of smart trees and smart forests for providing optimal ecosystem services in Delhi and the reply of ICFRE is awaited.
- c. The delay was viewed seriously by the committee. The committee recommended that DG, ICFRE may also be invited in the next meeting of Oversight Committee to inform the status and explain the reason for delay in response.

[Action: ICFRE & DoFW, GNCTD].

## Agenda 4: Violations under the Van (Sanrakshan Evam Samvardhan) Adhiniyam 1980

a. The committee stated that the violation and encroachment are linked to each other, and accordingly necessary actions have been taken since the 7<sup>th</sup> meeting of the oversight committee dated 17.11.2023. b. The Committee was informed that a survey of the South Central Ridge was conducted jointly by the South Forest Division, Department of Forests & Wildlife and DDA. In this regard, vide letter dated 02.12.2024, DCF (South) has issued show cause notice to the DDA under Van (Sanrakshan Evam Samvardhan) Adhiniyam, 1980 and also sought an explanation for violations committed in South Central Ridge separately.

[Action: DDA , DoFW, GNCTD].

- c. The committee recommended that Department of Forests & Wildlife, GNCTD should submit the details of cases of encroachment, area of encroachment, cases of violation under Van (Sanrakshan Evam Samvardhan) Adhiniyam, 1980 and area of violation before the committee in next meeting. The committee was informed that the list is being compiled by DCFs with details of encroachment for submission to the State Govt. for approval before sending it to Regional Office of the Ministry (MoEF&CC).
- d. The committee was updated on progress of case that a contempt petition (Civil) Diary No. 21171/2024 in W.P.(C) NO. 4677/1985 titled as Bindu Kapurea vs Subhashish Panda has been filed before Hon'ble Supreme Court for violations of Forest (Conservation) Act, 1980 and Delhi Preservation of Trees Act, 1994 in AIIMS CAPFIMS Approach road project in village Maidangarhi & Satbari. The last hearing in the case was held on 10.12.2024. The outcome of the court case will be informed to the committee.
- e. The committee was updated on progress of case that a contempt petition Civil Diary-No.21740 of 2024 in W.P.(C) 4677/1985 titled as Delhi Nature Society vs Rajesh Kumar Kaushal has been filed before Hon'ble Supreme Court of India acting violation of provisions of Van (Sanrakshan Evam Samvardhan) Adhiniyam, 1980 by CPWD in Buddha Jayanti Park, New Delhi falling in Central Ridge. The last hearing in the case was held on 07.11.2024. The matter is sub-judice and the outcome of the court case will be informed to the committee accordingly.

The Committee was informed that, as per a letter dated 10.12.2024 from the DCF(West) to the Director General of CPWD, Deputy Director (Horticulture) CPWD and Executive Engineer CPWD, name of erring officials were sought again regarding violation of Van (Sanrakshan Evam Samvardhan) Adhiniyam, 1980 for offence at Budha Jayanti Park. Since no reply has been received till date, it was again recommended to pursue the matter with DG, CPWD for getting names of erring officials for violations. The copy may be provided to Secretary, MoHUA, GOI and to RO, Lucknow. In this respect, the relevant provisions of Van (Sanrakshan Evam Samvardhan) Adhiniyam, 1980, is reproduced:

- "..3B. Offences by the Authorities and Government Departments--(1) Where any offence under this Act has been committed –
- (a) by any department of Government, the head of the department; or
- (b) by any authority, every person who, at the time the offence was committed, was directly in charge of, and was responsible to, the authority for the conduct of the business of the authority as well as the authority;

shall be deemed to be guilty of the offence and shall be liable to be proceeded against and punished accordingly"

f. The committee further recommended that Department of Forests & Wildlife, GNCTD and Regional Office would take adequate action in this matter and other cases of encroachment/violation under the Acts as per relevant provision of the Acts and the Rules.

[Action: RO, DoFW, GNCTD].

#### Agenda Item No. 5 - Section 20 Notification

- a. The committee recommended to expedite the process of notification under section-20 of IFA, 1927. Status is placed at Annexure-C.
- b. The committee asked DDA to provide requisite details at an early date.
- c. The committee recommended that APCCF & HoD, Department of Forests & Wildlife, GNCTD, should hold a meeting with Secretary (Revenue) cum Divisional Commissioner, to expedite the tattima proceedings in cases of khasras having multiple divided ownership.

[Action: GNCTD].

The meeting ended with a vote of thanks to the Chair and the Participants

(Ankit Kumar, IFS) Dy. Conservator of Forests (P&M)

F.No.1(2497)/Legal/HQ/20-21/Pt3 /78/7-35

Dated: To,

- Director General, Forest Survey of India, Kaulagarh Road, P.O, IPE Dehradun-248195.
- 2. Additional Chief Secretary (Revenue) /Divisional Commissioner, 5- Sham Nath Marg, Prema Kunj, Civil Lines, Delhi, 110054
- Commissioner of Police, Office of the Commissioner of Police, Delhi, Police Headquarters, Jai Singh Road, New Delhi 110001.
- 4. Vice Chairman DDA, B Block, 1st Floor, Vikas Sadan, New Delhi-110073.
- 5. Principal Secretary (E&F), Govt. of NCT of Delhi, C-Wing, DelhiSecretariat.
- Deputy Director General of Forests, Regional Office, Lucknow, Ministry of Environment, Forest & Climate Change
- 7. Director General of Forests, Indian Council Forestry Research & Education (ICFRE), Dehradoon Uttrakhand- 248006.
- 8. APCCF & HoD, Department of Forests and Wildlife, Govt. of NCT of Delhi.
- 9. CCF (A), Department of Forests and Wildlife, Govt. of NCT of Delhi
- 10. The Head, Silviculture and Forest Management Division, Forest Research Institute, Dehradoon-248006.
- 11. Deputy Commissioner (South), South Delhi, M.B. Road, Saket, New Delhi-
- 12. Deputy Commissioner (New Delhi), New-Delhi, District Magistrate Office New

- Delhi, 12/1, Jam Nagar House, Sahajahan Road, New Delhi 110011.
- 13. Deputy Commissioner (South-East), Old Gargi College Building, Lajpat Nagar-IV New Delhi -110024.
- 14. Chief Engineer (I&FC), Zone-1 & Zone II, L.M. Bund Office Complex, Shastri Nagar, Delhi 110031.
- 15. Forest Settlement Officer/ ADM(South/South West/HQ), GNCTD, M.B. Road, Saket, New Delhi-110068.
- Director (Admin/ Head of Office/ Law/ Rehabiliation/ Land/ Board/ BVK/ CS/ SUR/ Allotment), Delhi Urban Shelter Improvement Board, Punarwas Bhawan, I.P. Estate, New Delhi-110002
- 17. DCF (P&M/South/West/Central), Department of Forests and Wildlife, Govt. of NCT of Delhi.

### Copy for information to:

- PS to Director General Forest, MoEF&CC, Jal Wing, 4<sup>th</sup> Floor, MoEF&CC, Indira Paryavaran Bhawana, Jorbagh Road, New Delhi-110003.
- 2. PPS to Chief Secretary, Delhi Secretariat, IP Estate, NewDelhi.

(Ankit Kumar, IFS)

Dy. Conservator of Forests (P&M)

Annexure- A

# DEPARTMENT OF FORESTS & WILDLIFE GOVERNMENT OF NCT OF DELHI

A-BLOCK, 2<sup>ND</sup> FLOOR, VIKAS BHAWANI.P.ESTATE, NEW DELHI-110002

Time:03:00 PM 16. 12.2024 Date:

### 16th MEETING OF OVERSIGHT COMMITTEE UNDER CHAIRMANSHIP OF DGF &SS. MOEFCC ON 06.11.2024 AT 3:00PM

#### ATTENDANCE SHEET

S. No.	Name	Department & Designation
1.	Sh. S. Rajesh	IGF, MOEFCC (FPD)
2.	Sh. Sanjay Kr. Chauhan	AIGF, MOEFCC (FPD)
3.	Smt. Prachi Gargwar	DIG, RO, Lko
4.	Smt. Richa Misra	Head Silviculture, FRI
	Oh O O 1/	ADOOF OUL DE DECIM

5.	Sh. S.S. Kandpal	APCCF & HoD, DoFW
6.	Sh. Saurabh Sharma	CF, DoFW GNCTD
7.	Sh. Jabestin A.	DCF (HQ), DoFW, GNCTD
8.	Sh. Ankit Kumar	DCF(P&M), DoFW, GNCTD
9.	Sh. Rahul Saini	ADM/FSO (SOUTH)
10.	Sh. Ashok Vishnoi	Add. DCP /South District, Delhi Police
11.	Sh. S.K. Meena	DDA, Dy. Director (Horticulture)
12.	Sh. Vijendra Kumar	ADM, DDA
13.	Sh. Ajay Kadian	Director, DDA

# Annexure-B

SL. No.	Village	Total encroachment identified as on 05.04.2019 (ha)	Total encroachment removed from 2019 till date (Ha)	Encroachment Left (Ha)	Division
1	Aaya Nagar	14.5	1.73	12.77	South
2	Chhattarpur	21.3	0.32	20.98	South
3	Nebsarai	22.29	8.2	14.09	South
4	Sahoorpur	20.07	4.51	15.56	South
5	Devli	38.16	0.004	38.16	South
6	Asola	56.91	18.74	38.17	South
7	Bhatti	40.27	1.77	38.50	South
8	Maidangarhi	6.67	2.85	3.82	South
9	Saidulajab	9.2	0.41	8.79	South
10	Satbari	15.3	5.02	10.28	South
11	Jaunapur	24.2	12.7	11.50	South
12	Deramandi	33.6	20.75	12.85	South

13	Tughlakabad	33.9	2.5	31.40	South
14	Pulpehladpur	20.7	0.42	20.28	South
15	Rajokri	18.05	3.87	14.18	West
16	Rangpuri	20.7	6.323	14.63* (Typo error in previous minutes)	West
17	Mahipalpur	1.40	0	1.40	West
18	Ghitorni	1.39	1.29	0.10	West
	Total	398.61	91.15	307.46	

Annexure-C

# Status of Notification under section 20 of the Indian Forest Act, 1927.

### Southern Ridge

Phase 1	<ul> <li>All the khasras meeting the following criteria were identified in the first phase: free from encroachment, with no pending Tattima proceedings, and no pending litigation before Courts, Forest Settlement Officer (FSO), or Appellate Authority.</li> <li>Phase-I constitute approximately 3630.04 ha &amp; 58.4% area of Southern Ridge</li> <li>Final notifications under section 20 in respect of 2 villages have been issued under Phase-I comprising a total area of 96.16 ha. Additional area of 3526.98 ha in 13 villages is proposed for notification.</li> <li>Current status: File has been returned by DDA on 21.11.2024 mentioning, scanned file is retained in the office of DD/LM/SZ and original file is returned to DoFW.</li> <li>The comments of DDA are awaited.</li> <li>DCF(S) &amp; DCF(W) are preparing the file for submission to State Govt for approval.</li> </ul>
Phase 2	<ul> <li>Those khasras have been identified where there are encroachment, but no litigations are pending before FSO and Appellate Authority, those khasras where Tattima proceedings are not required/pending &amp; those Khasras which were left during phase 1 due to certain reasons are taken up in phase II.</li> <li>Khasras in Phase-II constitute approximately 1594.52 ha &amp; 25.71% area of Southern Ridge</li> <li>Current status: The file is currently being prepared for resubmission.</li> </ul>

Phase 3	<ul> <li>All the khasras where rights and concessions are yet to be settled by FSO and Appellate Authority. Those khasras where Tattima proceedings are yet to be completed by Revenue Department, will be taken up for notifications after the completion of all required action by FSO and Revenue Department in due course of time.</li> <li>Khasras in Phase-III constitute approximately 982.34 ha &amp; 15.8% area of Southern Ridge.</li> </ul>
---------	--

Northern Ridge  Phase I - 123.57 Ha.  Phase I final notification of Northern Ridge (All the khasras satisfying certain conditions i.e., Free from encroachment; No pending Tattima proceedings; and No pending litigation before Courts, Forest Settlement Officer (FSO) and Appellate Authority)  The file was returned by the Revenue Department raising query regarding khasra numbers proposed in the draft final notification while preliminary notification under section 4 of IFA, 1927 was as per boundary details, stating that this might raise disputes in respect of demarcation.  Current status: The file is currently with DCF(Central) for their comments on the submission from the Revenue Department.  Vide letter dated 26.11.2024, written by DCF(C) to DDA, for seeking comments on draft notification of Northern Ridge.  The joint demarcation on the ground by the Revenue Department and the concerned land-owning agencies is pending.  Phase II-  Final notification of Northern Ridge (where there are encroachments have been identified where no litigations are pending before FSO and Appellate Authority, Khasras which were left during phase 1 due to certain reasons and Khasras for which Tattima proceedings are not required) for approximately 7.057 Ha.  Current status: The file is being prepared by DCF (Central)	Name of	
Northern Ridge  Phase I - 123.57 Ha.  Phase I final notification of Northern Ridge (All the khasras satisfying certain conditions i.e., Free from encroachment; No pending Tattima proceedings; and No pending litigation before Courts, Forest Settlement Officer (FSO) and Appellate Authority)  The file was returned by the Revenue Department raising query regarding khasra numbers proposed in the draft final notification while preliminary notification under section 4 of IFA, 1927 was as per boundary details, stating that this might raise disputes in respect of demarcation.  Current status: The file is currently with DCF(Central) for their comments on the submission from the Revenue Department.  Vide letter dated 26.11.2024, written by DCF(C) to DDA, for seeking comments on draft notification of Northern Ridge.  The joint demarcation on the ground by the Revenue Department and the concerned land-owning agencies is pending.  Phase II-  Final notification of Northern Ridge (where there are encroachments have been identified where no litigations are pending before FSO and Appellate Authority, Khasras which were left during phase 1 due to certain reasons and Khasras for which Tattima proceedings are not required) for approximately 7.057 Ha.	Ridae	Sialus
Phase I final notification of Northern Ridge (All the khasras satisfying certain conditions i.e., Free from encroachment; No pending Tattima proceedings; and No pending litigation before Courts, Forest Settlement Officer (FSO) and Appellate Authority) The file was returned by the Revenue Department raising query regarding khasra numbers proposed in the draft final notification while preliminary notification under section 4 of IFA, 1927 was as per boundary details, stating that this might raise disputes in respect of demarcation.  Current status: The file is currently with DCF(Central) for their comments on the submission from the Revenue Department.  Vide letter dated 26.11.2024, written by DCF(C) to DDA, for seeking comments on draft notification of Northern Ridge. The joint demarcation on the ground by the Revenue Department and the concerned land-owning agencies is pending.  Phase II-  Final notification of Northern Ridge (where there are encroachments have been identified where no litigations are pending before FSO and Appellate Authority, Khasras which were left during phase 1 due to certain reasons and Khasras for which Tattima proceedings are not required) for approximately 7.057 Ha.		•
<ul> <li>Phase I final notification of Northern Ridge (All the khasras satisfying certain conditions i.e., Free from encroachment; No pending Tattima proceedings; and No pending litigation before Courts, Forest Settlement Officer (FSO) and Appellate Authority)</li> <li>The file was returned by the Revenue Department raising query regarding khasra numbers proposed in the draft final notification while preliminary notification under section 4 of IFA, 1927 was as per boundary details, stating that this might raise disputes in respect of demarcation.</li> <li>Current status: The file is currently with DCF(Central) for their comments on the submission from the Revenue Department.</li> <li>Vide letter dated 26.11.2024, written by DCF(C) to DDA, for seeking comments on draft notification of Northern Ridge.</li> <li>The joint demarcation on the ground by the Revenue Department and the concerned land-owning agencies is pending.</li> <li>Phase II-</li> <li>Final notification of Northern Ridge (where there are encroachments have been identified where no litigations are pending before FSO and Appellate Authority, Khasras which were left during phase 1 due to certain reasons and Khasras for which Tattima proceedings are not required) for approximately 7.057 Ha.</li> </ul>		Phase I - 123.57 Ha.
		satisfying certain conditions i.e., Free from encroachment; No pending Tattima proceedings; and No pending litigation before Courts, Forest Settlement Officer (FSO) and Appellate Authority)  The file was returned by the Revenue Department raising query regarding khasra numbers proposed in the draft final notification while preliminary notification under section 4 of IFA, 1927 was as per boundary details, stating that this might raise disputes in respect of demarcation.  Current status: The file is currently with DCF(Central) for their comments on the submission from the Revenue Department.  Vide letter dated 26.11.2024, written by DCF(C) to DDA, for seeking comments on draft notification of Northern Ridge.  The joint demarcation on the ground by the Revenue Department and the concerned land-owning agencies is pending.  Phase II-  Final notification of Northern Ridge (where there are encroachments have been identified where no litigations are pending before FSO and Appellate Authority, Khasras which were left during phase 1 due to certain reasons and Khasras for which Tattima proceedings are not required) for approximately 7.057 Ha.

Name of Ridge	Total Area (Ha)	Status
South Central Ridge	Phase 1- 626	<ul> <li>The file has been returned by the Revenue Department, along with a list of cases pending in the court of FSO/ADM (South District) and a query regarding khasra numbers. As the preliminary notification under Section 4 of the IFA, 1927, does not include information about the khasras; it was only notified by boundary description.</li> <li>These villages have been urbanized and the land owning agency is the DDA.</li> <li>Current status: Vide email dated 13.09.2024 from DDA, out of 7 villages in South Central Ridge, comments have been received for only 3 villages i.e. Adhchini, Ber Sarai &amp; Katwaria.</li> <li>Comments on remaining 04 villages i.e. Lado Sarai, Ladha Sarai, Masoodpur &amp; Mehrauli are still pending from DDA.</li> <li>The file is currently being prepared for resubmission once the comments from the DDA are received.</li> <li>The joint demarcation on the ground by the Revenue Department and the concerned landowning agencies is pending.</li> </ul>

Name of Ridge	Total Area (Ha)	Status
Central Ridge	1006.32	Current status: The file is currently being prepared for submission.

Name of Ridge	Total Area (Ha)	Status
Nanak Pura Ridge	8.3ha.	<ul> <li>File was returned by Revenue Department on 09.01.2024 stating that DoFW may issue preliminary notification under Section-4 of IFA, 1927 by khasra no. and inviting claims and objections thereafter before issuing notification under section 20 of IFA, 1927.</li> <li>Comments received from DDA:</li> <li>The plan which has been superimposed on Google Map is not correct and does not correspondence to</li> </ul>

the list of khasra no. provided.

- · Land to be notified is L&DO land.
- The L&DO land measuring 18 Acres (7.2ha)of Nanakpura has been transferred vide Notification No. 1810 dt. 12.07.1974
- The land measuring 06.00 Acres (2.4ha) of Nankpura (Shahji Market) has also been transferred vide notification no. 4719 dt. 21.08.1975 to DDA, the said land or any portion thereof as may be so required, at the disposal of Central Govt.

Current status: Layout map received from L&DO on 23.09.2024. File is being prepared for resubmission.

 The joint demarcation on the ground by the Revenue Department and the concerned land-owning agencies is pending.

# IN THE HIGH COURT OF DELHI AT NEW DELHI EXTRAORDINARY CIVIL WRIT JURISDICTION W.P.(C) 9965/2016.

### IN THE MATTER OF:

**DEVINDER** 

... PETITIONER

**VERSUS** 

THE LT. GOVERNOR & ORS.

... RESPONDENTS

### CONT.CAS(C) 1065/2016.

SURJEET KUMAR

... PETITIONER

**VERSUS** 

KEWAL KUMAR SHARMA & ORS

... RESPONDENTS

**NEXT DATE OF HEARING: 08.01.2024** 

### **INDEX**

S.NO.	PARTICULARS	PAGES
1.	STATUS REPORT ON BEHALF OF THE RESPONDENT.	1-14
2.	ANNEXURE – A  REPORT ON ENCROACHMENT DRIVE  ON KHASRA NO. 134 IN VILLAGE  NEBSARAI.	15-22
3.	ANNEXURE - B  WEEK WISE ENCROACHMENT  REMOVAL PLAN.	23-26

PROOF OF SERVICE. 4.

27

DATE: 08.01.2024 NEW DELHI

SATYAKAM

Additional Standing Counsel (Civil) Government of National Capital

Latyal a FixED BY:

Territory of Delhi

90/77 A, Second Floor, Right Side, Malviya Nagar New Delhi-110 017, (M): +919868219633 Court Clerk 96432-38429 Office 011-40041052

Email: satyakamassociate@gmail.com

# IN THE HIGH COURT OF DELHI AT NEW DELHI W.P.(C). No. 9965/2016

### IN THE MATTER OF:-

Devinder

.....PETITIONER

Vs.

Lt. Governor & Ors.

....RESPONDENTS

### STATUS REPORT IN RESPECT OF SECTION- 20 of IFA, 1927 OF DELHI RIDGE

- That through notification dated 24.05.1994 under section 4 of IFA, 1927 approximately 7777 hectares of Delhi Ridge land in four locations with specified boundaries was notified as Reserve Forest.
- That additional 7 Ha of ridge land was notified as Reserve Forest vide notification dated 19.03.1996 under Section 4 of IFA 1927.
- 3. That the total notified Reserve Forest area in Delhi ridge is 7784 ha :-

Northern Ridge

87 ha.

Central Ridge

854 ha.

8

South Central Ridge (Mehrauli)

626 ha.

Southern Ridge

6200 ha.

Nanak pura Ridge

7 Ha.

Total

7784 ha

- 4. That Notified Ridge Land is managed by multiple agencies in Delhi as per the records of Department of Forest and Wildlife, GNCTD. The details regarding management with respect to each notified ridge, area wise are as below:
- NORTHERN RIDGE:

M

Area (in Hectares)
73 Ha.
11 Ha.
3 Ha.
87 Ha.

# CENTRAL RIDGE

Ridge Managing Agency	Area (in Hectares)
Forest Department	423 Ha.
Army (Signal Regiment)	202 Ha.
DDA	85 Ha.
CPWD (Budha Jyanti & Bhagwan Iahavir Vanasthali)	37 На.
NDMC (Talkatora Garden)	25 Ha.
MHA	6 Ha.
MCD	3 Ha.



Northern Railways	11 Ha.	
Area allotted by L&DO	70 Ha.	
Total	864 Ha.	

# SOUTH CENTRAL RIDGE

Ridge Managing Agency	Area (in Hectares)
DDA	626 Ha.
Total .	626 Ha.

# SOUTHERN RIDGE

Ridge Managing Agency	Area (in Hectares)
Forest Department	6200 Ha.
Total	6200 Ha.

• The entire 7 Ha of Nanankpura Ridge is under the management of DDA.

9

- That in year 1994 in pursuance of Section-4 of the Indian Forest Act, 1927 the Lt. Governor, NCT of Delhi declared all forest land and wastelands over which government has the proprietary right as 'Reserve Forest'.
- 6. That in year 1996 in pursuance of the directions of the Hon'ble Supreme Court of India in WPC No. 4677/1985 "MC Mehta Vs. UoI & Ors.", and in pursuance of section 154 of Delhi Land Reforms Act, 1954 the Lt. Governor of NCT of Delhi declared the uncultivated land of Goan Sabha situated in Southern Ridge as surplus land and excluded to be vested in Goan Sabha and placed it at the disposal of Forest Department, GNCTD for the purpose of creation of 'Reserve Forest'.
- That the Hon'ble National Green Tribunal, Principal Bench while disposing O.A. No. 58/2013 "Sonya Ghosh Vs. GNCTD & Ors.", gave the following directions through judgment dated 15.01.2021:

"16. In view of above, we direct that the Delhi Government through the Chief Secretary, Delhi to ensure that requisite Notification under Section 20 of the Indian Forest Act, 1927 is issued within three months in respect of the area about which there is no controversy. Further actions to be taken by the Delhi Government may include suitable protection by fencing/wall and vigilance. Identification of the remaining area and action plan for removing the encroachments be ensured within next three months. Execution of the action plan will be primarily under the Chief Secretary Delhi, who is also the Chairman of the Ridge Management Board."

 That the following steps have been taken by this department for final notification of Southern Ridge under section 20 of Indian Forest Act, 1927:

# Status of Phase-I (3623.14 ha and 58.4% area of southern ridge):

 That in compliance of the directions of Hon'ble NGT, all the khasras satisfying following conditions were identified in the first phase:



- a. Free from encroachment;
- b. No pending Tattima proceedings; and
- No pending litigation before Forest Settlement Officer (FSO) and Appellate Authority
- Out of 19 villages in southern ridge, final notifications under section 20 in respect of 2 villages have been issued under Phase-I comprising a total area of 96.16 ha, with approval of the Hon'ble Lt. Governor, GNCTD before 08.11.2023:

SI.	Villag e	Area notified in Phase-I	Details of Notification
1.	Chhattarp	14.29 Ha	Notification No. F. No. 34/DCF(S)/Notification/Chattarpur/2020-21/9682-91dated 20.01.2022.
2.	Rangpuri	81.87 Ha	Notification No. F. No. 2(309)/DCF(W)/Final Notification/Rangpuri/2020-21/9707-15 dated 20.01.2022.

That the notification u/s 20 of Indian Forest Act, 1927 (IFA, 1927) of additional area of 3526.98 ha of 13 villages has been submitted for approval of Hon'ble Lieutenant Governor after concurrence of Law and Revenue Department in compliance of directions of Hon'ble High court dated 08.11.2023. The details of villages with area in hectares is as follows:

SL.	Village	Phase 1

0

No.		Total Area (in Ha)	Area sent for phase I Notification (in Ha)	Status for phase 1 Notification
	Tughlakabad	544.84	401.78	File under Submission
	Rajpur khurd	5.61	4.84	of the Hon'ble Lt. Governor.
	Dera Mandi	1090.36	671.58	File submitted by DoFW on 12.12.2023
	Satbari	143.15	54.70	
	Jaunapur	327.53	217.4	
	Maidangarhi	423.04	277.8	
	Nebsarai	49.36	9.26	
	Ayanagar	343.18	255.21	
	Asola	775.48	608.9	
	Bhatti	1119.67	798.92	
	Sahoorpur	276.66	2.80	
	Rajokari	277.67	220.47	
	Ghitorni	61.30	2.9	
	TOTAL	1 7 m	3526.98	



### Status of phase-II (1593.67 ha & 25.7% area of Southern ridge):

- That for second phase, those khasras have been identified where no litigations are pending before FSO and Appellate Authority & Tattima proceedings are not required/pending under Delhi Land Reforms Act, 1954(DLR Act, 1954).
- That a proposal is being prepared for notification of 1593.67 ha under phase- II for 18 villages in Southern Ridge for obtaining comments of Revenue Department, GNCTD.
   Details of villages with area in hectares is as follows:

		Total Area in Hectares	100 to 10	ified area hectares)
Sl. no.	Name of village		Area sent for phase 2 Notification (in Ha)	Status for phase 2 Notification
1	Asola	775.48	71.19	File is being prepared
2	Ayanagar	343.18	76.75	
3	Bhatti	1119.67	30.16	
4	Chattarpur	50.24	29.2	



	Dera Mandi	1090.36	149.11	
	Devli	480.07	450.26	
,	Jaunapur	327.53	90.6	
3	Maidangarhi	423.04	65.35	
9	Nebsarai	49.36	24.49	
0	Pul Pehladpur	59.96	20.9	
1	Sahoorpur	276.66	254.18	
12	Saidulajaib	34.89	18.8	
13	Satbari	143.15	79.33	
14	Tughlakabad	544.84	61.45	
15	Ghitorni	61.30	57.9	
16	Rajokri	150.08	46.18	



Total			1593.67	
18	Mahipalpur	7.71	3.13	1
17	Rangpuri	277.67	64.15	

- Status of Phase-III (983.19 & 15.8% area of Southern ridge)- In third phase (remaining 15.8% southern ridge), all the khasras where rights and concessions are yet to be settled by FSO and Appellate authority & Tattima proceedings are yet to be completed by Revenue Department will be taken up for notifications after the completion of all required action by FSO and Revenue Department in due course of time.
- That the following steps has been taken by this department for final notification of Central Ridge under section 20 of Indian Forest Act, 1927:
- That, in phase I, proposal for notification of area which has already been demarcated on ground and handed over against approx 864 ha mentioned in notification of 1994 and is in possession of Department of Forest and Wildlife on ground, is being prepared after including all the rights accepted by FSO and Appellate Authority. The proposal will be submitted for concurrence of Law and Revenue departments before submission for approval of Hon'ble LG, NCT of Delhi.
- That the proposal for notification of rest of the area will be moved in Phase- II after incorporating all the comments of Ridge managing agencies & orders of Hon'ble Supreme Court and FSO/Appellate Authority and same shall be placed for approval of Hon'ble Lieutenant Governor after concurrence of Law Department and Revenue Department.



 That the following steps has been taken by this department for final notification of South Central Ridge under section 20 of Indian Forest Act, 1927:

Name of Ridge	Total Area	Area for Notificat ion (in Ha)	Status of Notification
South Central Ridge	626 Ha	626 Ha	File has been submitted to DDA & Revenue Department for seeking comments/ concurrence over draft notification on 14.12.2023.

10. That the following steps has been taken by this department for final notification of Northern Ridge under section 20 of Indian Forest Act, 1927:

Name of Ridge	Total Area	Area proposed for phase 1 notification (in Ha.) (land with no encroachmen t/ litigation)	Status of Notification	Area for phase 2 Notification (in Ha)	Status of Notification
		Phase I	P	hase II	



Norther n Ridge	130.5 Ha	123.57	File submitted for seeking comments / concurren ce of Revenue Departme nt over draft notificatio n on 14.12.202 3.	7.049 Ha.	For phase II, proposal for notification is being prepared for remaining areas after including rights and concessions admitted in cases decided by FSO/Appellate authority and shall be submitted for approval of Hon'ble Lieutenant Governor after obtaining concurrence of Law and Revenue Departments.
--------------------	-------------	--------	--	-----------	--

11. That the following steps has been taken by this department for final notification of Nanak Pura Ridge under section 20 of Indian Forest Act, 1927:

Name of Ridge	Tota l Are a	Area propose d for notificat ion	Status of Notification
Nanak Pura Ridge	7 Ha	8.36 Ha	File with draft notification has been submitted on 14.12.2023 for seeking comments/ concurrence DDA & Revenue Department before obtaining approval of the Hon'ble LG, GNCTD for issuing notification u/s 20 IFA, 1927.



- 12. That the following steps are being taken by the Department for Encroachment Removal from Southern Ridge:
  - a. That the total encroachment of 398.61 ha has been recorded in southern ridge as per affidavit dated 05.04.2019 of Government of NCT of Delhi in matter O.A. No. 58/2013 in the case Sonya Ghosh vs Govt. of NCT of Delhi in Hon'ble NGT.
  - b. That after the last hearing fresh encroachments have been cleared from Southern Ridge over land admeasuring 0.16 hectares in the Khasra number 134 of village Nebsarai. The report of DCF (South) giving details of encroachment removal with photographs is annexed as Annexure A.
  - c. That the total encroachment of 85.60 Ha out of above mentioned total encroachment has been removed in Southern Ridge. The village wise detail of encroachments removed is as follows:

S L. N o.	Village	Total encroachment identified as on 05.04.2019 (ha)	Total encroachme nt removed from 2019 till date	Encroachmen t removed from 17.05.2023(in ha) to till date	Division
1	Aaya Nagar	14.5	1.531	0.041	South
2	Chhattarpur	21.3	0.283	0	South
3	Nebsarai	22.29	8.04	0.36	South
4	Sahoorpur	20.07	4.51	0	South
5	Devli	38.16	0.004	0	South
6	Asola	56.91	12.37	0	South
7	Bhatti	40.27	1.77	0	South



8	Maidangarh i	6.67	2.85	0	South
9	Saidulajab	9.2	0.41	0	South
10	Satbari	15.3	5.02	0	South
11	Jaunapur	24.2	12.7	0.33	South
12	Deramandi	33.6	20.75	0	South
13	Tughlakaba d	33.9	2.1	0	South
14	Pulpehladp ur	20.7	0.42	0	South
15	Rajokri	18.05	3.87	0	West
16	Rangpuri	20.7	6.07	0	West
17	Mahipalpur	1.4	0	0	West
18	Ghitorni	1.39	1.29	0.89	West
	Total	398.61	83.988	1.62	15.1

- d. That the encroachment in more than 100 ha shall be removed after vacation of orders of various Hon'ble courts for maintaining status quo. The Hon'ble Courts' directions for demarcation/ground verification shall be expedited for taking up encroachment removal in those matters. The list of all cases with stay orders has been submitted before this Hon'ble through previous affidavit dated 14.12.2023.
- e. Further Action Plan for removal of encroachment has been prepared and the encroachments have been categorized in the following three categories:
  - Khasras with Heavily built structures
  - Khasras with temporary structures (habitation and others)
  - Khasras with farm house and other structures

M

- f. That encroachments under category b and c with total area of 80.75 ha have been identified for early removal with required assistance of concerned DTFs (District Task Force headed by their respective District Magistrate) and afforestation/transplantation shall be undertaken by Department of Forest & Wildlife immediately after removal of encroachments.
- g. That weekly plans for encroachment removal have been prepared by West Forest Division and South Forest Division which is annexed as Annexure –B.
- h. Further, a meeting was held under the chairmanship of Director General & SS, GoI on 03.01.2024 to review the progress made in respect of directions of the oversight committee constituted by the Hon'ble National Green Tribunal through its judgment dated 15.01.2021 in OA No. "Sonya Ghosh vs. GNCTD & Ors.". In this meeting the DGF&SS has directed to expedite the encroachment removal to comply with directions of this Hon'ble Court.
- Furthermore, the meeting of the oversight committee is scheduled to be held in the month of January, 2024.
- j. It is submitted that since the Delhi Ridge Reserve Forest is under the management of different departments//agencies as mentioned above, and since the files for final notification have to be routed through multiple departments, such as, Revenue Department, Law Department, DDA etc., therefore, Hon'ble Court is requested to grant additional time of minimum four weeks for the preparation of rest of the draft notifications under section 20 of IFA, 1927 of Delhi Ridge Reserve Forest.

VIPUL PANDEY DCF (P&M)

# Report on encroachment removal drive on khasra no. 134 in village Nebsarai

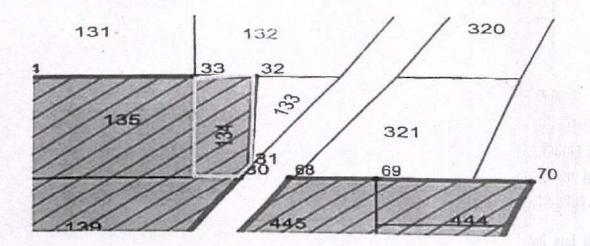
An encroachment removal drive has been conducted by Department on khasra no. 134 in village. Nebsarai which is Notified Reserve forest land as per notification F,10(42)-1/PA/DCF/93/2012-17(I) dated 24.05.1994, No. F.1 (29)PA/DCF/95 dated 04.04.1996 and order of 1988.

As per affidavit filed by Revenue Department on 05.04.2019 before Hon'ble NGT in the O.A. No. 58/2013 in the matter of Sonya Ghosh Vs. Govt. NCT of Delhi and map supplied by Revenue, this land is shown as encroachment in the form of unauthorized colony.


The area details of khasra is mentioned below-

SL. No.	Khasra no.	Village	Total Forest Area (Bigha- Biswa)	Area of Encroachment (Bigha- Biswa)	Encroachment removed (Bigha- Biswa)
1	134	Nebsarai	1-18	1-18	1-18 (0.16 ha)

Map supplied by Revenue Department of above khasra nos, is enclosed herewith.



DCF (South)
































### WEEK WISE ENCROACHMENT REMOVAL PLAN

### Week 1 Plan

Khasra	Village	Date
1783	Rajokari	22.01.2024
1595	Rajokari	
1596	Rajokari	24.01.2024
1571	Rajokari	
1572	Rajokari	

### Week 2 Plan

Khasra	Village	Date
1351	Rajokari	29.01.2024
1355	Rajokari	
1353	Rajokari	
1356	Rajokari	31.01.2024
1352	Rajokari	
1511	Rajokari	
1536	Rajokari	02.02.2024
1242	Rajokari	

### Week 3 Plan

Khasra	Village	Date
1258	Rajokari	05.02.2024
1259	Rajokari	
1260	Rajokari	07.02.2024
1265	Rajokari	
1266	Rajokari	09.02.2024
1230	Rajokari	

### Week 4 Plan

Khasra .	Village	Date
1160	Rajokari -	12.02.2024
1241 .	Rajokari	
1547/2	Rajokari	14.02.2024
1568	Rajokari	
2051	Rajokari	16.02.2024
2057	Rajokari	

### Week 5 Plan

Khasra	Village	Date
1585	Rajokari	19.02.2024
1587	Rajokari	
1791	Rajokari	21.02.2024
1798	Rajokari	

Allink

### WEEK WISE ENCROACHMENT REMOVAL PLAN

#### Week 1 Plan

Khasra	Village	Date
1825	Rangpuri	26.02.2024
1012/2	Rangpuri	
1797	Rangpuri	
1829	Rangpuri	28.02.2024
1827	Rangpuri	
1418	Rangpuri	
1468	Rangpuri	01.03.2024
1038	Rangpuri	

### Week 2 Plan

Khasra	Village	Date
1469	Rangpuri	04.03.2024
1477	Rangpuri	
1063	Rangpuri	06.03.2024
1060	Rangpuri	
1053	Rangpuri	08.03.2024
1422	Rangpuri	

### Week 3 Plan

Khasra	Village	Date		
1259	Rangpuri	11.03.2024		
899	Rangpuri			
1812	Rangpuri			
1814	Rangpuri	13.03.2024		
1072	Rangpuri			

Allink

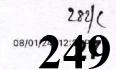
### WEEK WISE ENCROACHMENT REMOVAL PLAN

### Week 1 Plan

Khasra	Village	Date		
607	Ghitorni	15.03.2024		
628	Ghitorni			
575	Ghitorni	18.03.2024		
630	Ghitorni			

Allink

Week No.	Date of Encroac hment Removal	Khasra No.	Total Area		Forest Area		Area to be freed from Encroachment		Type of Encroachment
			Bigha	Biswa	Bigha	Biswa	Bigha	Biswa	
1 13.01.24	12.01.24, 13.01.24, 15.01.24,	1513	8	6	8	6	8	6	Farmhouse and other small encroachments
	16.01.24	1515	1	15	1	15	1	15	Farmhouse and other small encroachments
2 18.01.2 19.01.2	17.01.24, 18.01.24, 19.01.24,	733	8	16	8	16	8	16	Farmhouse and other small encroachments
	20.01.24	750	1	1	1	1	1	1	Farmhouse and other small encroachments
		752	2	18	2	18	2	18	Farmhouse and other smal encroachments
Total /	Area		22	16	22	16	22	16	





satyakam associate <satyakamassociate@gmail.com>

# Proof of Service: AFFIDAVIT being filed in the matter of W.P.(C) 9965/2016 - "DEVINDER Vs. LT. GOVERNOR, GNCTD AND ORS

1 message

satyakam associate <satyakamassociate@gmail.com>

Mon, Jan 8, 2024 at 12:27 PM

To: g.narayanoffice@gmail.com, adityanarayanprasad@gmail.com, Madan Lal Sharma <madanlal.ml@gmail.com>

Dear sir/ ma'am,


Please find attached documents being filed in the captioned matter.

Yours Sincerely,

Satyakam Advocate Additional Standing Counsel, Government of National Capital Territory of Delhi.

#### Address:

90/77A, Second Floor, Right Side, Malviya Nagar, New Delhi-110017 (**Office**) **Mobile Phone Nos.**: +919868219633 (Mobile); +919811429633 (Tablet); +919643238443 +919643238429; Landline Phone No.:01140041052(**Office**)



# BEFORE THE HON'BLE HIGH COURT DELHI

W.P.(CIVIL). No. 9965/2016

IN THE MATTER OF:

DEVINDER

.....PETITIONER

**VERSUS** 

LT. GOVERNOR, GNCTD & Ors.

....RESPONDENTS

# ADDITIONAL AFFIDAVIT IN COMPLIANCE OF HON'BLE HIGH COURT ORDER DATED 08.11.2023

ITS MOST RESPECTFULLY SHOWETH:

1. That I Amit Anand S/o Arun Kumar aged about 39 years, posted as the Deputy Conservator of Forests (P&M), Department of Forest & Wildlife, Govt. of NCT of Delhi, being well conversant with the facts and as such duly authorized in my official capacity to swear the present affidavit.

It is most respectfully and humbly stated that the deponent of the present affidavit has the utmost regard and respect for the majesty of the Hon'ble Court and has in the past, as also in

Or Julia

the present instance done and will continue to do everything in its power to ensure compliance of the directions issued by this Hon'ble Court.

- 3. That the present affidavit is being filed in continuation of affidavit dated 14.12.2023 filed in compliance of this Hon'ble High Court order dated 08.11.2023.
- 4. It is humbly submitted that the paragraph no. 36 of initial affidavit may be read as follows:
  - "36. That the action plan for removal of encroachments in southern ridge has been divided into three categories for early and effective actions.
  - 1. Khasras with Heavily built structures
  - 2. Khasras with temporary structures(habitation and others)
  - 3. Khasras with farm house and other structures

A list of khasras with encroachments under category b and c with total area of 80.75 ha identified for early removal is annexed at Annexure- XIII. Encroachments shall be removed with required assistance of concerned DTFs (District Task Force headed by their respective District Magistrate) and afforestation/transplantation shall be undertaken by Department of Forest & Wildlife immediately. These identified

encroachments shall be removed within 6 (Six) months and action taken report with respect to encroachment removal shall be submitted to the Hon'ble Court on fortnightly basis."

5. It is humbly submitted that the deponent has the highest respect and regard for the orders of this Hon'ble Court. The present affidavit is being placed before this Hon'ble Court for its consideration and further directions, if any.

! 'antified the deponent whe

DEPONENT

#### **VERIFICATION: -**

J. 4 DEC 2023

Verified at New Delhi on this \_\_\_\_ day of December, 2023 that the contents of this affidavit are true and correct on the basis of the information derived from the records available with this Department and nothing has been concealed there from.



DEPONENT

Advocate
Advocate
Advocate
Advocate
Advocate
Advocate
Advocate
Advocate
Advocate
Advocate
Advocate
Advocate
Advocate
Advocate
Advocate
Advocate
Advocate
Advocate
Advocate
Advocate
Advocate
Advocate
Advocate
Advocate
Advocate
Advocate
Advocate
Advocate
Advocate
Advocate
Advocate
Advocate
Advocate
Advocate
Advocate
Advocate
Advocate
Advocate
Advocate
Advocate
Advocate
Advocate
Advocate
Advocate
Advocate
Advocate
Advocate
Advocate
Advocate
Advocate
Advocate
Advocate
Advocate
Advocate
Advocate
Advocate
Advocate
Advocate
Advocate
Advocate
Advocate
Advocate
Advocate
Advocate
Advocate
Advocate
Advocate
Advocate
Advocate
Advocate
Advocate
Advocate
Advocate
Advocate
Advocate
Advocate
Advocate
Advocate
Advocate
Advocate
Advocate
Advocate
Advocate
Advocate
Advocate
Advocate
Advocate
Advocate
Advocate
Advocate
Advocate
Advocate
Advocate
Advocate
Advocate
Advocate
Advocate
Advocate
Advocate
Advocate
Advocate
Advocate
Advocate
Advocate
Advocate
Advocate
Advocate
Advocate
Advocate
Advocate
Advocate
Advocate
Advocate
Advocate
Advocate
Advocate
Advocate
Advocate
Advocate
Advocate
Advocate
Advocate
Advocate
Advocate
Advocate
Advocate
Advocate
Advocate
Advocate
Advocate
Advocate
Advocate
Advocate
Advocate
Advocate
Advocate
Advocate
Advocate
Advocate
Advocate
Advocate
Advocate
Advocate
Advocate
Advocate
Advocate
Advocate
Advocate
Advocate
Advocate
Advocate
Advocate
Advocate
Advocate
Advocate
Advocate
Advocate
Advocate
Advocate
Advocate
Advocate
Advocate
Advocate
Advocate
Advocate
Advocate
Advocate
Advocate
Advocate
Advocate
Advocate
Advocate
Advocate
Advocate
Advocate
Advocate
Advocate
Advocate
Advocate
Advocate
Advocate
Advocate
Advocate
Advocate
Advocate
Advocate
Advocate
Advocate
Advocate
Advocate
Advocate
Advocate
Advocate
Advocate
Advocate
Advocate
Advocate
Advocate
Advocate
Advocate
Advocate
Advocate
Advocate
Advocate
Advocate
Advocate
Advocate
Advocate
Advocate
Advocate
Advocate
Advocate
Advocate
Advocate
Advocate
Advocate
Advocate
Advocate
Advocate
Advocate
Advocate
Advocate
Advocate
Advocate
Advocate
Advocate
Advocate
Adv

1 4 DEC 20231

## <u>List of Annexures</u>

Annexure-I	Order of Hon'ble High Court dated 08.11.2023
Annexure-II	Order of Hon'ble NGT dated 15.01.2023
Annexure-II A	notification dated 24.05.1994 and 19.03.1996
Annexure- III.	Notifications Chhattarpur & Rangpuri
Annexure - IV	Draft notification 13 villages of Southern Ridge
Annexure -V	List of villages with area for notification under phase- II
Annexure- VI	list of cases where claims are pending before the FSO
Annexure- VII.	List of cases pending before Appellate Authority
Annexure- VIII.	Khasras where Tattima proceedings
Annexure- IX	7 <sup>th</sup> meeting of oversight committee
Annexure-X.	A summary of proceedings in Hon'ble Supreme Court reg. Central Ridge
Annexure- XI.	village wise detail of encroachment
Annexure-XII	The village wise detail of encroachments removed.
Annexure- XIII	List of khasras identified for early removal
ANNEXURE -XIV	The list of all cases where stay has been granted

#### BEFORE THE HON'BLE HIGH COURT DELHI

W.P.(CIVIL). No. 9965/2016

#### IN THE MATTER OF:

DEVINDER

.....PETITIONER

**VERSUS** 

LT. GOVERNOR, GNCTD & Ors.

....RESPONDENTS

# AFFIDAVIT IN COMPLIANCE OF HON'BLE HIGH COURT ORDER DATED 08.11.2023

ITS MOST RESPECTFULLY SHOWETH:

1. That I Amit Anand S/o Arun Kumar aged about 39 years, posted as the Deputy Conservator of Forests (P&M), Department of Forest & Wildlife, Govt. of NCT of Delhi, being well conversant with the facts to the and as such duly authorized in my official capacity to swear the present affidavit.



 $Q_{\bullet}$ 

AMIT ANAMP, IFS

Dy. Conservator of Forest (P&M)

Department of Forest & Wildlife

Govt. of NCT of Delhi

A-Block, 2nd Floor, Vikas Bhawan

I.P. Estate, New Delhi-110002

in Yours and are a land

- 2. It is most respectfully and humbly stated that the deponent of the present affidavit has the utmost regard and respect for the majesty of the Hon'ble Court and has in the past, as also in the present instance done and will continue to do everything in its power to ensure compliance of the directions issued by this Hon'ble Court.
- 3. That the Hon'ble Court vide its order dated 08.11.2023 in this case has directed following:
  - "8. The NGT passed the order on 15.01.2021, since then more than 2 years and 10 months have elapsed and till date the concerned Chief Secretary has not taken any action, which shows complete disregard to the orders passed by the Court.
  - 9. Therefore, I am of the view that prima facie the Chief Secretary is in contempt of the order dated 15.01.2021 passed by the NGT and is liable to be prosecuted under Contempt of Courts Act, 1971.

10. As a last and final opportunity a period of two weeks are granted to comply with the order

2



dated 15.01.2021. If the said notification is not issued within 2 weeks from today, the Chief Secretary shall appear through VC on the next date of hearing.

status report including concrete steps, removal of encroachment, the land reclaimed from the entire ridge, the afforestation action taken in respect of the reclaimed land within 2 weeks from today with advance copies to the learned Amicus Curiae as well as Mr. Sharma, learned counsel for the petitioner."

The order of Hon'ble High Court dated 08.11.2023 is annexed as **Annexure-I**.

4. That the Hon'ble National Green Tribunal, Principal Bench, New Delhi vide its order dated 15.01.2021 in O.A. No. 58/2013 "Sonya Ghosh Vs. GNCTD & Ors.", has directed the following:



AMIT ANAMD, IFS
Dy. Conservator of Forest (P&M)
Department of Forest & Wildlife
Govt. of NCT of Delhi
A-Block, 2nd Floor, Vikas Bhawan
I.P. Estate, New Delhi-110002

"16. In view of above, we direct that the Delhi Government through the Chief Secretary, Delhi to ensure that requisite Notification under Section 20 of the Indian Forest Act, 1927 is issued within three months in respect of the area about which there is no controversy. Further actions to be taken by the Delhi Government may include suitable protection by fencing/wall and vigilance. Identification of the remaining area and action plan for removing the encroachments be ensured within next three months. Execution of the action plan will be primarily under the Chief Secretary Delhi, who is also the Chairman of the Ridge Management Board."

5. That in the above-mentioned order, an Oversight Committee has been constituted. The relevant part of order is as below:

"17. We direct constitution of an Oversight

Committee (OC) to be headed by DG Forest, MoEF&CC,

overnment of India with the Secretaries Revenue and

4

Dy. Conservator of Forest (P&M)
Department of Forest & Wildlife
Govl. of NCT of Delhi
A-Block, 2nd Floor, Vikas Bhewan
I.P. Estate, New Delhi-1100ff2

Forest, Delhi Govt., the PCCF, Delhi, the concerned Deputy Commissioners, Delhi and the nominees of Police Commissioner, Delhi and the Forest Survey of India, Dehradun as members. Main function of the OC will be to oversee progress with regard to the removal of encroachments from the Ridge, its protection by way of fencing/boundary wall and preparation of management plan for its restitution. The Committee will be free to co-opt any other authorities/Experts. The Nodal agency will be the PCCF, Delhi for coordination and compliance. First meeting of the Committee may be held within one month and thereafter review may be undertaken periodically preferably at least once in a month till the action plan is executed."

### Mandate of the Oversight Committee (OC)

- To oversee progress with regard to removal of encroachments from Ridge
- Its protection be way of fencing/ boundary wall and preparation of management plan for its restitution

AMIT ANALY, IFS

Dy. Conservator of Forest (P&M)

Department of Forest & Wildlife

Govt. of NCT of Delhi

Govt. of NCT of Delhi

A-Block, 2nd Floor, Vikas Bhawan

A-Block, 2nd Floor, Delhi-110002

I.P. Estate, New Delhi-110002

 The nodal agency will be the PCCF, Delhi for coordination and compliance.

## Composition of Oversight Committee (OC)

1	Director General Forest,	Chairman
	MoEF&CC	
2	Addl. Director General of	Co-opted Member (will act
	Forests (FC) MoEF&CC, Gol	as chairman in absence of
		DGF and SS)
3	Principal Secretary/	Member
	Secretary (Revenue), Govt.	
	of NCT of Delhi	
4	Principal Secretary/	Member
	Secretary (E&F), Govt. of	
	NCT of Delhi	
5	Director General (Forest),	Member
	Forest Survey of India,	
AI	Dehfadun	
1 34		

6

AMIT ANANE, IFS
Dy. Conservator of Forest & Wildlife
Department of Forest & Wildlife
Govl. of NCT of Dalhi
Govl. of NCT of Dalhi
and Floor, Vikas Bhawan

6	Principal Chief Conservator	Member (Nodal Agency)
	of Forests Govt. of NCT of	
	Delhi	
7	Special Commissioner of	Member
	Police	
8	Deputy Commissioner	Member
	(South)	
9	Deputy Commissioner	Member
	(South-West)	
10	Deputy Commissioner (New	Member
	Delhi)	
11	Deputy Commissioner	Member
	(South East)	

The order of Hon'ble NGT dated 15.01.2023 is annexed as Annexure-II.

6. That a total of seven meetings have been held of the above constituted Oversight Committee. The last meeting of committee was held on 14.11.2023.

of Of

AMIT ANAMO, IFS

Dy. Conservator of Forest (P&M)

Department of Forest & Wildlife

Govt. of NCT of Delhi


7. That the total area of all the ridges as per notification dated 24.05.1994 and 19.03.1996 (Annexure-II A) is given below:

S.no.	Ridge	Approx. area (in Ha.) as per notification*	Date of notification
1	Southern	6200	24.05.1994
2	Central	864	24.05.1994
3	South Central	626	24.05.1994
4	Nanakpura	7	19.03.1996
5	Northern	87	24.05.1994
	Total	7784	

\*Actual area may change as per ground verification and completion of process of settlement of rights and concession under provisions of Indian Forest Act, 1927



8



### Status of Final Notification U/S 20 of Indian Forest Act 1927:

#### i. Southern ridge:

- a. Status of Phase-I (3623.14 ha and 58.4% area of southern ridge):
- 8. That in compliance of the directions of Hon'ble NGT, all the khasras satisfying following conditions were identified in the first phase:
  - a. Free from encroachment;
  - b. No pending Tattima proceedings; and
  - c. No pending litigation before Forest Settlement Officer (FSO)
     and Appellate Authority
- These khasras in Phase-I constitute approximately 3623.14
   ha & 58.4% area of Southern Ridge.
- 10.That out of 19 villages in southern ridge, final notifications under section 20 in respect of 2 villages have been issued under Phase-I comprising a total area of 96.16 ha, with approval of the Hon'ble Lt. Governor, NCT of Delhi before 08.11.2023:



AMIT ANALYD, IFS

Dy. Conservator of Forest (P&M)

Department of Forest & Wildlife

Govt. of NCT of Delhi

Govt. of NCT of Delhi

A-Block, 2nd Floor, Vikas Bhawan

I.P. Estate, New Delhi-110002

SI.	Village	Area notified in Phase-I	Details of Notification
1.	Chhattarp	14.29 Ha	Notification No. F. No. 34/DCF(S)/Notification/Chattarpur/2020-21/9682-91dated 20.01.2022.
2.	Rangpuri	81.87 Ha	Notification No. F. No.  2(309)/DCF(W)/Final  Notification/Rangpuri/2020- 21/9707-15 dated  20.01.2022.

The notifications are annexed at Annexure- III.

11. That the notification u/s 20 of Indian Forest Act, 1927 (IFA, 1927) of additional area of 3526.98 ha in 13 villages has been

concurred by Law and Revenue Departments and has been esubmitted for approval of the Hon'ble Lt. Governor in

10



compliance of directions of Hon'ble High court dated 08.11.2023. The copy of draft notification submitted for approval is annexed as **Annexure - IV**.

12. That, upon final notification of areas mentioned in Annexure
IV, the Phase-I shall be completed.

## b. Status of phase-II (1,621 ha & 26% area of Southern ridge):

13. That for **second phase**, those khasras have been identified where no litigations are pending before FSO and Appellate Authority & Tattima proceedings are not required/pending under Delhi Land Reforms Act, 1954(DLR Act, 1954). The **second phase** covers approximately **26** % **of Southern Ridge** (1,621 ha).

14. That proposal is being prepared for notification of 1,621 ha under phase- II for 18 villages in Southern Ridge and shall be sent for concurrence by the Law Department, GNCTD before submission for seeking approval of Hon'ble Lt. Governor. List of villages with area in the backers enclosed as Annexure -V.

AMIT ANANC, IFS

Dy. Conservator of Forest (P&M)

Department of Forest & Wildlife

Govt. of NCT of Delhi

A-Block, 2nd Floor, Vikas Bhawan

I P Estate, New Delhi-110002

- c. Status of Phase-III (955.86 ha & 15.4% area of Southern ridge)
- southern ridge), all the khasras where rights and concessions are yet to be settled by FSO and Appellate Authority & Tattima proceedings are yet to be completed by Revenue Department, will be taken up for notifications after the completion of all required action by FSO and Revenue Department in due course of time.
- 16. That the list of cases where claims are pending before the FSO with village and khasra details is enclosed as **Annexure-VI**.

  The list of cases pending before Appellate Authority is enclosed as **Annexure-VII**.
- 17. That the list of khasras where Tattima proceedings (total area of 288 ha and approx 4% of Southern ridge) are pending has been annexed as **Annexure-VIII**.
- 18. That direction of Oversight committee in its 7th meeting held on 14.11.2023 for effective monitoring and time bound Constitution of actions required in areas falling in all the phases shall be complied with for early completion of all the three

12

stages of notification under section 20 of IFA, 1927. The minutes of 7<sup>th</sup> meeting of oversight committee dated 17.11.2023 is annexed as **Annexure-IX**.

#### ii. Central Ridge:

- 19.That the proposal is being prepared for notification of Central Ridge as per the directions of 7th meeting of Oversight Committee. Ridge managing agencies and FSO for Central Ridge have been requested to provide their comments for inclusion of all rights and concession in the final notification.
- 20. That Hon'ble Supreme Court has passed various orders to expedite the process of settlement of rights in Central Ridge in respect of 63 institutions whose break up is as below:

Schools	14
Colleges	1
Play ground	7
Petrol Pumps	12
Govt. Agencies	Y PUBL

AMIT ANAND, IFS

Dy. Conservator of Forest (P&M)
Department of Forest & Wildlife
Govt. of NCT of Dolhi

Block 2nd Floor, Vikas Bhawan

Institutions	5
Essential	6
Parks	5
Religious	3

A summary of proceedings in Hon'ble Supreme Court is placed at Annexure-X.

- 21. That, in phase I, proposal for notification of area which has already been demarcated on ground and handed over against approx 864 ha mentioned in notification of 1994 and is in possession of Department of Forest and Wildlife on ground, is being prepared after including all the rights accepted by FSO and Appellate Authority. The proposal will be submitted for concurrence of Law and Revenue departments before submission for approval of Hon'ble LG, NCT of Delhi.
- 22. That the proposal for notification of rest of the area will be moved in Phase- II after incorporating all the comments of Ridge managing agencies & orders of Hon'ble Supreme Court FSO Appellate Authority and same shall be placed for

Dy. Conservator of Forest (P&M) Department of Forest & Wildlife

A-Block, 2nd Floor, Vikas Bhawan 1.P. Estate, New Delhi-110002 Govt, of NCT of Delhi

approval of Hon'ble Lieutenant Governor after concurrence of Law Department and Revenue Department.

#### iii. South Central Ridge:

- 23. That the proposal is being prepared for notification of South-Central Ridge as per the directions of 7th meeting of Oversight Committee. Delhi Development Agency (DDA) and FSO for South-Central Ridge have been requested to provide their comments for inclusion of all rights and concessions in the final notification.
- 24. That in phase-I, proposal shall be submitted for the notification of 626 ha, after inclusion of all the rights and concessions for approval of Hon'ble Lieutenant Governor after concurrence of Law Department and DDA.
- 25.That, in phase-II, proposal shall be submitted for the notification of remaining area after inclusion of all the rights and concessions for approval of Hon'ble Lieutenant Governor after concurrence of Law Department and DDA.
- 26. That, file for notification under Phase-I has been submitted to DDA for comments/concurrence.

AMIT ANANC, IFS

Dy. Conservator of Forest (P&M)

Department of Forest & Wildlife

Govt. of NCT of Delhi

A-Block, 2nd Floor, Vikas Bhawan

I.P. Estate, New Delhi-110002

### iv. Nanakpura:

- 27. That the proposal is being prepared for notification of 8.3 ha of Nanakpura Ridge as per the directions of 7th meeting of Oversight Committee. DDA and FSO for Nanakpura have been requested to provide their comments for inclusion of all rights and concessions in the final notification.
- 28.That the notification after inclusion of all the rights and concessions shall be submitted for approval of Hon'ble Lieutenant Governor after concurrence of Law Department and DDA.
- 29. That, file for notification has been submitted to DDA for comments/concurrence.

## v. Northern Ridge:

30. That the proposal is being prepared for notification of Northern Ridge as per the directions of 7th meeting of Oversight Committee after including comments received from Ridge managing agencies and details of settlement of rights and concessions received from FSO for Northern Ridge.

31. That in phase I, proposal for notification of all areas where there are no cases pending with FSO/Appellate





ANAND, IFS
Conservator of Forest (P&M)
Position of Forest & Wildlife
Govl. of NCT of Dalhi
Block, 2nd Floor, Vikas Bhawan
I P Estate, New Delhi-1100

authority shall be submitted for approval of Hon'ble Lieutenant Governor after concurrence of Law and Revenue Departments.

- 32. That in phase II, proposal for notification of remaining areas after including rights and concessions admitted in cases decided by FSO/Appellate authority shall be submitted for approval of Hon'ble Lieutenant Governor after concurrence of Law and Revenue Departments.
- 33. That, file for notification under Phase-I has been submitted to DDA for comments/concurrence.

# Status of encroachment removal and afforestation in reclaimed ridge area:

- 34. That the total encroachment of 398.61 ha has been recorded in southern ridge as per affidavit dated 05.04.2019 of Government of NCT of Delhi in matter O.A. No. 58/2013 in the case Sonya Ghosh vs Govt. of NCT of Delhi in Hon'ble NGT. The village wise detail is annexed as **Annexure-XI**.
- 35. That the total encroachment of 83.8 Ha out of above mentioned encroachment has been removed in Southern

Dy. Conservator of Forest (P&M)
Department of Forest & Wildlife
Goyt. of NCT of Delhi
A-Block, 2nd Floor, Vikas Bhawan
I.P. Estate, New Delhi-110002

Ridge. The village wise detail of encroachments removed is annexed as **Annexure-XII**. The ground condition in area where encroachment has been removed is being verified and a report will be submitted after completion of the exercise.

- 36. That the action plan for removal of encroachments in southern ridge has been divided into three categories for early and effective actions.
  - 1. Khasras with Heavily built structures
  - 2. Khasras with temporary structures(habitation and others)
  - 3. Khasras with farm house and other structures

A list of khasras with encroachments under category b and c with total area of 80.75 ha identified for early removal is annexed at Annexure-XIII. Encroachments shall be removed with required assistance of concerned DTFs (District Task Force headed by their respective District Magistrate) and afforestation/transplantation shall be undertaken by Department of Forest & Wildlife immediately.

37. That the encroachment in more than 100 ha shall be removed after vacation of orders of various Hon'ble courts for

18

AMIT ANANC, IFS

Dy. Conservator of Forest (P&M)

Department of Forest & Wildlife

Govt. of NCT of Delhi

Rtock, 2nd Floor, Vikas Bhawan

maintaining status quo. The Hon'ble Courts' directions for demarcation/ground verification shall be expedited for taking up encroachment removal in those matters. The list of all cases where stay has been granted by Hon'ble High Court of Delhi is annexed at **ANNEXURE -XIV**.

- 38. That the directions of Oversight Committee in 7th meeting and further meetings with respect to above shall be complied with and all efforts shall be made to remove the encroachments and reclaim the ridge with site specific afforestation initiatives.
- 39.That in view of above, Chief Secretary, GNCTD, may kindly be exempted from joining through Video Conference on next date of hearing.
- 40. It is humbly submitted that the deponent has the highest respect and regard for the orders of this Hon'ble Court. The present affidavit is being placed before this Hon'ble Court for its consideration and further directions, if any.

C \* VIO

AMIT ANA. P. IFS

Dy. Conservator of Forest (P&M)

Department of Forest & Wildlife


Govt. of NCT of Delhi

A-Block, 2nd Floor, Vikas Bhawan

I.P. Estate, New Delhi-110002

#### **VERIFICATION: -**

Verified at New Delhi on this 15th day of November, 2023 that the contents of this affidavit are true and correct on the basis of the information derived from the records available with this Department and nothing has been concealed there from.



AMIT ANAND, IF: Dy. Conservator of Forest ( M) Department of Forest & W. Ilife Govt. of NCT of Della A-Block, 2nd Floor, Vikas Blawen I.P. Estate, New Delhi-110002

## BEFORE THE HON'BLE HIGH COURT DELHI

W.P.(CIVIL). No. 9965/2016

#### IN THE MATTER OF:

**DEVINDER** 

....PETITIONER

**VERSUS** 

LT. GOVERNOR, GNCTD & Ors.

...RESPONDENTS

# AFFIDAVIT IN COMPLIANCE OF HON'BLE HIGH COURT ORDER DATED 08.01.2024

#### ITS MOST RESPECTFULLY SHOWETH:

- That I Suneesh Buxy S/o Late Sh. Sarveshwar Buxy aged about 50 years, posted as the Addl. Principal Chief Conservator of Forests/ HoD, Department of Forest and Wildlife, Govt. of NCT of Delhi, being well conversant with the facts related to the matter and as such duly authorized in my official capacity to swear the present affidavit.
- 2. It is most respectfully and humbly stated that the deponent of the present affidavit has the utmost regard and respect for the majesty of the Hon'ble Court and has in the past, as also in the present instance done and will continue to do everything in its power to ensure compliance of the directions issued by this Hon'ble Court.
- 3. That the Hon'ble High Court in the present matter vide order dated 08.01.2024 directed the following:
  - "3. On the other hand, Mr. Satyakam, learned ASC, GNCT of Delhi submits that the steps for such process of issuance of notification have already been initiated, however it is taking some time to complete the same.
  - 4. He seeks and is granted four weeks' time to ensure that the notification under Section 20 of IFA, 1947 is issued within the same frame of time.
  - 5. An affidavit in that respect shall also be filed within the same time with an advance copy to learned Amici and other counsels, who are appearing for the respondents L&DO and DDA, who should

furthe for

Addl. Pr. Chief Conservator of Forest/Hol & Chief Wildlife Warden Department of Forest & Wildlife Govt. of NCT of Delhi A-Block, 2nd Floor, Vikas Bhawan IP Estate, New Delhi-110002 also be aware of such notification, which are brought on record by the GNCTD."

- 4. Further the present affidavit is being filed in continuation of affidavit dated 14.12.2023 and status report dated 08.01.2024 filed in the present matter regarding status of notification of Ridge Reserve Forest under section 20 of Indian Forest Act, 1927.
- 5. It is to submit that multiple departments/ agencies are being involved in the process of final notification under Section 20, of Indian Forest Act, 1927 of Ridge Reserve Forest in Delhi as ownership/ management of the ridge land lies with multiple departments/ agencies. This makes the process of final notification under section 20 of Indian Forest Act, 1927 elongated and complex.
- 6. That in compliance of the above directions it is to submit that a total of 06 review meetings dated 22.01.2024, 29.01.2024, 02.02.2024, 09.02.2024, 16.02.2024 and 23.02.2024 under the chairmanship of the Chief Secretary, GNCTD have been conducted specific to Central Ridge since last date of hearing, for assessing progress, addressing challenges, and charting the way forward in respect of final notification of Reserve Forest in Central Ridge.
- 7. That during these review meetings, key stakeholders, including officials from the Department of Forests & Wildlife, GNCTD; GSDL; Defence Estate Office (DEO); Indian Army; Land and Development Office (L&DO); and DDA were present to discuss the status and progress of the notification process of Central Ridge Reserve Forest.

8. That during the above mentioned meetings several issues related to the final notification of the Central Ridge Reserve Forest came to light. Such issues are being settled before issuance of final notification of Central Ridge under section 20 of IFA, 1927, details of which are as under:

That the DGPS (Differential Global Positioning System) survey of approximately 70 Kms of Central Ridge Boundary as per 1994 notification was undertaken by the office of the DCF, West Forest Division.

DGPS Survey of some portion of Central Ridge in the possession of offices of the Government of India is yet to be done. Such offices have

furehof?

Addi. Pr. Chief Conservator of Forest/Hol.

& Chief Wildlife Warden
Department of Forest & Wildlife
Govt. of NCT of Delhi
A-Block, 2nd Floor, Vikas Shawan
IP Estate, New Delhi-110002

been requested to provide all the available documents pertaining allotment of land to them in Central Ridge for the purpose of verification and demarcation on the ground, as such lands are claimed to be under their occupation prior to independence in 1947.

c. Pursuant to issuance of notification dated 24.05.1994 in the matter of decalaration of Central Ridge Area as 'Reserved Forest', several institutions made representation before the then Forest Settlement Officer (FSO) and the Hon'ble Supreme Court in its order dated 22.02.1996 in IA No. 18 in Writ Petition (Civil) No. 4677/1985 titled 'M. C. Mehta vs. Union of India' recorded as under:

> "Mr. Ramesh Tiwari, Forest Settlement Officer is personally present in Court. On our suggestion he states that he will make all efforts to finalise the hearing of the objection within the next two weeks. He further states that apart from 63 Institutions, there are about 20 objections filed by various Institutions/persons. Mr. Tiwari shall also in each case decide whether the construction etc./ encroachment on the Ridge area made by the objectors was prior to coming into force of the Forest Conservation Act, 1990 or thereafter. If it is after coming into force of the Act, whether necessary permission from the central Government was obtained or not.

This matter be listed on March 13, 1996."

d. That the decisions of the then FSO has attained finality with efflux of time.

e. That as per field survey by DCF West recenlty, out of these 83 institutions, 53 institutions were found on ground and 30 institutions were not found on ground, at least in the same name as per records, summary of which is as under:

Status Total Category

Addl. Pr. Chief Conservator of Forest/HoD & Chief Wildlife Warden Department of Forest & Wildlife Govt. of NCT of Delhi Block, 2nd Floor, Vikas Bhawan

Estate, New Delhi-110002

		Forest by the then	by the then FSO/ Hon'ble Supreme Court (for	rejected by FSO/ Hon'ble
Institutions found on ground	53	37	13	3
Institutions not found on ground	30	7		23

- f. Details of such 83 institutions is annexed as Annexure A.
- g. That the joint survey/ ground verification of these institutions with original records of allotment, which are being collected through concerned authorities, including L&DO, shall be done on ground by DCF, West Forest Division to identify the boundaries of such insitutions.
- 9. That similar exercise would be conducted for the notification of other ridge areas viz. South Central ridge, Nanak Pura Ridge, Northern Ridge and Southern Ridge, as Reserved Forests, status of which are as under:
  - With regard to final notification of South Central ridge and Nanak Pura Ridge, it is to submit that the comments from DDA on draft final notification are still awaited;
  - That draft final notification of Northern Ridge is being prepared in view of the observation/ comments of the Revenue Department, GNCTD on the same;

That Phase-I of final notification of Southern Ridge constitutes approximately 3630.04 ha (58.4% area of Southern Ridge), including those khasras that are free from encroachment, have no pending tattima proceedings, and in whose respect no litigation is pending before Forest Settlement Officer (FSO) and Appellate Authority. Under Phase-I, final notifications in respect of 2 villages in Southern

4

Ridge have already been issued under section 20 of IFA, 1281 comprising a total area of 96.16 ha in village Chattarpur and Rangpuri;

- That under Phase I final notification of Southern Ridge, a file for final notification of an additional area of 3526.98 ha in 13 villages is being processed.
- ii. That under Phase-II final notification of Southern Ridge, a draft notification constitutes approximately 1594.52 ha (25.71% area of Southern Ridge) is being prepared.
- iii. That draft notification for Phase-III covering approximately 982.34 ha (15.8% area of Southern Ridge) shall be prepared after completion of all required actions by the concerned authorities.
- 10. That a meeting of the Oversight Committee was held on 29.01.2024 under the Chairmanship of Director General of Forests & Special Secretary (DG&SS), Ministry of Environment, Forest & Climate Change, Government of India. Copy of the Minutes of 8th Meeting of the Oversight Committee is annexed as Annexure B. The major decisions taken in the meeting are as follows:
  - Status of encroachment removal- The committee took a
    positive note of encroachments removed over 2.08 Ha since the
    last meeting held on 14.11.2023. Though the weekly plans for
    encroachment removal were in place, it was directed by the
    Chairman of the Oversight Committee that a long term schedule
    for next 6 months should be prepared for encroachment
    removal from Ridge Reserve Forest.
  - Status of Final notification under section 20 of IFA, 1927 –
    It was decided to expedite the process of notification by
    coordinating with all the concerned departments and ridge
    managing agencies.

Further, it was decided that a High Level meeting at the level of MOEF&CC may be called with DDA and Department of Forest and Wildlife to discuss the issues involved in respect of Nanakpura Ridge, Northern Ridge and South Central Ridge which is under the management of Delhi Development Authority (DDA).



5

Addl. Pr. Chief Conservator of Forest/HoD
& Chief Wildlife Warden
Department of Forest & Wildlife
Govt. of NCT of Delhi
A-Block, 2nd Floor, Vikas Bhawan
IP Estate, New Delhi-110002

- Status of cases pending before the FSO and First Appellate
   Authority It was informed in the meeting that 50 cases are
   pending before the FSO and 42 cases are pending before the
   First Appellate Authority. It has been decided in the meeting
   that the concerned officers will expedite the matters pending
   before them.
- 11. That an additional area of 3.72 Ha has been made encroachment free in Southern Ridge after the last status report dated 08.01.2024. The status of encroachment removal in southern ridge is annexed as **Annexure C**.
- 12. Further, in view of the above the Department of Forests & Wildlife, GNCTD will do everything in its power to ensure that the final notification under section 20, IFA, 1927 of the Ridge Reserve Forest is completed in a time bound manner.
- 13. It is humbly submitted that the deponent has the highest respect and regard for the orders of this Hon'ble Court. The present affidavit is being laced before this Hon'ble Court for its consideration and further textions, if any.

humbly submitted that the deponent may kindly be allowed a forest period of eight weeks time to complete the exercise of notification eserved forest.

VERIFICATION: -

Verified at New Delhi on this 2 1 day of February, 2024 that the contents of this affidavit are true and correct on the basis of the information derived from the records available with this Department and nothing has been concealed there from.

ATTESTED

127 FEB 2024

**NOTARY PUBLIC DELH** 

Addi. Pr. Chief Conservator of Forest/HoD
& Chief Wildlife Warden
Department of Forest & Wildlife
Govt. of NCT of Delhi
A-Block, 2nd Floor, Vikas Bhawan
IP Estate, New Delhi-110002

DEPONENT



	Name of the institution in FSO Affidavit/FSO Order/Hon'ble Supreme Court of India's Order	Category	Excluded/Right Accepted/Claim Rejected	Pocket
1	Birla Mandir/ Shri Sanatan Dharam Sabha/Laxmi Narayan Temple Trust/Indra Prasth Vatika New Delhi	Religious Institute	Excluded as per FSO order	С
2	Nanaksar Gurudwara	Religious Institute	Excluded as per FSO order	D
3	Kali Bari Temple	Religious Institute	Excluded as per FSO order	С
4	Mahant Guru Gorakh Nath Gurudham Yoga Trust Temple	Religious Institute	Claim Rejected as per FSO order  (Only Temple to be retained)	Not found on ground
5	Shri Manokamna Siddha Hanuman Mandir Trust	Religious Institute	Excluded  (only Temple to be retained) along with path	С
6	Sir Gangaram Hospital	Hospital	Excluded as per FSO order	D

7	RML Hospital	Hospital	Excluded as per FSO order	В
	Annexe of Dr. RML Hospital (As per FSO Affidavit)			
8	D.I. Khan (Play Ground)	School	Rights Accepted as per FSO order	E
9	Bal Bharti School (Play Field)	School	Rights Accepted as per FSO order	D
10	Madras School (Play Field)	School	Rights Accepted as per FSO order	D
11	N.P School (Play Field)	School	Rights Accepted as per FSO order	С
12	Butler School (Play Field)	School	Rights Accepted as per FSO order	С
13	Raiseena Bengali School (Play Filed)	School	Rights Accepted as per FSO order	С
14	JD Tyler School	School	Excluded as per FSO order	Е
15	Manav Sthalli School	School	Excluded as per FSO order	Е
16	Bapu Adarsh Vidhalaya	School	Excluded as per FSO order	Е
17	D.I. Khan School	School	Excluded as per FSO order	Е
18	Army Public School	School	Excluded as per FSO order	Α
19	D.A.V. School Pusa Road	School	Excluded as per FSO order	D

## 7

20	Archdiocease School, Pusa Road	School	Excluded as per FSO order	D
21	Madras Edu Soc.	School	Excluded as per FSO order	С
22	Bal Bharti School Pusa Road	School	Excluded as per FSO order	D
23	Springdales School Pusa Road	School	Excluded as per FSO order	D
24	Ramjas College Society	School	Excluded as per FSO order	D
25	Bal Bharti School & Play Ground Poorvi Marg	School	Excluded as per FSO order	D
	r OOI VI IVIAI g			
26	Janki Devi Mahavidalya	School	Excluded as per FSO order	D
27	Janki Devi Mahavidalya (Play	School	Excluded as per FSO order	D
	Ground & Hostel)			

28	Lal Dwara Managing Committee	Social	Excluded as per FSO order	С
		Institutions		
29	Bhartiya Adim Jati Sewak Sangh	Social	Excluded as per FSO order	С
		Institutions		
30	Jagjivan Ram Ashram Trust	Social	Excluded as per FSO order	С
		Institutions		
31	Asha Ram Ashram	Social	Excluded as per FSO order	D
		Institutions		
32	Indian Oil Cor. Ltd. M/S Ridge View	Petrol Pump	Excluded as per FSO order	Not found on
	Service Station			ground
33	Hindustan Petroleum Corporation	Petrol Pump	Excluded as per FSO order	Not found on
	M/s Kitchner Service Station			ground

34	Hindustan Petroleum Corp. Pusa Service Station	Petrol Pump	Excluded as per FSO order	D
35	Indian Oil Co. Ltd M/s Sethi Auto Services	Petrol Pump	Excluded as per FSO order	Not found on ground
	Sethi Petrol Pump (as per FSO Affidavit)			
36	Indian Oil Co. Ltd Delhi Auto Mobile	Petrol Pump	Excluded as per FSO order	Not found on ground
37	Indian Oil Co. Ltd. Chankya Service	Petrol Pump	Excluded as per FSO order	Not found on ground
38	Indian Oil Corporation Petrol Pump at Willingdon	Petrol Pump	Excluded as per FSO order	Not found on ground
39	Bharat Petrol Pump Shankar Marg Filing Station	Petrol Pump	Excluded as per FSO order	Not found on ground
40	Bharat Petrol Pump Puspanhalu K.C.S.C	Petrol Pump	Excluded as per FSO order	Not found on ground
41	Indian Oil Cor. Arora Service Station	Petrol Pump	Excluded as per FSO order	



42	Petrol Pump Link Road Filing Station	Petrol Pump	Excluded as per FSO order	С
	M/S Link Road Petrol Filing Station (as per FSO Affidavit)			
43	M/s Sidhartha Enterprises  Indian Oil Corporation (As per FSO Affidavit dated 11.03.1996)	Gas Godown	Claim Rejected as per FSO order	D
44	Bhagwan Mahavir Vanasthali	Government Institutions	Excluded as per FSO order	А
45	Budha Jayanti Park	Government Institutions	Excluded as per FSO order	В
46	MCD Nursery	Government Institutions	Excluded as per FSO order	D
47	Ravindra Ranghshala Open Air Theatre /Tagore Memorial Open Air Theatre	Government Institutions	Rights Accepted as per FSO order	С

48		Government Institutions	Excluded as per FSO order	В
49	Youth Welfare Center	Government Institutions	Excluded as per FSO order	Not found on ground

# 

50	Talkatora Indoor Stadium	Government Institutions	Excluded as per FSO order	В
51	Restaurant Willingdon Crescent Road	Government Institutions	Excluded as per FSO order	Not found on ground
52	Talkatora Swimming Pool	Government Institutions	Excluded as per FSO order	В
53	Central Government Employee Club	Government Institutions	Excluded as per FSO order	В
54	Govt. Bungalows (Director's Staff Qtrs)	Government Institutions	Excluded as per FSO order	Not found on ground
55	Ridge Road Reservoir	Government Institutions	Excluded as per FSO order	D
56	Talkatora Reservoir	Government Institutions	Excluded as per FSO order	В
57	Palam Reservoir	Government Institutions	Excluded as per FSO order	F
58	Four Slow Sand Reservoirs	Government Institutions	Excluded as per FSO order	С
59	New Rajinder Nagar Reservoirs	Government Institutions	Excluded as per FSO order	F

60	Naraina Reservoir	Government	Excluded as per FSO order	Not found on
		Institutions		ground

61	Wireless Centre	Government Institutions	Rights Accepted as per FSO order	С
62	Indian Space Center	Government Institutions	Rights Accepted as per FSO order	В
63	Sh. Narender Kumar	Private Person	Claim Rejected as per FSO order	Not found on ground
64	Smt. Satwant Kaur	Private Person	Claim Rejected as per FSO order	Not found on ground
65	Sh. M.L Gujral	Private Person	Claim Rejected as per FSO order	Not found on ground
66	Lt. Col. Sharma	Private Person	Claim Rejected as per FSO order	Not found on ground
67	Smt Prakash Kaur and Coal Depot (	Private Person	Claim Rejected as per FSO order	Not found on ground
68	Sh. Jaswant Singh Chabbra	Private Person	Claim Rejected as per FSO order	Not found on ground
69	Smt Basanti Devi	Private Person	Claim Rejected as per FSO order	Not found on ground
70	Vajinder Kumar	Private Person	Claim Rejected as per FSO order	Not found on ground
71	Raj Garg	Private Person	Claim Rejected as per FSO	Not found on

			order	ground
72	Indian Mountaineering Foundation	Private Person	Claim Rejected as per FSO order	Not found on ground
73	Sh Pandav Charan Jaina	Private Person	Claim Rejected as per FSO order	Not found on ground
74	President's Body Guard	Government Institutions	Rights Accepted as per FSO order	В
75	President's Estate Polo Club	Government Institutions	Claim Rejected as per FSO order	В
76	P & T Motor Mall Service	Government Institutions	Excluded as per FSO order	Not found on ground
77	Yoga Ashram	Government Institutions	Claim Rejected as per FSO order	Not found on ground
78	MCD Drainage Enquiry	Government Institutions	Claim Rejected as per FSO order	Not found on ground
79	President Estates Staff Qrts	Government Institutions	Excluded as per FSO order	В
80	Residents Staff Qrts	Government Institutions	Excluded as per FSO order	Not found on ground
81	MCD Staff Qrts	Government Institutions	Excluded as per FSO order	Not found on ground



82	Defence Officer Enclave	Government	Excluded as per FSO order	F
		Institutions		
83	Sardar Patel Marg Railway Station.	Government	Rights Accepted as per	А
		Institutions	FSO order	



#### DEPARTMENT OF FORESTS & WILDLIFE GOVERNMENT OF NCT OF DELHI A-BLOCK, 2<sup>ND</sup> FLOOR, VIKAS BHAWAN I.P.ESTATE, NEW DELHI-110002

F.No. F1(2497)/Legal/HQ/20-21/Pt2/dcfpm2 Dated: 8.02.2024

MINUTES OF THE 8<sup>TH</sup> MEETING OF the OVERSIGHT COMMITTEE HELD ON 29.01.2024 IN COMPLIANCE OF THE HON'BLE NGT ORDER DATED 15.01.2021 IN O.A. NO 58/2013 IN THE MATTER OF SONYA GHOSH VS GNCTD

In compliance of the Hon'ble NGT Order dated 15.01.2021 in O.A. No. 58/2013 in the matter of Sonya Ghosh Vs. GNCTD, the 8th meeting of the Oversight Committee was held on 29.01.2024 at 1:00 PM under the chairmanship of Director General of Forests & Special Secretary (DGF&SS), MoEF&CC, Govt. of India. The list of participants is attached as **Annexure-A.** 

At the outset the DGF&SS welcomed all the participants and a brief presentation on the present status of the various agenda points was given by the CF. The following recommendations were made by the committee in respect of various agenda points:

#### Agenda 1: Status of encroachment removal from forest land

- The details of ridge forest land made free from encroachment were placed before the committee (Annexure B). The committee took a positive note of encroachments removed over 2.08 Ha since the last meeting of Oversight Committee held on 14.11.23
- The committee was apprised that the action plan for removal of encroachments in southern ridge has been divided into three categories for early and effective actions.
  - a. Khasras with Heavily built structures
  - b. Khasras with temporary structures (habitation and others)
  - c. Khasras with farm house and other structures.

- A list of khasras with encroachments under category b and c
  with total area of 80.75 ha has already been identified for
  early removal. The weekly plans for encroachment removal
  have been prepared for West Forest Division and South Forest
  Division by the concerned District Task Forces (DTFs) headed
  by the respective DMs.
- It was recommended in the meeting to prepare a schedule along with timelines for next 6 months in respect of encroachment removal in ridge reserve forest and place it before the committee in the next meeting. It was further recommended that a flowchart indicating steps of encroachment removal in respect of all categories of encroached areas be prepared so that specific issues pertaining to each area may be identified. [Action by: DM (South, South East, South West, New Delhi) DCF (South, West)]

# Agenda 2: Status of notification under section 20 (Phase- I & II, Southern Ridge)

• The committee was informed about the progress of notification under Section - 20 of IFA 1927 in respect of Southern Ridge.

S.No.	Ridges	Phase 1	Status	Phase II	Status	Phase III
1.	Southern Ridge	3526.98 ha	File is submitted for approval of the Hon'ble Lt. Governor on 12.12.2023. The file is currently with DC, South.		haina	982.34 ha- File is being prepared.
2.	Northern Ridge	123.57 Ha.	File submitted for seeking comments/ concurrence of Revenue		For phase II, proposal for notification is being	

			Department over draft notification for all areas where there are no cases pending with FSO/Appellate authority on 14.12.2023.		prepared for remaining areas.	
3.	South Central Ridge	626 Ha.	File has been submitted to DDA & Revenue Department for seeking comments/concurrence over draft notification on 14.12.2023.  File is being prepared.		NA	NA
4.	Central Ridge	На.			The draft notification is being prepared.	
5.	Nanak Pura Ridge	8.3На.	File with draft notification has been submitted on 14.12.2023 for seeking comments/ concurrence DDA & Revenue Department before obtaining approval of the Hon'ble LG, GNCTD for issuing	NA	NA.	NA

	notification u/s 20 IFA, 1927.
· I I	File is being prepared.

- It was recommended in the meeting to expedite the process of notification by coordinating with all the concerned departments and ridge managing agencies.
- The committee was apprised about the fact that the ridge reserve forest is managed by multiple agencies (details at Annexure- C
- Representatives of DDA raised a request for exclusion of area under their ownership from final notification of section-20, IFA. However, it was asserted that exclusion could only have been done by the FSO as per provisions of IFA 1927 after following the due process, had DDA approached the FSO. It was further reiterated that notification under Section 20 of IFA is to be done irrespective of the ownership of the land. It was also remarked by the committee that all areas where Section- 4 notification under IFA 1927 has been done, are governed by relevant provisions of IFA 1927 and Forest(Conservation) Act 1980, and no non-forestry activity can take place in these areas without due approval. In this regard, the committee was apprised about a self-explanatory letter written by the CF, Govt of NCT of Delhi to all ridge managing departments/agencies (Annexure- D).
- It was re-asserted that the responsibility of protection of the ridge reserve forest rests lies with the respective agencies under whose jurisdiction the ridge. Each such agency must ensure that no violation of IFA 1927 and FCA 1980 occurs within their jurisdiction. In case of any violation of FCA, 1980 appropriate actions need to be initiated, as per Acts and Rules.
- The participants were informed during the meeting that, the Supreme Court has given directions vide order dated 30.11.2023 in WPC no. 1164/2023 w.r.t the Van Sanrakshan Sanshodhan Adhiniyam, 2023(Forest (Conservation) Amendment Act, 2023). The directions is reproduced below:
  - ".... no precipitative action will be taken by the Union of India until further orders in respect of the forest, as understood in accordance with the dictionary sense."

(Annexure-D1)

-Azabesty

• It was noted the violations of FCA 1980 in South Central Ridge (626 Ha) as recorded in the minutes of the last meeting held on 14.11.2023, which is under the management of Delhi Development Authority (DDA). It was recommended that a High Level meeting at the level of MoEFCC may be called with DDA and DoFW, GNCTD with regard to South Central Ridge, Northern idle, Central Ridge and Nanakpura Ridge; as DDA is managing ridge reserve forests in all these areas. It was also recommended that the matter may be referred to REC and IRO for examination of the violations of FCA 1980 and for taking further necessary actions.

[Action by: DM (South, South East, South West, New Delhi) DCF (South, West), Ridge Managing Agencies]

# Agenda 3: Status of cases pending before FSO and First Appellate Authority (Divisional Commissioner)

 The committee was informed about the status of the cases pending with the FSO as below:

Division	Total no.	No. of	Status till	No. of cases
,	of cases	Cases	date	pending
	!	Disposed		
South	82	41	41	41(Hearing is
Forest				under process
Division				for all 41 cases).
West	14(1 new	5(2 cases	5 (Hearing	9 (Hearing is
Forest	case have	have been	has <b>bee</b> n	under process
Division	been	disposed)	completed for	for all 9 cases).
	admitted)		3 cases and	
			orders have	
		:	been kept	
			reserved in	
			them).	

 The committee was apprised of the status of the cases pending before the First Appellate Authority, i.e. the Divisional Commissioner as below:

<del>- As</del>abesty

Division	Status till date	Total no. of appeals against FSO orders filed before First Appellate authority till date
South Forest Division	32 (Affecting approx 100 ha of Forest land)	35 (Affecting approx 113.36 ha of Forest land)
West Forest Division	-	7 (Affecting approx 5.88 ha of Forest Land)

• It was recommended that in light of the orders of the Hon'ble Delhi High Court, the pendency of cases before the FSO and First Appellate Authority (FAA) needs to be expedited.

[Action by: Divisional Commissioner (FAA) & FSO]

#### Agenda 4: Status of tattima proceedings

- The status of tatimma proceedings as informed to the committee is attached (Annexure-E)
- The committee was informed that out of a total of 239 khasras
  where tattima is to be done, the process has been completed in 17
  khasras and is ongoing in 149 khasras. It was recommended that
  the process of issue of notices for all 239 khasras would be
  completed immediately. Further, the Revenue Department was
  requested to complete the tattima proceedings in association with
  Forest Department by holding regular hearings.

[Action by: DM (South, South-East, South-West, New Delhi)], DCF (South, West)]

#### Agenda 5: Status of boundary wall construction

- The committee was informed that approval has been conveyed to IFCD for floating of tenders for construction of 20 km boundary wall in Southern Ridge.
- It was recommended that DCF (South)would expedite the construction of the boundary wall. [Action by: DCF (South)]

# Agenda 6: Status of cases where stay has been given by various courts

Division	No.	of	Cases	where	stay	has	been
	give	n					

South Forest Division	130 cases
West Forest Division	14 cases (Out of which 5 cases are disposed off & 9 cases are ongoing)

- It was recommended that the DoFW would pursue the cases diligently and put in all efforts for getting the stay vacated in a time bound manner.
- [Action by: DCF(South & West)]

Agenda 7: Status of Working Plan for Delhi

Date	Status
30.06.2021	FRI, Dehradun was intimated about acceptance of
	their proposal for preparation of Working Plan
09.08.2021	First instalment of 20% payment (15.6 Lakh) was
	released
04.04.2022	Team of FRI arrives in Delhi for first field survey
29.06.2022	FRI informs about completion of field survey and
	requested for supply of additional information.
	Information has been already provided to FRI as per
	their request.
29.09.2022	Second Installment of 39.00 lakh has been approved
17.11.2022	Draft Preliminary Working Plan Report (PWPR) has
	been received from FRI. After that a meeting to
	discuss the PWPR was held on 28.03.2023 at FRI
	with CWLW. A survey for collection of various data
	for preparation of the working plan is currently
	underway by the team of FRI, Dehradun.
Present	A meeting was held by APCCF/HOD with FRI on
status	24.01.2024.
	As per the discussion, Vijay Ratre (IFS) informed
	that Part 1 of working plan is completed by FRI and
	part 2 will be completed in time frame of one month.

Further, FRI has also submitted additional data request to DoFW.

• It was recommended that FRI and DoFW would complete preparation of working plans at the earliest.

[Action by: FRI & DoFW]

In compliance of the directions of Hon'ble NGT, the chairman directed to schedule next meeting within one month after this meeting. Meeting ended with vote of thanks to the Chair and the Participants.

This issues with the approval of the Competent Authority.

- Asabesty

(Jabestin A., IFS) Dy. Conservator of Forests(P&M)

### F.No. F1(2497)/Legal/HQ/20-21/Pt2/defpm2 Dated: 8.02.2024

To,

- PS to Director General Forests, MoEF&CC, Jal Wing, 4<sup>th</sup> Floor, MoEF&CC, Indira Paryavaran Bhawana, Jorbagh Road, New Delhi-110003.
- 2. PS to Addl. Director General of Forests, MoEF&CC, GOI, Jal Wing, 5th Floor, MoEF&CC, Indira Paryavaran Bhawana, Jorbagh Road, New Delhi-110003.
- 3. PS to Director General, Forest Survey of India, Kaulagarh Road, P.O. IPE Dehradun-248195.
- 4. PS to Commissioner of Police, Office of the Commissioner of Police, Delhi, Police Headquarters, Jai Singh Road, New Delhi

110001.

- 5. PS to Vice Chairman DDA, B Block, 1St Floor, Vikas Sadan, New Delhi-110073.
- 6. PS to Additional Chief Secretary (Revenue) /Divisional Commissioner, 5- Sham Nath Marg, Prema Kunj, Civil Lines, Delhi, 110054
- 7. PS to Principal Secretary (E&F), Govt. of NCT of Delhi, C-Wing, Delhi Secretariat.
- 8. PS to APCCF/HoD, Department of Forests and Wildlife, Govt. of NCT of Delhi.
- 9. CCF (A), Department of Forests and Wildlife, Govt. of NCT of Delhi
- 10. The Head, Silviculture and Forest Management Division, Forest Research Institute, Dehradoon-248006.
- 11. Deputy Commissioner (South), South Delhi, M.B. Road, Saket, New Delhi-110068.
- 12. Deputy Commissioner (New Delhi), New-Delhi, District Magistrate Office New Delhi, 12/1, Jam Nagar House, Sahajahan Road, New Delhi 110011.
- 13. Deputy Commissioner (South-East), Old Gargi College Building, Lajpat Nagar-IV New Delhi -110024.
- 14. Chief Engineer (I&FC), Zone-1 & Zone II, L.M. Bund Office Complex, Shastri Nagar, Delhi 110031.
- 15. Forest Settlement Officer/ ADM(South/South West/HQ), GNCTD, M.B. Road, Saket, New Delhi-110068.
- 16. Director (Admin/ Head of Office/ Law/ Rehabiliation/ Land/ Board/ BVK/ CS/ SUR/ Allotment), Delhi Urban Shelter Improvement Board, Punarwas Bhawan, I.P. Estate, New Delhi-110002
- 17. DCF (P&M/South/West/Central), Department of Forests and Wildlife, Govt. of NCT of Delhi.

#### Copy for information to:

 PPS to Chief Secretary, Delhi Secretariat, IP Estate, IP Estate, New Delhi.

- AJabosto

(Jabestin A., IFS)

Dy. Conservator of Forests(P&M)

#### Ministry of Environme 26 Forests & Climate Change Forest Protection Division

#### 8<sup>th</sup> OVERSIGHT COMMITTEE MEETING UNDER THE CHAIRMANSHIP OF AT 01:00 PM

ATTENDANCE SHEET

Name	Designation	Email and Contact Num
Reena Toppo	SDM (HQ)	98108 38088
132		dend @ nic-in
S.K. Luigh	Depuly, Dineclos	
U	Indie Delmada	Shailmakak. S a for
ARNINAN KUMAR	DCF (West)	8974131911
ND	DOFW, GNCTD	dctwest.gnctd@g
		981099544
J. B. Kapil	SDM (Kalkaji)	10"-110",
	CF, GNCTD	9311810076, Cf. gncta
Dali - Vannew	CCF. GNCTD	94212 se hu celar
	r Law	9434285 144 ccf.gn
Suncesh Boxy	ArccF	9818948253
DUNIT CHAUTERON	Deplovity	9818099047
Ram Dulesh	Addl. DCP (SED)	8750870903
-26	Anna C III	90.030.00=0
MER Agamos	י פיעה	98/0322200
	Reena Toppo  S.K. Luigh  ABMINAN KUMAR  J. B. Kapil  Saurabh Sharma  P. Viswa Kannan  Suncesh Boxy  ANNE UnAUTIAN  Ram Dulah  Ant Agamal	Reena Toppo  SDM (HQ) New Sechi Sitt:  Sik: Lingh Depuly Director Forest-Is univery of Judie Detroide  DCF (West) DoFW, GNCTD  J. B. Kapil SDM (Kashaji)  Saurenth Sharma CF, GNCTD  P. Viswa Kannen CCF, GNCTD  Suncesh Boxy ArccF  Andl. DCP SED

S.	Name	Designation 20	8 Email and Contact Num
No.			
11.	vipul Pandey	DCF(N)	definest n@ gmail
12.	Vipul Pandey Manday Mitta	DUF (8)	defronte delhi @
13.			
14.			.=
15,			
16.			
17.			
18.			
19.		- NA 10	
20.			
21.			
22.			

Annexure – B

The details of ridge forest land made free from encroachment is as given below:

SL. No.	Village	Total encroachment	Encroachment left	Total encroachment	Encroachment removed from
		identified as on 05.04.2019 (ha)		removed from 2019 till date	14.11.2023 (in ha) to till date
1	Aaya Nagar	14.5	12.9	1.531	0
2	Chhattarpur	21.3	20.917	0.283	0
3	Nebsarai	22.29	14.28	8.2	0.16
4	Sahoorpur	20.07	15.41	4.51	0
5	Devli	38.16	37.866	0.004	0
6	Asola	56.91	42.18	14.29	1.92
7	Bhatti	40.27	38.19	1.77	0
8	Maidangarhi	6.67	3.77	2.85	0
9	Saidulajab	9.2	8.72	0.41	0
10	Satbari	15.3	10.19	5.02	0
11	Jaunapur	24.2	11.66	12.7	0
12	Deramandi	33.6	12.66	20.75	0
13	Tughlakabad	33.9	31.62	2.1	0
14	Pulpehladpur	20.7	20.17	0.42	0
15	Rajokri	18.05	14.04	3.87	0
16	Rangpuri	20.7	14.51	6.07	0

17	Mahipalpur	1.4	1.43	0	0
18	Ghitorni	1.39	1.39	1.29	0
	Total	398.61	311.903	86.068	2.08

271

1. As per the records available with the Department of Forest & Wildlife, GNCTD, the details regarding ownership and management with respect to each notified ridge Reserve Forest are given below:

#### a. NORTHERN RIDGE:

Ridge Managing Agency	Area(in Hectares)
DDA	73На.
MCD	11На.
Forest	3На.
Total	87Ha.

#### **b.** CENTRAL RIDGE

Ridge Managing Agency	Area(in Hectares)
Forest Department	423 Ha.
Army(Signal Regiment)	202 На.
DDA	85На.
CPWD(Budha Jyanti & Bhagwan Mahavir Vanasthali)	37На.
NDMC (Talkatora Garden)	25На.
MHA	6На.
MCD	3На.
Northern Railways	11Ha.
Area allotted by L&DO	70На.
Total	864 Ha.

#### c. SOUTH CENTRAL RIDGE

Ridge Managing Agency	Area(in Hectares)
DDA	626 Ha.
Total	626На.

#### d. SOUTHERNRIDGE

Ridge Managing Agency	Area(in Hectares)
Forest Department, DDA, SAI	6200
Total	6200На.

**e.** The entire 7Ha of Nanankpura Ridge is under the management of DDA.

#### DEPARTMENT OF FORESTS & WILDLIFE GOVERNMENT OF NCT OF DELHI A-BLOCK, 2<sup>ND</sup> FLOOR, VIKAS BHAWAN I.P.ESTATE, NEW DELHI-110002

F1(2497)/Legal/HQ/2020-21/Part-2/defpm 216

Dated: 78.11.2023

To,

(As per list attached)

Sub: Applicability of the provisions of Forest Conservation Act(FCA), 1980-reg.

Sir/Madam

Your kind attention is invited towards the Section 2 of Forest (Conservation) Act, 1980 which restricts non-forestry use of forest land. The relevant portion of the FCA, 1980 is reproduced below:

"2. Restriction on the dereservation of forests or use of forest land for non-forest purpose.—Notwithstanding anything contained in any other law for the time being in force in a State, no State Government or other authority shall make, except with the prior approval of the Central Government, any order directing,—

(i) that any reserved forest (within the meaning of the expression "reserved forest" in any law for the time being in force in that State) or any portion thereof, shall cease to be reserved;

(ii) that any forest land or any portion thereof may be used for any non-forest purpose; 1[(iii) that any forest land or any portion thereof may be assigned by way of lease or otherwise to any private person or to any authority, corporation, agency or any other organisation not owned, managed or controlled by Government;

(iv) that any forest land or any portion thereof may be cleared of trees which have grown naturally in that land or portion, for the purpose of using it for reafforestation."

Further, may kindly peruse judgment dated 21.07.2022 of Hon'ble Supreme Court of India in C.A.NO. 10294 OF 2013 which provides clarity over the concept of "forest land" or "forest" mentioned in above section. The relevant part of the judgment is reproduced below:

"38. Now, coming to the meaning of "forest" or "any forest land" covered by Section 2, this Court in 1997 Godavaraman's casel has explained the legal position. Paragraphs 3 and 4 of the said decision read thus:-

".....The term "forest land", occurring in Section 2, will not only include "forest" as understood in the dictionary sense, but also any area recorded as forest in the Government record irrespective of the ownership. This is how it has to be understood for the purpose of Section 2 of the Act. The provisions enacted in the Forest Conservation Act, 1980 for the conservation of forests and the matters connected therewith must apply clearly to all forests so understood irrespective of the ownership or classification thereof...."

Thus, according to the aforesaid decision, Section 2 applies to three categories of forests:

- i. Statutorily recognized forests such as reserved or protected forests to which clause (i) of Section 2 is applicable;
- ii. The forests as understood in accordance with dictionary sense and
- iii. Any area recorded as a forest in Government records. So far as the first category of forests is concerned, it poses no difficulty as the forests under the said category covered by Clause (i) of Section 2 are statutorily recognized forests.
- 39. It is the second category which poses some difficulty. As the object of Section 2 of the 1980 Forest Act is to ensure that only sustainable growth/development takes place on forest lands. The need for giving a wider meaning to "forest" or "forest land" contemplated by the 1980 Forest Act can be well understood and justified. Moreover, the object of the 1980 Forest Act is to prevent ecological imbalance resulting from deforestation. The provision is aimed at protecting inter-dependence between the right to development of an individual and the right to the natural environment of the public at large. The Legislature has used the words "any forest" in Clauses (ii) to (iv) of Section 2 after referring to the reserved forests in Clause (i) of Section 2. The intention is to bring all the forests, whether covered by the 1927 Forest Act or not, within the sweep of the 1980 Forest Act. A dictionary always contains the meaning of the words as they are understood by people for generations. It contains the meaning of a word which is already legitimized. Lexicographers include a word in the dictionary when it is used by many in the same way. Therefore, forest as understood by its dictionary meaning is covered by Section 2."

In continuation of above, your kind attention is drawn towards the affidavit dated 15.09.1997 of the then Conservator of Forests, GNCTD filed before Hon'ble Supreme Court of India in WPC No. 202/ 1997 enlisted forest areas across NCT of Delhi, which includes details of reserve forest, protected forest and deemed forest. The areas considered as deemed forest have already been communicated to your office by Department of Forest and Wildlife, GNCTD through letter dated 11.09.2023 (copy enclosed).

The preliminary notification of Ridge Reserve Forest of Delhi under Section-4, Indian Forest Act (IFA) 1927 was done vide notification no. F.10(12)/I/PA/DCF/93/2012-17(1) dated 24.05.1994, F11(40)/PA/DCF/96(1) dated 19.03.1996 & F1(29)/PA/DC/95 dated 02.04.1996 and your kind attention is drawn to the fact that provisions of FCA, 1980 are applicable on the land notified under Section 4 of Indian Forest Act, 1927 which has been emphasized by the Hon'ble Supreme Court of India vide its order dated 07.05.2010 in WPC 202/1995. The relevant extract of the order is reproduced below:

"We are of the view, that the aforesaid order was with reference to the transitory period, namely, from the date of the issuance of the notification under Section 4 of the Forest Act, till the culmination of the process of declaration under Section 20 of the Forest Act. We are of the view, that the afore-stated direction was inevitable, in view of the fact, that in case an individual was desirous of using forest land for non-forest purposes, permission under Section 2 of the Forest (Conservation) Act, 1980 was imperative, and it is therefore, that even during the transitory period, it would be open to the Ministry of Environment and Forests, to approve a request for use of forest area for non-forest purposes, under Section 2 afore-mentioned."

The protection of Ridge & forest, as per the provisions of Forest (Conservation) Act, 1980 and the relevant orders of the Hon'ble Supreme Court of India, is the responsibility of respective ridge managing agency.

In view of the above, if any non-forestry work is proposed in ridge/ reserve forest, it is mandatory for forest & ridge managing agency to obtain following permissions/approvals as per status of land mentioned below:

	Category 1: Part of ridge notified as Forest
	Recommendation of Ridge Management Board
Step 1:	Recommendation of Ridge Manager Recommendation of Central Empowered Committee
Step 2:	Recommendation of Central Empowers
Step 3:	Approval of Hon'ble Supreme Court
Step 4:	Permission under Forest (Conservation) Act, 1980.
	Category 2: Part of ridge outside notified Forest
Step 1:	Recommendation of Ridge Management Board
Step 2:	Recommendation of Central Empowered Committee
Step 3:	Approval of Hon'ble Supreme Court
Step 4:	Permission under Forest (Conservation) Act, 1980/Delhi Tree Preservation Act, 1994 (as the case may be)
Categor	y 3: Other forest areas attracting provisions of FCA, 1980.
Step 1:	Permission under Forest (Conservation) Act, 1980.

In case of forest & ridge, the proposals must be submitted to Department of Forest & Wildlife, GNCTD through concerned Dy. Conservator of Forests.

In case any violation, under FCA, 1980 i.e., use of forest land for non-forestry purpose, is done by the ridge & reserve forest managing agency, action may be initiated as per the following provisions of FCA,1980:

"Section 3A. Penalty for contravention of the provisions of the Act — Whoever contravenes or abets the contravention or any of the provisions of section 2, shall be punishable with simple imprisonment for a period which may extend to fifteen days.

Section 3B. Offences by authorities and Government departments.—

- (1) Where any offence under this Act has been committed—
- (a) by any department of Government, the head of the department; or
- (b) by **any authority, every person** who, at the time the offence was committed, was directly in charge of, and was responsible to, the authority for the conduct of the business of the authority as well as the authority, shall be deemed to be guilty of the offence and shall be liable to be proceeded against and punished accordingly:

Provided that nothing contained in this sub-section shall render the head of the department or any person referred to in clause (b), liable to any punishment if the proves that the offence was committed without his knowledge or that exercised all due diligence to prevent the commission of such offence.

(2) Notwithstanding anything contained in sub-section (1), where an offence punishable under the Act has been committed by a department of government or any authority referred to in clause (b) of sub-section (1) and

it is proved that the offence has been committed with the consent of \$\frac{1}{2}\$ connivance of, or is attributable to any neglect on the part, of, any officer, other than the head of the department, or in the case of an authority, any person other than the persons referred to in clause (b) of sub-section (1), such officer or persons shall also be deemed to be guilty of that offence and shall be liable to be proceeded against and punished accordingly.]"

This issue was also emphasized in the last meeting of Oversight Committee, constituted by the Hon'ble National Green Tribunal through its judgment dated 15.01.2021 in OA No. 58/2013 "Sonya Ghosh Vs. GNCTS & Ors." under chairmanship of Director General of Forests & SS, Government of India, held on 14.11.2023. The Minutes of 7th Oversight Committee was shared via email dated 21.11.2023. (copy of email is enclosed)

In view of this, you are requested to sensitize all the concerned officers/ officials of your department/ organization with regard to the contents of this letter.

This issues with the approval of competent authority.

Yours faithfully

28/11/23

(Saurabh Sharma, IFS) Conservator of Forests

To.

- 1. The Commissioner of Police, Jai Singh Road, New Delhi-110001.
- The Vice Chairman, Delhi Development Authority, B- Block, 1st Floor, Vikas Sadan, New Delhi-110073
- The Commissioner, MCD Dr. S.P. Mukherjee Civic Center, JLN Marg, New Delhi-110002.
- 4. The Defence Estate Officer, Delhi Cantt. New Delhi-110010.
- 5. The Commissioner (Land), DDA, Vikas Sadan, New Delhi- 110023.
- The Executive Enineer, CPWD, Bhagwan Mahavir Vanasthali Park Malcha Marg Delhi, Delhi
- 7. The Secretary, NDMC, Palika Kendra, Parliament Street, New Delhi-110001
- 8. The Dy. Commissioner, North MCD, SPM CIVIC Centre, Minto Road New Delhi-110002

- The Land and Development Officer, Ministry of Housing & Urban Affairs, Land & Development Office, Room no. 623-A Wing, Nirman Bhawan, New Delhi-110001.
- The Deputy Director, SAI, Jawaharlal Nehru Stadium, Lodhi Road, Delhi, India.
- 11. Engineer in Chief & Head of Department, Irrigation and Water Resources Department, Government of Uttar Pradesh, Sinchai Bhawan, Cantt Road, Udaiganj, Lucknow - 226001
- 12. Chairman, NHAI, National Highways Authority of India, G 5&6, Sector-10, Dwarka, New Delhi 110075.
- 13. CGM (SD, EMG & Ash Management), NTPC Limited, NTPC Bhawan, SCOPE Complex, Institutional Area, Lodhi Road, New Delhi – 110003.
- 14. The Chief Executive Officer, Delhi Cantonment Board, Delhi-110010.
- 15. The Pr. Chief Engineer Northern Railways, Baroda House, Delhi/ the Divisional Engineer (Hort.), Office of the Northern Railway Divisional Office, State Entry Road New Delhi.
- 16. JGM/ Land, DMRC, Metro Bhawan, 13, Fire Brigade Lane, Barakhmbha Road, Delhi-110001.
- 17. The Manager (Civil), HQ, DTC, Office of Sr. Manager (Civil), I.P. Estate, New Delhi-110002.
- 18. The CEO, Delhi Parks & Garden Society, 6th Floor, C-Wing, Delhi Secretariat, New Delhi.
- The Superintending Engineer (Environment) DSIIDC, Technical Center Ground Floor Building Wazirpur Delhi-110052.
- Director (HE), Directorate of Higher Education, BTE Complex, Muni Maya Ram Marg, Pitampura, Delhi-110034.
- 21. The Director, Education Department, Old Street, Delhi-110054.
- The CEO/Director, DUSIB (Delhi Urban Shelter Improvement Board),
   ITO, New Delhi.
- Dy. Director (Hort.) (North), PWD, 13th Floor, MSO Building, I.P Estate, New Delhi - 110002.
- 24. Director (Horticulture), Delhi Jal Board (HQ), Varunalaya Ph-II, Jhandewalan, Karol Bagh, New Delhi-110005.
- The Director (Hort.), Environment Department, 11th Floor, MSO Building,
   I.P. Estate, New Delhi 110002.
- 26. The Director (Hort), NDMC, Palika Kendra, New Delhi-110001.

- 27. The Director (Hort), Central Public Works Department (C.P. W.D) New Delhi, I.P. Estate.
- 28. Chief Engineer (I&FC), Zone-I, L.M. Bund Office Complex, Shastri Nagar, Delhi-110031.
- 29. Chief Engineer (I&FC), Zone-II, L.M. Bund Office Complex, Shastri Nagar, Delhi-110031.
- 30. The DGM (CSR), NDPL, Distt. Office, T-Block, Mangol Puri, Delhi-110083.
- 31. The GM/ CSR, BSES Rajdhani Power Ltd., BSES Bhawan, Nehru Place, New Delhi-110019.

# F1(2497)/Legal/HQ/2020-21/Part-2/dcfpm/216 Dated: 28.11.2023

## Copy to(for kind information):

- 1. PPS to DG Forest and Special Secretary, Ministry of Environment, Forest and Climate Change, Gol, Indira Paryavaran Bhawan Jorbagh Road New Delhi - 110 003
- 2. SO to Chief Secretary, Delhi Secretariat, IP Estate, New Delhi.
- PPS to Pr. Secretary(E&F), GNCTD
- 4. PS to APCCF/HoD, Department of Forests and Wildlife, GNCTD.
- 5. PA to CCF(A), Department of Forests and Wildlife, GNCTD.
- 6. DCF(South), (West), (Central), (North), Department of Forests and Wildlife, GNCTD.

(Saurabh Sharma, IFS) Conservator of Forests

Annexure-D1 SECTION PIL-315

#### SUPREME COURT OF INDIA RECORD OF PROCEEDINGS

Writ Petition(s)(Civil) No(s). 1164/2023

ASHOK KUMAR SHARMA, INDIAN FOREST SERVICE (RETD) & ORS.

Petitioner(s)

VERSUS

UNION OF INDIA & ANR.

Respondent(s)

(IA No. 240922/2023 - STAY APPLICATION)

Date : 30-11-2023 These matters were called on for hearing today.

CORAM:

HON'BLE MR. JUSTICE B.R. GAVAI

HON'BLE MR. JUSTICE PAMIDIGHANTAM SRI NARASIMHA

For Petitioner(s) Mr Prashanto Chandra Sen, Sr. Adv.

Mr. Kaushik Choudhury, AOR

Ms. Shibani Ghosh, Adv.

Mr. Saksham Garg, Adv.

Mr. Jyotirmoy Chatterjee, Adv.

Ms. Khyati Jain, Adv.

Ms. Akshata Chhabra, Adv.

Mr. Gopal Sankaranarayanan, Sr. Adv.

Mr. Satyajit Sarna, Adv.

Mr. Prashant Padmanabbhan, Adv.

Ms. Rea Mehta, Adv.

Mr. Rahul Kukreja, Adv.

Mr. Vishal Sinha, Adv.

For Respondent(s) Mr. Balbir Singh, A.S.G.

Mr. Gurmeet Singh Makker, AOR

Mr. Naman Tandon, Adv.

Dr. Misha Kumar, Adv.

Ms. Suhashini Sen, Adv.

UPON hearing the counsel the Court made the following O R D E R

#### I.A. NO.240922/23 IN W.P.(C) NO.1164/2023

#### & W.P.(C) NO.1336/2023 @ DIARY NO.46970/2023

- W.P.(C) No. 1336/2023 @ Diary No.46970/2023 is taken on Board.
- Issue notice in W.P.(C) No. 1336/2023 @ Diary No.46970/2023.

#### I.A. NO.240922/23 IN W.P.(C) NO.1164/2023 & W.P.(C) NO.1336/2023 @ DIARY NO.46970/2023

- 1. W.P.(C) No. 1336/2023 @ Diary No.46970/2023 is taken on Board.
- 2. Issue notice in W.P.(C) No. 1336/2023 @ Diary No.46970/2023.

1

- 3. It is the contention of the learned senior counsel for the petitioners that the Forest (Conservation) Amendment Act, 2023 has an effect of diluting the definition of forest as defined by this Court in the judgment of this Court passed on 12.12.1996 in T.N. Godavarman v. Union of India in W.P. (C) No.202/1995.
- 4. It is submitted that as per T.N. Godavarman judgment (supra) the forest as understood in accordance with the dictionary sense are also included in the definition of forest.
- 5. It is further submitted that Section 1A is likely to restrict the definition of forest and exclude the aforesaid category of forest, as understood in accordance with the dictionary sense, from the ambit of the Forest Conservation Act.
- 6. Shri Balbir Singh, learned Additional Solicitor General of India, on instructions, makes a statement that there is no intention to dilute the scope of forest as defined in the judgment of this Court in T.N. Godavarman (supra). He submits that the exemptions which will be granted under sub-section (2) of Section 1A would be in accordance with the guidelines that the Central Government would be notifying in accordance with sub-section (3) thereof. He submits that the guidelines are being finalized and would be notified in a short period. However, in order to address the concern of the petitioners, he makes a statement that no percepetative actions will be taken by the Union of India until further orders in respect of the forest, as understood in accordance with the dictionary sense.
- Four weeks' time is granted for filing reply.
- Rejoinder affidavit, if any, be filed within two weeks thereafter.
- List after six weeks.

(NARENDRA PRASAD)
ASTT. REGISTRAR-cum-PS

(ANJU KAPOOR) COURT MASTER (NSH)

Annexure – E

The status of tatimma proceedings as informed to the committee is as given below:

S.No.	Village	No. of Khasras for	Tatimma	Tatimma
		which Tatimma is to be Done	Process	Process
			completed	Initiated
1.	Asola	15	4	12
2.	Ayanagar	35	0	20
3.	Bhatti	41	12	31
4.	Chattarpur	4	0	4
5.	Devli	12	0	8
6.	Dera Mandi	24	0	8
7.	Maidangarhi	13	0	4
8.	Nebsarai	3	0	2
9.	Jonapur	25	0	6
10.	Rajpur Khurd	3	0	0
11.	Saidulajaib	3	0	0
12.	Sahoorpur	2	0	2
13.	Satbari	3	0	2

14.	Tughlakabad	24	0	24
15.	PulPehladpur	1	0	1
16.	Ghitorni	1	1	1
17.	Rajokri	5	0	0
18.	Rangpuri	25	0	24
	Total	239	17	149



SI no.	Village	Khasra no.	Area as per STF report		Encroachment		Encroachment
					removed		removed
			Bigha	Biswa	Bigha	Biswa	Hectare
1		1528	8	4	7	0	0.59
2		1547	5	4	1	0	0.08
3	Asola	1424	19	13	15	0	1.26
4		1430	22	15	16	0	1.35
5		693	2	6	2	6	0.19
6	Rangpuri	1797	5	2	2.5	0	0.24
Total							3.72

F.No.1(2497)/Legal/HQ/20-21/Pt3/ 3909 - 26 DEPARTMENT OF FORESTS & WILDLIFE GOVERNMENT OF NCT OF DELHI A-BLOCK, 2ND FLOOR, VIKAS BHAWAN I.P.ESTATE, NEW DELHI-110002

Dated the 28rd August, 2024

Minutes of the XII Meeting of the Oversight Committee constituted in compliance with the order of Hon'ble NGT (Principal Bench), New Delhi held on 29.07.2024 at 10:00 hrs in the Indira Paryavaran Bhavan, Jorbagh, New Delhi.

The XII meeting of the Oversight Committee constituted by the Hon'ble NGT, New Delhi in the matter O.A. No. 58/2013 titled (Sonya Ghosh Vs. Govt. of NCT of Delhi) was convened on 29.07.2024 at 10:00 hrs under the Chairmanship of the Director General of Forests & Special Secretary, MoEF&CC, Govt. of India. The list of participants is attached as Annexure- A.

At the outset, the DGF&SS, MoEFCC welcomed all the participants in the meeting. Thereafter, a brief presentation on the present status of various agenda items was given by the Department of Forests and Wildlife (DFWL), Government of NCT of Delhi (GNCTD). After detailed deliberations, the following decisions/recommendations were arrived at by the committee:

# Agenda 1: Status of encroachment removal from the forest land in the NCT of Delhi.

- a. The details of ridge forest land made free from encroachments as provided in Annexure-B were placed before the Committee. The committee noted that there was no significant progress in the eviction of encroachments since the last report submitted by the GNCTD before the Oversight Committee on 13.03.2024.
- b. The Committee recommended that the District Task Force (DTF) of the concerned District should hold fortnightly meetings to review and execute encroachment removal plans in respect of the Ridge

Reserve Forests immediately.

c. The Committee was informed as per Annexure-C about the current status of notification of forest land under Section 20 of the Indian Forest Act, 1927. The Committee was also appraised by the DM (South) that the villages falling in the final Notification of the Southern Ridge Forests were urbanized, and the urbanized villages transferred to the purview of the DDA for further necessary action.

d. However, it was emphasized that the responsibility for protecting the ridge lies with the respective land-owning agencies under whose jurisdiction the ridge falls. The Delhi Forest Department should ensure that no violation of any provision under the Indian Forest Act (IFA) 1927 or the Van (Sanrakshan Evam Samvardhan) Adhiniyam 1980 takes place in the forests irrespective of

ownership.

e. It was recommended that a high-level meeting as decided earlier be convened with the VC, DDA along with officials of Land Management, DG, CPWD regarding formulation and implementation of suitable strategies to avoid violation of the Indian Forest Act, 1927 and the Van (Sanrakshan Evam Samvardhan) Adhiniyam, 1980 in the forest areas.

[ Action: DFWL/ Revenue Department, GNCTD/

All landowning agencies]

Agenda 2: Status of construction of boundary wall to protect the ridge forests in Delhi.

The Committee was apprised of the budgetary constraints/ limitations faced by DoFW, GNCTD in gaining progress with the construction of a boundary wall to protect the ridge forests.

Accordingly, the Committee recommended that the Department of Forests & Wildlife(DFWL), GNCTD must take up the matter related to the shortage of funds at the level of the Chief Secretary, GNCTD for necessary financial assistance for the construction of a boundary wall for the protection of the ridge forests in Delhi.

[ Action: DFWL, GNCTD]

#### Agenda 3: Status of preparation of Working Plans for the Forest Divisions in NCT of Delhi.

a. The DoFW, GNCTD informed that the preparation of working plans for all four Divisions of NCT Delhi by the FRI was initiated on 30th June 2021. As of now, Part I of the working plans was completed, and Part II would be completed in a month. A timeline as intimated by DoFW, GNCTD regarding the preparation of the working plans for the Forest Divisions in the NCT, Delhi is enclosed

b. However, the Committee advised that the FRI, Dehra Dun, and the DoFW, GNCTD should complete the preparation of working plans (including their approval by Central Government) for the Forest Divisions in NCT

Delhi immediately, if possible, in six months.

[Action: FRI &DoFW, GNCTD]

After detailed discussions, the following recommendations were made in the meeting;

- i. The Delhi Forest Department should take the lead for sensitizing the user agencies including government departments regarding the provisions of the Van (Sanrakshan Evam Samvardhan) Adhiniyam, 1980 regarding the use of forest land for non-forestry purposes.
- ii. Necessary actions should be taken by the Delhi Forest Department immediately as per applicable Acts/Rules/Guidelines for any violation of the Van (Sanrakshan Evam Samvardhan) Adhiniyam 1980 or Indian Forest Act.
- iii. Status on existing violations of the Van (Sanrakshan Evam Samvardhan) Adhiniyam 1980 should be submitted immediately to the Regional Office of the Ministry (MoEF&CC) for taking further necessary actions.
- iv. The monthly meeting of the Oversight Committee to be timely convened by the DFWL, GNCTD as per the directions of the Hon'ble Tribunal.
- v. The Member Secretary of the Oversight Committee to ensure that the minutes of the meeting are submitted

within three working days after the meeting and members of the Committee are intimated about the meetings in time so that a full-fledged meeting of the committee can be held to carry out the task assigned by the Hon'ble Tribunal to the Committee.

The meeting ended with a vote of thanks to the Chair and all the participants.

(Jabestin A, IFS)
Dy. Conservator of Forests (P&M)

F.No.1(2497)/Legal/HQ/20-21/Pt3 3909 - 26

Dated: 28.8.24

To,

- PS to Addl. Director General of Forests (FC), MoEF&CC, GOI, Indira Paryavaran Bhawana, Jorbagh Road, NewDelhi-110003.
- PS to Director General, Forest Survey of India, Kaulagarh Road, P.O, IPE Dehradun-248195.
- 3. PS to Commissioner of Police, Office of the Commissioner of Police, Delhi Police Headquarters, Jai Singh Road, New Delhi-110001.
- 4. PS to Vice Chairman DDA, B-Block, 1St Floor, Vikas Sadan, New Delhi-110073.
- PS to Additional Chief Secretary (Revenue)/ Divisional Commissioner, 5-Sham Nath Marg, Prema Kunj, Civil Lines, Delhi, 110054.
- PS to Principal Secretary (E&F), Govt. of NCTof Delhi, C-Wing, Delhi Secretariat, New Delhi - 110002.
- PS to APCCF/HoD, Department of Forests and Wildlife, Govt. of NCT of Delhi.
- 8. The Head, Silviculture and Forest Management Division,

- Forest Research Institute, Dehradun-248006.
- The Deputy Commissioner (South), South Delhi, M.B.Road, Saket, New Delhi-110068.
- 10. The Deputy Commissioner (New Delhi), New Delhi, District Magistrate Office New Delhi, 12/1, Jam Nagar House, Sahajahan Road, New Delhi-110011.

11. The Deputy Commissioner (South-East), Old Gargi College Building, Lajpat Nagar- IV, New Delhi-110024.

- 12. The Deputy Commissioner (South-West), 1286, Old Delhi Gurgaon Rd, Kapashera Extension, Kapashera Estate, New Delhi, Delhi 110037.
- 13. The DCF (P&M/South/West/Central), Department of Forests and Wildlife, Govt. of NCT of Delhi.
- 14. Chief Engineer (I&FC), Zone-1 & Zone II, L.M. Bund Office Complex, Shastri Nagar, Delhi 110031.
- Forest Settlement Officer/ ADM (South/South West/HQ), GNCTD, M.B. Road, Saket, New Delhi-110068.
- 16. Director (Admin/ Head of Office/ Law/ Rehabilitation/ Land/ Board/ BVK/ CS/SUR/Allotment), Delhi Urban Shelter Improvement Board, Punarwas Bhawan, I.P. Estate, New Delhi-110002.

#### Copy for information to:

- PS to Director General Forest, MoEF&CC, Jal Wing, 4thFloor, MoEF&CC, Indira Paryavaran Bhawan, Jorbagh Road, New Delhi-110003.
- PPS to Chief Secretary, Delhi Secretariat, IP Estate, New Delhi- 110002.

#### Annexure- A

## DEPARTMENT OF FORESTS & WILDLIFE GOVERNMENT OF NCT OF DELHI A-BLOCK, 2<sup>ND</sup> FLOOR, VIKAS BHAWANI.P.ESTATE, NEW DELHI-110002

Time:10:00 AM 07.2024 Date: 29.

## 12th MEETING OF OVERSIGHT COMMITTEE UNDER CHAIRMANSHIP OF DGF &SS, MOEFCC ON 29.07.2024 AT 10:00AM

#### ATTENDANCE SHEET

S. No.	Name	Department & Designation	Mobile No.
1.	Rajesh S.	MOEFCC, IGF (FPD)	9968534165
2.	Vinod Kumar	MOEFCC, ACF (FPD)	8178531280
3.	Vijendra Kumar	ADM DDA	9718401305
4.	Suneesh Buxy	APCCF, DoFW, GNCTD	9868948253
5.	Saurabh Sharma	CF, DoFW, GNCTD	9311810076
6.	Vipul Pandey	DCF(S), DoFW, GNCTD	9971566106
7.	Anamika	DCF (Central) DoFW, GNCTD	8130979292
8.	Mandeep Mittal	DCF (West), DoFW, GNCTD	9891403625
9.	Balram Meena	Revenue, GNCTD ADM (SW)	9560304176
10.	M. Chaitanya Prasad	DM (SOUTH)	7005636466

Rameshwar Dayal	Dir Horticulture DDA	9599923772
S.K. Meena	Dy. Director (Horticulture)	9560449990
Ajay Kadian	Director LM, DDA	9999280848
S.K. Singh	FSI, Dy. Director	9897297712
Reena Toppo	SDM (Vasant Vihar) DC (New Delhi)	9810838088
J.B. Kapil	SDM (Kalkaji)	9811099544
Mohan Lal	SO (NGT), Revenue Department	9968074903
Achin Garg	A DCP/South District, Delhi Police	9818099067
	S.K. Meena Ajay Kadian S.K. Singh Reena Toppo  J.B. Kapil  Mohan Lal	S.K. Meena  DDA  S.K. Meena  Dy. Director (Horticulture)  Ajay Kadian  Director LM, DDA  S.K. Singh  FSI, Dy. Director  Reena Toppo  SDM (Vasant Vihar) DC (New Delhi)  J.B. Kapil  SDM (Kalkaji)  Mohan Lal  SO (NGT), Revenue Department

SL. No.	Village	Total encroac hment identifi ed as on 05.0 4.2019 (ha)			Encroachme nt removed fr om 01.05.202 4(in ha) to till date	Division
1	Aaya Naga r	14.5	12.9	1.731	0	South
2	Chhattarpu r	21.3	20.917	0.283	0	South
3	Nebsarai	22.29	14.28	8.2	0	South
4	Sahoorpur	20.07	15.41	4.51	0	South
5	Devli	38.16	37.866	0.004	0	South
6	Asola	56.91	38.17	18.74	0	South
7	Bhatti	40.27	38.19	1.77	0	South
8	Maidangar hi	6.67	3.77	2.85	0	South
9	Saidulajab	9.2	8.72	0.41	0	South
10	Satbari	15.3	10.19	5.02	0	South
11	Jaunapur	24.2	11.66	12.7	0	South
12	Deramandi	33.6	12.66	20.75	0	South
13	Tughlakab ad	33.9	31.62	2.5	0	South
14	Pulpehladp ur	20.7	20.17	0.42	0	South
15	Rajokri	18.05	14.04	3.87	0	West
16	Rangpuri	20.7	14.257	6.323	0	West
17	Mahipalpur	1.4	1.43	0	0	West
18	Ghitorni	1.39	1.39	1.29	0	West
	Total	398.61	308.552	91.118	0	

Annexure C

Status of notification under section 20 of the Indian Forest Act, 1927.

#### Southern Ridge

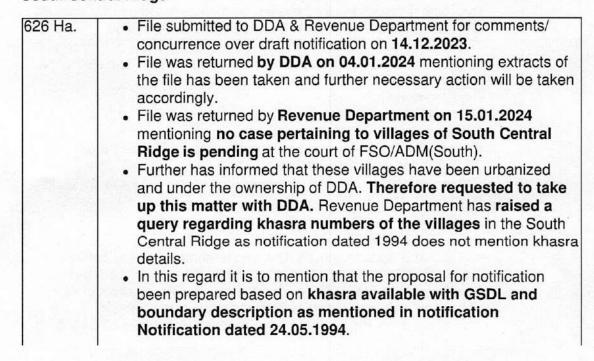
Phase 1	All the khasras meeting the following criteria were identified in the first phase: free from encroachment, with no pending Tattima
	proceedings, and no pending litigation before Courts, Forest Settlement Officer (FSO), or Appellate Authority.
	Phase-I constitute approximately 3630.04 ha & 58.4% area of Southern Ridge
	<ul> <li>Final notifications under section 20 in respect of 2 villages have been issued under Phase-I comprising a total area of 96.16 ha. Additional area of 3526.98 ha in 13 villages is proposed for notification.</li> </ul>
	Law Department: Draft notification vetted by Law Department on 14.12.2023.
	<ul> <li>Hon'ble Minister (Revenue): Directed on 08.01.2024 to verify compliance with legal provisions (sections 5-18 of IFA, 1927) <u>such</u> as proclamation by FSO, inquiry by FSO, orders on claims, appeal</li> </ul>
	<ul> <li>etc before recommending for decision.</li> <li>District Magistrate (South): Provided list of pending cases at FSO/ADM (South district) for excluding khasras from draft notification.</li> </ul>
	<ul> <li>Sought clarification on inclusion of Kh No 1593 in Asola Village.</li> <li>It is mentioned that the Gaon Sabha lands were allotted by Director Panchayat to other departments and the same have been claimed</li> </ul>
	by the Forest Department on the basis of STF report, which were not notified u/s 4 of IFA 1927. It is also mentioned that 13 villages mentioned in the draft notification have been urbanized, and may further be taken up with DDA for further necessary action.
	District Magistrate (SW): Confirmed no pending settlement cases for listed villages on 29.05.2024, recommending notification under section 20 of IFA, 1927, for reserve forests.
	<ul> <li>ACS (Revenue)/Div. Commissioner: Advised Forest Department to consider district inputs before proceeding, noted on 03.06.2024.</li> <li>Current status: File is being prepared for resubmission.</li> </ul>
Phase 2	<ul> <li>Those khasras have been identified where there are encroachment, but no litigations are pending before FSO and Appellate Authority.</li> </ul>
7 53 P. S.	<ul> <li>Those khasras where Tattima proceedings are not required/pending.</li> </ul>
	Those Khasras which were left during phase 1 due to certain reasons are taken up in phase II.  Khasras in Phase III appatitute approximately 1504 50 has 8.
	<ul> <li>Khasras in Phase-II constitute approximately 1594.52 ha &amp; 25.71% area of Southern Ridge</li> <li>Current status: File submitted to DCF(South) to comply with</li> </ul>
	comments of HQ.
Phase 3	All the khasras where rights and concessions are yet to be settled by FSO and Appellate Authority. Those khasras where Tattima proceedings are yet to be completed by Revenue Department, will be taken up for notifications after the completion of all required action by FSO and Revenue Department in due course of time. Khasras in Phase-III constitute approximately 982.34 ha &

15.8% area of Southern Ridge.

#### Northern Ridge

Phase I 123.57 Ha.	pending Tattima proceedings; and No pending litigation before Courts, Forest Settlement Officer (FSO) and Appellate Authority) was submitted for concurrence of Revenue Department over draft notification on 14.12.2023 for 123.57 Ha. of Northern Ridge.  • The file was returned by the Revenue Department raising query regarding khasra numbers proposed in the draft final notification while preliminary notification under section 4 of IFA, 1927 was as per boundary details, stating that this might raise disputes in respect of demarcation.  File is being prepared for resubmission.
Phase II-	<ul> <li>Final notification of Northern Ridge (where there are encroachments have been identified where no litigations are pending before FSO and Appellate Authority, Khasras which were left during phase 1 due to certain reasons and Khasras for which Tattima proceedings are not required) for approximately 7.057 Ha.</li> <li>The proposal is being prepared and shall be submitted when the proposal of Phase-I is resubmitted.</li> </ul>

#### **South Central Ridge**



 The file is being submitted to the Principal Secretary (E&F) to seek personal attention and send a DO letter to DDA for requesting a demarcation report along with khasra details.

#### **Central Ridge**

# DGPS Survey of Central Ridge is completed and a list is prepared of 83 institutions present in/on the periphery of Central Ridge. File for notification of reserve forest under section 20 of IFA, 1927 was submitted for approval of competent authority on 13.05.2024.

#### Nanak Pura Ridge

8.36 Ha.	<ul> <li>File with draft notification was returned by DDA on 04.01.2024 mentioning the extracts of the file has been taken and further necessary action will be taken accordingly.</li> <li>File was returned by Revenue Department on 09.01.2024 stating that DoFW may issue preliminary notification under Section-4 of IFA, 1927 by khasra no. and inviting claims and objections thereafter before issuing notification under section 20 of IFA,</li> </ul>
	<ul> <li>However, it is clarified that the proposal for notification has been prepared based on khasra available with GSDL and boundary description as mentioned in notification dated 19.03.1996. Any individual/organization having legitimate rights in the Nanakpura Ridge should have gone to the FSO for Settlement of their claim. No new claims can be accepted as 28 years have already passed since the Notification of the said area as Reserved Forest under Section-4 of Indian Forest Act 1927.A letter dated 30.04.2024 has been written to the VC DDA to furnish the demarcation report of the notified area along with khara details.</li> <li>Vide DO letter dated 09.07.2024, Principal Secretary (E&amp;F) has sought personal attention of VC DDA to provide demarcation report along with khasra details.</li> </ul>

Annexure-D

Status of Working Plan preparation.

Date	Status
30.06.2021	FRI, Dehradun was intimated about acceptance of their proposal for preparation of Working Plan
09.08.2021	First instalment of 20% payment (15.6 Lakh) was released
04.04.2022	Team of FRI arrives in Delhi for first field survey
29.06.2022	FRI informs about completion of field survey and requested for supply of additional information. Information has been already provided to FRI as per their request.
29.09.2022	Second Installment of 39.00 lakh has been approved
17.11.2023	Draft Preliminary Working Plan Report (PWPR) has been received from FRI. After that a meeting to discuss the PWPR was held on 28.03.2023 at FRI with CWLW. A survey for collection of various data for preparation of the working plan is currently underway by the team of FRI, Dehradun.
Present status	Part 1 of working plan is completed by FRI and part 2 is under process.

#### DELHI GAZETTE: EXTRAORDINARY

## पर्यातरण, वन एवं वन्य जीव विभाग

#### अधिसूचना

दिल्स्ती, 10 मई, 2006

सं. फा. 10( 42 )-1/पीए/डीसीएफ/93/II/181-198. -- विष्य पर पूर्व की समस्त अधिसूचनाओं के अतिक्रमण में (उन वस्तुओं को छोड़कर जो ऐसे अतिक्रमण से पूर्व किय गये ही या किये जाने के लिये छोड़े गये हों) तथा 24 अगस्त, 1950 की गुज्य पंत्रालय की अधिसूचना संख्या 104-चे के साथ पठित तथा 6 दिसम्बर, 1950 की उनकी अधिसृचना संख्या 146-जे के द्वारा यथा संशोधित भारतीय वन आधिनियम, 1927 (1927 का 16) की धारा 4 की उपधारा (1) तथा उपधार (3) के खण्ड (म) द्वारा प्रदत्त शक्तियों का प्रयोग करते हुये राष्ट्रीय राजधानी क्षेत्र के उपराज्यपाल, किसी व्यक्ति के पक्ष में या एसी सीमाओं में आने वाली किसी भूमि की विद्यमानता, प्रकृति, अभिकथित अधिकार की सीमा की जांच करने तथा निर्धारण करने के लिये, जैसा कि 24 मई, 1994 की अधिसूचना संख्या फा. 10(42)-1 पोए/डोसीएफ/९3/2012—17 तथा 19 मार्च, 1996 की अधिसूचना संख्या फा. 11(40)/पीए/डोसीएफ/96 (1) के अनुसार <mark>यथा अधिसूचित</mark> है या किसी वन उपज में या उस उपज पर तथा उक्त अधिनियम के अध्याय ।] में यथाउपनिधत कार्यवाही करते के सन्ध्य में अतिरिक्त जिला मजिस्ट्रेट (मुख्यालय), अतिरिक्त जिला मजिस्ट्रेट (दक्षिण जिला) तथा अतिरिक्त जिला मजिस्ट्रेट (दक्षिण पश्चिम जिला) को वन . व्यवस्थापन अधिकारी के रूप में नियुक्त करते हैं।

> राष्ट्रीय राजधानी क्षेत्र दिल्ली के उपराज्यपाल के आदेश से तथा उनके नाम पर,

> > नैती जयशीलन, सचिव

## DEPARTMENT OF ENVIRONMENT, FORESTS AND WILDLIFE

#### NOTIFICATION

Delhi, the 10th May, 2006

No. F. 10(42)-1/PA/DCF/93/II/181-198.—In supersession of all the previous notifications on the subject (except in respect of things done or omitted to be done before such supersession) and in exercise of the powers conferred by clause (c) of sub-section (1) and sub-section (3) of Section 4 of the Indian Forest Act, 1927 (16 of 1927) read with State Ministry's notification No. 104-J dated 24th August, 1950 as amended by their notification No. 146-J dated the 6th December, 1950, the Lt. Governor of the National Capital Territory of Delhi is pleased to appoint Additional District Magistrate (HO). Additional District Magistrate (South District) and Additional District Magistrate (South-West District) to be the Forest Settlement Officer to enquire into and determine the existence, nature and extent of any right alleged to exist in favour of any person in or over any land comprised within such limits, as notified vide notification No. F. 10(42)-1/PA/DCF/93/2012-17 dated the 24th May, 1994 and notification No. F. 11(40)/PA/DCF/96(I) dated the 19th March, 1996, or in or over any forest produce and to deal with the same as provided in Chapter-II of the said Act.

By Order and in the Name of the Lt. Governor of the National Capital Territory of Dethi.

NAINI JAYASEELAN, Secy.

रजिस्ट्री सं. डी.एल.- 33002/99

REGD. No. D. L.-33002/99

#### भारत सरकार GOVERNMENT OF INDIA



एस.जी.-डी.एल.-अ.-24012022-232834 SG-DL-E-24012022-232834

#### असाधारण EXTRAORDINARY

#### प्राधिकार से प्रकाशित PUBLISHED BY AUTHORITY

सं. 37]	दिल्ली, शुक्रवार, जनवरी 21, 2022/माघ 1, 1943	[रा.रा.रा.क्षे.दि. सं. 386
No. 37]	DELHI, FRIDAY, JANUARY 21, 2022/MAGHA 1, 1943	[N. C. T. D. No. 386

#### भाग IV PART IV

#### राष्ट्रीय राजधानी राज्य क्षेत्र दिल्ली सरकार GOVERNMENT OF THE NATIONAL CAPITAL TERRITORY OF DELHI

### वन एवं वन्य जीव विभाग

अधिसूचना

दिल्ली, 21 जनवरी, 2022

F. 1(2495)/LEGAL/HQ/2021-22/9734-42.—भारतीय वन अधिनियम, 1927 (1927 का अधिनियम संख्या 16) की धारा 17 द्वारा प्रदत्त शक्तियों का प्रयोग करते हुए, भारत सरकार, गृह मंत्रालय, अधिसूचना संख्या 104--जे और 146--जे दिनांक 24.08.50 और 06.12.1950, के साथ पठित, राष्ट्रीय राजधानी क्षेत्र दिल्ली सरकार के उपराज्यपाल, एतद्वारा मंडलीय आयुक्त (राजस्व) को भारतीय वन अधिनियम के अंतर्गत जारी बंदोबस्त अधिकारी के आदेशों के विरुद्ध अपील की सुनवाई के किए अपीलीय प्राधिकारी के रूप में नियुक्त करते है।

राष्ट्रीय राजधानी क्षेत्र दिल्ली के उपराज्यपाल के आदेश से तथा उनके नाम पर,

डॉ. के.एस. जयचंद्रन, विशेष सचिव (पर्यावरण एवं वन)

437 DG/2022 (1)

## DEPARTMENT OF FORESTS AND WILDLIFE NOTIFICATION

**EXTRAORDINARY** 

Delhi, the 21st January, 2022

**F.** 1(2495)/LEGAL/HQ/2021-22/9734-42.—In exercise of the powers conferred by Section 17 of Indian Forest Act, 1927 (Act No. 16 of 1927), read with the Government of India, Ministry of Home, Notification No104-J and 146-J dated 24.08.50 and 06.12.1950, the Lieutenant Governor of National Capital Territory of Delhi, hereby appoints the Divisional Commissioner (Revenue) as the Appellate Authority to hear appeals against the orders passed by Forest Settlement Officer under said Act.

By Order and in the Name of the Lt. Governor of the National Capital Territory of Delhi,

Dr. K.S. JAYACHANDRAN, Spl. Secy. (Environment & Forests)

No. F.33(8)/87/5.K./Rev./2023

Dated the 5.5,00

#### ORDER

In exercise of the powers conferred under section (160) of the Delhi Land Reforms Act, 1954 (Act No.8 of 1954), read with rule 168 of the Delhi Land Reforms Rules, 1954, the Administrator of the Union Territory of Dalhi hereby directs the Gaon Panchayat of Village Maidan Garmi to reserve the land of the said village consisting of the area specified in the table given below, for the works of public utility for purposes of the said Act:-

Mardan Garlin

rbugu, gir, tha ivittage

1162.97

406		บราธ
-427 - 651/428		1-07
352/486	• • • • • • • • • • • • • • • • • • • •	1-03
1.3/428		0-07
85.4/428	· , .	0-19
535,		3-00
538 8319		31~12
: Bairlin   927/602		10-00 3-03
51		0-14
97		0-09 -
227		80-0
1003Min		0-01
505		0-01
1001min		18-15
334 342		0-17
778/330		0-09
331	en en en en en en en en en en en en en e	0-14
309	j.):	1 - 12
278		2-13
423		3~06.
426 522		0~12
582		9-07 20-16
561).in		13-14
604		7-09
610	1.	16-00
63'7		31-15
622		26-07/
615 '	$2 \times 1$	_20-12
624	5.7	57-17
-520	1.7	15-07
642	2	27-15
641. 646	636	9-13
646 646		1-1-06
650	•	1-05
1004/598		1-14

Cont....2...

	~		24
	ì	9	3
	·		
	,	<u> </u>	10-06
Maiden Garhi		527	12-02
	٠	594/2	21-13
			53-10
		1	25.06
			6-01
			3-06
			10-10
		271	
		3 .	2-93
	•		0-19
		30%	\$~03
		378	4-03
		391	5−15
		1000000	5 00
		202	3-03
			<21-08
l l	,	532	3-19
		633Min	11 03
		908/547	
$I_{ij} = I_{ij} = I$		ا الناب	2-11 4-15
~	٠,	T. 10	7-13 5-17
	. 1	551	
		1152	3-05
	•	553	11-15
		699	35-04
		572Min .	124-05
		6907574610	ან-მნ:
		691/674	2-13
	-		3-46
		1 220	61.06 - 150-05
	,		150-05
1 1		u63.1	1513-17
	•		오바1=1리
		1639	7-13
			160-05
		100	50-03
	٠.	6.6	155-01
		660iin - 1	
		1009/389/579	
	•	100°/600/570 9.6/764/513 664 663lisn	7-18
	· ·	6 6/7/63/313	1711
	1	67.4	191-95
	ľ	L Scoute II	위한 · [2]
	i .	560 85.0	-3049
	į.	668	<i>7-</i> 19;
	!		5-08
		CON JACK 10	11-14-
		1005/558/21	5-15
		1 $535$ $1$	1-12
		528	7-00
		533410	4-05
		. 531	
		1002/505/41	n 12-00
	,	500	<b>—</b>
		491	31-11-
	٠.		
			0-12
		30°C	1-18
<b>翻译、铁笔:读</b>		Arm Then we down	
	. ' '	ୀ : 1003/ରସ୍ଥାନ	L11
	;		Continuation
			$\mathcal{L}_{\mathcal{A}_{A}}}}}}}}}}$
		. · · · 1	

Maidan Carhi

100 213 tin 205 0-12 15-00 0-01 0-17

2: The Administrator further directs that the Sami Panchayat while discharging its dances under Section 156 of the said Act, shall place it aforesaid land at the disposal of the bevelopment courier tener; bests for the maintenance and development of forest and thees or any other work of public utility for the purposes of the said that which may be specified by the Austria crater from time to time.

The Administrator also directs that the Deputy Commissioner, Delhi shall ensure that the arguested directions are fully carried out and complied with by the said gran Panchayat.

By order and in the name of the Administrator of the Union Territory of Dolhi.

( ASHOK KUMAR )
SECRETARY (REVERUE)
DELHI AGGIRISTRATION DELHI

No. F.33(8)/87/S.K./Nev./2023

Dated the 5-5-88

Copy forwarded for information and necessary action to:-'

- 1. Development commissioner, Delhi Admn., 5/9 Under Hill Hoad, Delhi-54.
- 2. Secretary(Land & Building Deptt.) Delhi Admn., Vikus Bhawan, New Delhi.
- 3. Secretary (Hen ble Lt. Governor, Dolhi), Raj Hiwas, Delhi.
- 4. Secretary to Hon ble Executive Councillar (Dev.)
  Old Sectt., Delhi.
- 5. Director of Information & Publicity, Dolhi Admi, Old Sectt., Delhi.
- 6. Addl. Distt. Magistrate (Rev), Tis Hasari, Delhi.
- 7. Addl. Distt. Madistration was Birly and Layer The distant, Dollar

(ASTION KURAR) SHOURTARY (HEVELLE) ALL THE TOATTON: DILL

DELSHI ALMATTI STRATTON: DELIN

#### BEFORE THE NATIONAL GREEN TRIBUNAL, PRINCIPAL BENCH, NEW DELHI APPLICATION NO.60 OF 2013

#### IN THE MATTER OF:

SONYA GMOSH

...APPLICANT

VERSUS

GOVT. OF NCT OF DELHI & ORS.

...RESPONDENTS

NEXT DATE OF HEARING: 05.04.2019

#### INDEX

SERIAL NO.	PARTICULAR OF DOCUMENTS	PAGES
1.	AFFIDAVIT OF DIVISIONAL	1496
·	COMMISSIONER CUM PRINCIPAL SECRETARY , REVENUE DEPARTMENT,	1500
	GNCTD	
2.	ANNEXURE 1 - DETAILED JOINT STATUS REPORT ON DEMARCATION	1506
3.	ANNEXURE 2- COPY OF 19 MAPS ALONG	15,03 -
r)-)-nimaku	WITH CONSOLIDATED MAP	1530
4.	ANNEXURE 3- LIST OF ALLOTMENTS	1531-1546
5.	ANNEXURE 4- COPY OF ORDER DATED 29.03.2019	1547
6.	ANNEXURE R-5- LIST OF COURT CASES	1548-157
7.	ANNEXURE R-6- LIST OF MIN KHASRA	1574-1578

	NUMBERS WHERE TATTIMA PROCEEDINGS	
<u>.</u>	INITIATED IN THE COURT OF RA/SDM	
8.	ANNEXURE R-7- LIST OF KHASRA	1579-
THE PROPERTY OF THE PROPERTY O	NUMBERS OF PRIVATE AREA NOTIFIED AS FOREST LAND	1583
9.	ANNEXURE R-8- LIST OF KHASRA	
		1284
	NUMBERS NOTIFIED IN EXCESS THAN	-1585
	AREA AVAILABLE IN THE REVENUE	() ()
1	RECORD	
10.	ANNEXURE R-9 - VILLAGE WISE DETAIL	1786 -1787
1·1.	ANNEXURE R-10-R-26- VILLAGE WISE	1688-
	LIST OF ENCROACHMENTS	1653
12.	ANNEXURE R-27- LIST OF VILLAGES	1657-
To The Laboratory	FROM WHERE ENCROACHMENT IS REMOVED	1661
13.	PROOF OF SERVICE	1662
<del> </del>		•

RESPONDENT

THROUGH

DATE:

PLACE: NEW DELHI

SANJAY DEWAN


ADVOCATE

CHAMBER NO. 167, LAWYERS BLOCK-II

DELHI HIGH COURT

Mob: 9811036782

sdadvocate@rediffmail.com



अक्षा अस्य अस्य जा अद्विता

・ (特別を整備) (1987年) (

8766 9614 3150

A adhaar-Aam Admi ka Adhikar

# BEFORE THE HONORABLE NATIONAL GREEN TRIBUNAL PRINCIPAL BENCH, NEW DELHI

#### ORIGINAL APPLICATION NO-58 of 2013

IN THE MATTER OF :-

Sonya Ghosh

... Applicant

Versus

Government of NCT of Delhi and Others

...Respondent

#### **AFFIDAVIT**

I, Rajeev Verma, aged about 52 years being the Divisional Commissioner cum Principal Secretary, Revenue Department, GNCT of Delhi, do hereby solemnly affirm and declare as under:

1. That, this Hon'ble Tribunal was pleased to issue directions vide order dated 11-03-2019 directing therein that "revenue department shall give a complete detail with regard to the khasra number; the total area and the date when such allotments were made. It shall also show as to whether proper approval, in accordance to law, for allotments of forest land had been obtained or not. For the aforesaid exercise, we once again grant opportunity to revenue department to prepare complete maps of all the villages, if required, separately. They should also give the requisite detail as mentioned above. It is further made clear that in case of failure to prepare a complete and proper

map before the next date, would entail the officials of the revenue department with coercive orders, which would include cost etc. the map, as well as, other details on an affidavit of Principal Secretary, Revenue Department may be filed before three days of the next date of hearing".

- That in compliance to the directions of the Hon'ble Tribunal a detailed joint status report on demarcation and handing over of Forest Land as on 29-03-2019 signed by the Deputy Conservator of Forest (South) and District Magistrate (South) is annexed and marked as ANNEXURE- 1.
- 3. That, the Revenue department and Forest department have conducted joint survey and subsequently with the help of TSM surveyor prepared the TSM survey maps for 19 villages viz. Aya Nagar, Chattarpur, Neb Sarai, Sahoorpur, Rajpur khurd, Devli, Asola, Bhati, Maidangarhi, Saidulajab, Satbari, Jaunapur, Dera Mandi, Tughalakabad, Pul Pehlad Pur, Rajokri, Rangpuri, Ghitorni and Mahipalpur. Duly signed Maps by the concerned revenue officials have been handed over to Forest Department. Copies of the said 19 maps along with a consolidated map are marked and annexed as ANNEXURE-2 (Colly).
- 4. That the Revenue Department while preparing the maps have shown separately in different colours the exact status of land. The encroachment free Forest land has been shown in green colour. The land where Tatima is not available is shown in green colour with blue.

dots. The encroachment on the Forest land has been shown in brown colour strips and lands allotted to the Govt. Departments have been shown in the pattern of stars on the green colour.

- 5. That, the complete list of allotments has been prepared with the details of khasra numbers, area, date of allotment and the department/agency to which the allotment were made. The list of allotments is annexed and marked as **ANNEXURE-3**. It was found that these allotments post 1994 notification have been made without proper approval in accordance to Law. An inquiry has been ordered with the following terms of reference:
  - Circumstances in which these allotments have been made without obtaining proper approval in accordance with law;
  - ii. Identifying the officers/ officials responsible for above lapse;
  - iii. Suggesting further course of action to prevent any such lapse;
  - iv. Ascertaining the present status of use of these allotted land parcels and identifying the steps, if any, that may be taken to meet the requirement of law post facto.

Copy of the Order in this regard is at ANNEXURE-4.

- 6. It is further submitted that in cases of land where *Tatima* is not available, the concerned SDMs/RAs have already initiated the process to complete the work.
- 7. Further, the following directions have been issued to ensure that such deviations/violations of law do not take place in future:

- Deputy Commissioners of Revenue Districts shall ensure that khasra numbers of all notified forest lands are entered in Revenue records immediately.
- ii. A mandatory reference shall be made to Dy. Conservator of forest concerned with a copy to Principal Chief Conservator of Forest before forwarding any proposal of allotment to check that the proposed land does not fall in notified forest lands. Director (Panchayat) shall not process any case of allotment of Gram Sabha Land unless a certificate that the land does not fall in notified forest area is received from Deputy Commissioners concerned.
- application is received in this regard, the Dy. Conservator of Forest shall also be informed with a copy to Principal Chief Conservator of Forest, however, the mutation of forest land shall not be carried out, if any mutation of forest land is done, Tehsildar concerned shall be personally held responsible and disciplinary action shall be taken against her/him as per rules.
- 8. That, the affidavit as directed by this Hon'ble Tribunal is being submitted before this Hon'ble Tribunal for kind consideration and undersigned assures that the orders passed by this Hon'ble Tribunal shall be complied timely in future.

DEPONENT

#### VERIFICATION:

I, the deponent above-named, do hereby solemnly affirm and declare that the contents of the present affidavit are true and correct to the best of my knowledge and belief and are based upon the documents available in the Department and nothing material has been concealed there from.

Verified at New Delhi on this \_\_\_\_\_ day of April, 2019.

DEPONENT

#### **JOINT STATUS REPORT**

1: That, this is in support to affidavit and in compliance of directions issued by this Hon'ble Tribunal vide order dated 11-03-2019. The following is submitted before this Hon'ble Tribunal.

Status of Demarcation and handing over of Forest Land as on 29-03-2019:-

		The second second	
5.5	lo Title	Area (Bigha-	Remarks
		Biswa)	2
1	Total area of	71310-18	t · · ·
Í	Ridge/Forest land	<b>!</b>	-
	in Southern Ridge	<u> </u>	:
2	Total area	70941-02	Area notified excess than
	demarcated with	**************************************	available in the Revenue
J.:i.ch	TSM	ļ	Record :-
			<b>369-16</b> Bigha- Biswa
2			i. Tughlakabad:-
i i			294-10 Bigha-
Active.			Biswa.
- - - -			ii. Pul Pehladpur:- 0- :
ĺ			05 Biswa.
i			iii. Rajokari:- 5-0
1			Bigha- Biswa.
avapasas as			iv. Rangpuri:- 15-01
			Bigha- Biswa.
+}			v. Mahipalpur:- 55-
İ	,		, 00 Bigha- Biswa.
			, <u>, , , , , , , , , , , , , , , , , , </u>
3	Total area of	65453-04	<b>5487-18</b> Bigha – Biswa
	Forest land		area not handed over as
	handed over to		explained below:-
· · · · · · · · · · · · · · · · · · ·	the Farest		i. <b>189-10</b> Bigha-
i in in in in in in in in in in in in in	Department		Biswa area under
Ī.		,	stay in Court
ľ			Cases.
! !			ii. <b>1995-13</b> Bigha-
		'	Biswa area under
			Tattima
1 ,	; ; ; ;		proceedings in
i,	  -  -  -		the Court of
	:		
سننتسا	<u> </u>		RA/SDM.

1502-

			i .
The state of the s			iii. The cases to be settled by the Forest Settlement Officer/ ADM:-  a. 245-04 Bigha - Biswa private area notified.  b. Area allotted to the Govt. Depts:- 3057-11 Bigha- Biswa.
4	The area under stay in court cases		The list of Court cases is enclosed as annexure <b>R5</b> .
	a. Stay after area handed over to the Forest Department	1180-01	
	b. Stay prior to handing over		<b></b>
5	Area under Min khasra nos. where Tattima proceedings initiated in the RA/SDM Court. (Hence not handed over).	1995-13	The list of Min Khasra nos. is enclosed as annexure <b>R6.</b>
6	The cases to be settled by Forest Settlement Officer/ ADM:  a. The private area		The list of Khasra nos. is annexed as annexure <b>R7</b> .
	notified as Forest land.	750	
	b. The area notified in excess than area available in the Revenue Record	369-16	The list of Khasra nos. is enclosed as annexure <b>R8</b> .
	c. Area	3057-04	The complete list of

	allotted to		allotments to the
	the Govt.		Government
***************************************	agencies		departments/agencies has
	-		been prepared with the
			details of khasra numbers,
	:		area, date of allotment and
-			the same is annexed and
F.			marked as ANNEXURE-
•			. 3
7	Boundary wall	i. Boundary	The village wise detail is
	constructed	wall	enclosed as annexure R9.
		length: -	
		11196	
	· ·	Meters.	
-	- !	ii. Fencing: -	
		1500	
	Pergentina or of the control of the	Meters.	and a services
• • • •	T	1 1 4 4 4 1 4 1	
8	No. of pillar fixed	3794	The village wise details is
in the second se	Tribe of present violation	<i>Q</i> , <i>S</i> ,	enclosed as annexure R9.
9	No. of Geo-	12573	The village wise details is
	Coordinates on		enclosed as annexure R9.
	HINE MAD		
10	the Map Total area under	4684-17	i. Village wise list of
10	Total area under encroachment	4684-17	i. Village wise list of encroachments
10	Total area under	4684-17	
10	Total area under	4684-17	encroachments
10	Total area under	4684-17	encroachments are enclosed as
10	Total area under	4684-17	encroachments are enclosed as annexure R10 to R26
10	Total area under	4684-17	encroachments are enclosed as annexure <b>R10</b> to
10	Total area under	4684-17	encroachments are enclosed as annexure R10 to R26 ii. 2368-07 Bigha- Biswa
10	Total area under	4684-17	encroachments are enclosed as annexure R10 to R26 ii. 2368-07 Bigha- Biswa Encroachment
10	Total area under	4684-17	encroachments are enclosed as annexure R10 to R26 ii. 2368-07 Bigha- Biswa Encroachment removed. The
10	Total area under	4684-17	encroachments are enclosed as annexure R10 to R26 ii. 2368-07 Bigha- Biswa Encroachment removed. The lists of khasra
10	Total area under	4684-17	encroachments are enclosed as annexure R10 to R26 ii. 2368-07 Bigha- Biswa Encroachment removed. The lists of khasra nos. from which
10	Total area under	4684-17	encroachments are enclosed as annexure R10 to R26 ii. 2368-07 Bigha- Biswa Encroachment removed. The lists of khasra nos. from which encroachment
10	Total area under	4684-17	encroachments are enclosed as annexure R10 to R26 ii. 2368-07 Bigha- Biswa Encroachment removed. The lists of khasra nos. from which encroachment removed are
10	Total area under	4684-17	encroachments are enclosed as annexure R10 to R26 ii. 2368-07 Bigha- Biswa Encroachment removed. The lists of khasra nos. from which encroachment removed are enclosed as
10	Total area under	4684-17	encroachments are enclosed as annexure R10 to R26 ii. 2368-07 Bigha- Biswa Encroachment removed. The lists of khasra nos. from which encroachment removed are enclosed as annexure R27
10	Total area under	4684-17	encroachments are enclosed as annexure R10 to R26 ii. 2368-07 Bigha- Biswa Encroachment removed. The lists of khasra nos. from which encroachment removed are enclosed as annexure R27 iii. The lists of
10	Total area under	4684-17	encroachments are enclosed as annexure R10 to R26 ii. 2368-07 Bigha- Biswa Encroachment removed. The lists of khasra nos. from which encroachment removed are enclosed as annexure R27 iii. The lists of encroachments
10	Total area under	4684-17	encroachments are enclosed as annexure R10 to R26 ii. 2368-07 Bigha- Biswa Encroachment removed. The lists of khasra nos. from which encroachment removed are enclosed as annexure R27 iii. The lists of encroachments are forwarded to
10	Total area under	4684-17	encroachments are enclosed as annexure R10 to R26 ii. 2368-07 Bigha- Biswa Encroachment removed. The lists of khasra nos. from which encroachment removed are enclosed as annexure R27 iii. The lists of encroachments are forwarded to the Special Task
10	Total area under	4684-17	encroachments are enclosed as annexure R10 to R26 ii. 2368-07 Bigha- Biswa Encroachment removed. The lists of khasra nos. from which encroachment removed are enclosed as annexure R27 iii. The lists of encroachments are forwarded to the Special Task Force (STF) under
10	Total area under	4684-17	encroachments are enclosed as annexure R10 to R26 ii. 2368-07 Bigha- Biswa Encroachment removed. The lists of khasra nos. from which encroachment removed are enclosed as annexure R27 iii. The lists of encroachments are forwarded to the Special Task
10	Total area under	4684-17	encroachments are enclosed as annexure R10 to R26 ii. 2368-07 Bigha- Biswa Encroachment removed. The lists of khasra nos. from which encroachment removed are enclosed as annexure R27 iii. The lists of encroachments are forwarded to the Special Task Force (STF) under
10	Total area under	4684-17	encroachments are enclosed as annexure R10 to R26 ii. 2368-07 Bigha- Biswa Encroachment removed. The lists of khasra nos. from which encroachment removed are enclosed as annexure R27 iii. The lists of encroachments are forwarded to the Special Task Force (STF) under Chairmanship of

				immediate action and arrangement
				' "
		entrii n		of necessary
				Police Force,
			iv.	The religious
				structures under
				encroachment are
				referred to the
				Religious
	- ·			Committee, Delhi
[				for necessary
				action.

- 1. That, the Revenue department and Forest department have conducted joint survey and subsequently with the help of TSM surveyor prepared the TSM survey maps for 19 villages viz. Asola, Bhati, Chattarpur, Aya Nagar, Maidangarhi, Satbari, Sahoorpur, Saidulajab, Neb Sarai, Jaunapur, Dera Mandi, Devli, Rajpur khrud, Tughalakabd, Pul pehlad pur, Rajokri, Rangpuri, Ghitorni and Mahipalpur. Dulý signed Maps by the concerned revenue officials have been handed over to Forest Department. Copies of the said 19 maps along with a consolidated map are marked and annexed as ANNEXURE-2 (Colly).
- 2. That the Revenue Department while preparing the maps have shown separately in different colours the exact status of land. The encroachment free Forest land has been shown in green colour. The land where *Tatima* is not available is shown in green colour with blue dots. The encroachment on the Forest land has been shown in brown colour strips and lands allotted to the Govt. Departments have been shown in the pattern of stars on the green colour.

3. That, the complete list of allotments has been prepared with the details of khasra numbers, area, date of allotment and the department/agency to which the allotment were made. The list of allotments is annexed and marked as **ANNEXURE-3**. It was found that these allotments post 1994 notification have been made without proper approval in accordance to Law. An inquiry has been ordered with the following terms of reference:

- Circumstances in which these allotments have been made without obtaining proper approval in accordance with law;
- ii. Identifying the officers/ officials responsible for above lapse;
- iii. Suggesting further course of action to prevent any such lapse;
- iv. Ascertaining the present status of use of these allotted land parcels and identifying the steps, if any, that may be taken to meet the requirement of law post facto.

Copy of the Order in this regard is at ANNEXURE-4.

- 4. It is further submitted that in cases of land where *Tatima* is not available, the concerned SDMs/RAs have already initiated the process to complete the work.
- 5. Further, the following directions have been issued to ensure that such deviations/violations of law do not take place in future:
  - i. Deputy Commissioners of Revenue Districts shall ensure that khasra numbers of all notified forest lands are entered in Revenue records immediately.

- ii. A mandatory reference shall be made to Dy. Conservator of forest concerned with a copy to Principal Chief Conservator of Forest before forwarding any proposal of allotment to check that the proposed land does not fall in notified forest lands. Director (Panchayat) shall not process any case of allotment of Gram Sabha Land unless a certificate that the land does not fall in notified forest area is received from Deputy Commissioners concerned.
- iii. No mutation of forest land shall be effected. If any application is received in this regard, the Dy. Conservator of Forest shall also be informed with a copy to Principal Chief Conservator of Forest, however, the mutation of forest land shall not be carried out, if any mutation of forest land is done. Tehsildar concerned shall be personally held responsible and disciplinary action shall be taken against her/him as per rules.

DM (South)

DCF (South)

#### ANNEXURE-R3

## LIST OF LAND ALLOTED TO THE COVT. DEPARTMENTS (TO BE SETTELED BY FOREST SETTELMENT OFFICER/ADM)

SL NO.	KHASRA NO.	AREA	ALLOTTEE	DATE OF ALLOTMENT	FINAL ALLOTMEN
	1			į.	APPROVED BY
	ALLOT	ment prior to	D NOTIFICATION IN THE Y	EAR 24/5/1994	
<del></del>		P.PF	FARE CHARTARNIA		
1	89	4-16	LLAGE CHATTARPUR   GOVT.SCHOOL	Prior to 1989	*Allotted t
				1 2.103	Gram.
2	90	4-16	GOVT. SCHOOL	Prior to 1989	Pradhan *Aliotted b
-	30		OOM F. BOUDGE	1 LUM 10 TAGA	Gram
				<u>.</u>	Pradhan
3	95	4-16	GOVT. SCHOOL	Prior to 1989	"Allotted b
		· V			Gram Pradhan
4	96	4-16	GOVT. SCHOOL	Prior to 1989	*Allotted b
		<u> </u> :  :	re reaches		Gram
5	158	4-16	DELHI JAL BAORD	02.02.1994	Pradhan GNCT of
					Delhi
6	159	4-12	DELHI JAL BAORD	02.02.1994	GNCT of
· · · · · · · · · · · · · · · · · · ·	<u> </u>		LAGE RAIPUR KHURD		Delhi
		¥4la	LANE RAIE VA SAURIV		
7	172	1-0	NCIPM (ICAR)	06.01.1989	*Allotted b
	· · · · · · · · · · · · · · · · · · ·			1	Gram
<del></del>	173	1-1	NCIPM (ICAR)	06.01.1989	Pradhan *Allotted b
	frankrudia.	ge	Annual are Colombial		Gram
).	174	1-0	Water Control	1 00 00 000	Pradhan
F.	11.5.44	1-0	NCIPM (TEAR)	06.01.1989	*Allotted by
			<u> </u>	-	Pradhan
.0	175	4-0	ncipm (icar)	06.01.1989	"Allotted by
	×				Gram. Pradhan
					Khurd
1	1.76	4-16	NCIPM (ICAR)	06.61.1989	*Allotted by
		Make management	·	.[	Gram
2	177	15-₹	NCIPM (ICAR)	06.01,1989	Pradition *Allotted by
·,•		s rival			Gram
3	179	4-10	NCIPM (ICAR)	06.01.1989	Pradhan *Aliotted by
·			Trustini (Baret)	1 00.01.1202	Gram
<del></del>	1000				Pradhan
4	185/2	1-15	NCIPM (ICAR)	06.01.1989	*Allotted by
		Personal			Gram Pradhan
5	186	3-16	NCIPM (IČAR)	06.01.1989	*Allotted by
	-	1			Gram
6	192	1-16	NCIPM (ICAR)	06.01.1989	Pradban *Ailotted by
İ					Grain
7.	193	4-16	NCIPM(ICAR)	180 184 1 1 10 mm	Pradhan
	⊸~ <del>**</del>	-3*()	marminard	06.01.1989	*Allotted by Gram
	A 50.2	12		· · · · · · · · · · · · · · · · · · ·	Pradhan
3	194	5-18	NCIPM(ICAR)	06.01.1989	*Allotted by
	<u>.</u> .	1			Gram Pradhan
3	20	1-15	RASTA	SIZRA ROAD	During
)	210	0.40	75 47 500 2		Chakbandi
1	G.LU.	2-18	RASTA	SIZRA ROAD	During
	44	1-06	RASTA	CPZEA PODICE	Chakbandi
			TAMBEM	SIZRA ROAD	During Chairbands
	<del>4</del> 0	6-03	RASTA	SIZRA ROAD	Chakbandi During
	4.74			- 4-10-1 120-1120	During Chakbandi
	171	5-13	RASTA	SIZRA ROAD	During
<del></del>		<u> </u>	F		Chakbandi

24	195	2-18	RASTA	SIZRA ROAD	During Chakbandi
<del></del>			VILLAGE AOSLA	·	
25	1754	29-3	20 PF PLOTS	27.07.1983	*Allotted by Gram Pradhan
,			VILLAGE BHATI		-
A	Nu	Nil	Nil	Nil	NH
26	1 ixti	1 1 1 1 1 1 1 1 1 1 1 1 1 1 1 1 1 1 1 1	VILLAGE NEB SARAI		
27	I Nu	Nil	Ni	Nil	Nil
<u> </u>	I MILE	¥	ILLAGE MAIDAN GARHI		0.411 2 l
28	569 MIN	85-0	CASE PENDING	1985-86	*Allotted by Grain Pradha
29	687/570	32-5	IGNOU	20.07.1993	GNCT of Delh
30	631	129-0	IGNOU	20:07.1993	GNCT of Delh
			ILLAGE SAIDULAJAB Primary School &	Prior to 1989	*Allotted by
31	254	9-12	Recreation Centre	Eller Ed Lide	Gram Pradha
32	221 Min	90-0	DTTDC Pive Sense Park.	29.03,1985	GNCT of Deih
	<u> </u>		VILLAGE JONAPUR		
					•
33-	56/2	4-16	Marfat Neem Karob Serva Trust (lease agreement for 99 Years)	10.02.1992	GNCT of Delh
34	66/3	4-16	Marfar Neem Karoli Sawa Trust (lease agreement for 99	10,02,1992	GNCT of Deit
35	56/4	2-19	Years)  Marfot Neem Karol Sewa Trust (lease agreement for 99	10.02.1992	GNCT of De)!
36	66/5	4-16	Years) Marfat Neem Karol Sewa Trust (lease agreement for 99	10.02,1992	GNCT of Deli
		4-5	Years) Marfat Neem Karol	10.02,1992	GNCT of Dell
37	66/6		Sewn Trust (lease agreement for 99 -Years)		100,000
38	66/7	3-16	Marfat Neem Karol Sewa Trust (lease agreement for 99 Years)	10.02.1992	GNCT of Del
39	66/8	4-12	Marfat Neem Karoi Sewa Trust (lease agreement for 99 Years)	10.02.1992	GNCT of Deli
40	66/9	4-16	Marfat Neem Karol Sewa Trust (lease agreement for 99 Years)	10,02,1992	GNCT of Deli
41	86/12	4-16	Marfat Neem Karol Sewa Trust (lease agreement for 99 Years)		GNCT of Del
4/2	66/13	3-5	Marfat Neem Karol Sowa Trust (lease agreement for 99 Years)		GNCT of Del
43	66/14	\$-3	Marist Neem Kard Sewa Trost Dease agreement for 99 Years]		GNCT of Del
44	66/15	4-16	Markit Neem Karol Sewa Trust (lease agreement for 99 Years)	10.02.1992	GNCT of Del

	66/17	5-18	Marfat Neem Karoli	10.02.1992	GNCT of Delhi
5	40/11/	3-10	Sewa Trust (lease agreement for 99 Years)		
6	66/18	2-6	Marfat Neem Karoli Sevra Trust (lease agreement for 99	10.02.1992	GNC <b>T o</b> f Delhi
7	66/19	4-16	Years) Marfet Neem Karoli Sewa Trust (lease agreement for 99	10.02.1992	GNCT of Delhi
48	66/22	4-16	Years) Mariat Neem Karoli	10.02.1992	GNCT of Dellai
			Sewa Trust (lease agreement for 99 Years)		
49	66/23/1	1-18	Marfat Neem Karoll Sewa Trusti[lease agreementior 99 Years]	10.02.1992	GNCT of Delhi
50	66/23/2	1-14	Marfat Neem Karoli Sewa Trust (lease agreement for 99 Years)	10.02.1992	GNCT of Delhi
51	66/24	4-16	Marfat Neem Karoli Sewa Trust (lease agreement for 99	10.02.1992	GNCT of Delhi
52	66/25	A.I.G	Years] Marfat Neem Karoli Sewa Trust (Jease agreement for 99 Years)	10.02.1992	GNCT of Deihi
<b>5</b> 3	66/26	0-12	Mariat Neem Karbli Sewa Trust flease agreement for 99 Years)	10.02.1992	GNCT of Delhi
54	80//2	5-12	Marfat Neem Karoli Sewa Trust Jease agreament for 99 Years)	10.02.1992	GNCT of Delhi
55	80//3	2-13	Marfat Neem Karoli Sewa Trust (lease agreement for 99 Years)	10,02,1992	GNCT of Delhi
56	80//4	4-16	Marfat Neam Karoli Sewa Trust (lease agreement for 99 Years)	10.02,1992	GNCT of Delhi
57	80//5	4-16	Marfat Neem Karoli Sewa Trust (lease agreement for 99 Years)	10.02.1992	GNCT of Delh
58	80//6	4-16	Marfat Neem Karoli Sewa Trust (lease agreement for 99 Years)	10.02.1992	GNCT of Delh
59	80//7	4-16	Marfat Neem Karob Sewa Trust (lease agreement for 99 Years)	10.02.1992	GNCT of Delfi
60	80//8	4-16	Marfat Neem Karoli Sewa Trust (lease agreement for 99 Years)	10.02.1992	GNCT of Delh
61	80//9/1	1.8	Marfat Neem Karol: Sewa Trust (lease agreement for 99 Years)	10,02,1992	GNCT of Delb
62	80/59/2	2-5	Marfat Neam Karoli Sewa Trust (lease agreement for 99 Years)	10.02.1992	GNCT of Delt
63	80//13	4-16	Marfat Neem Karon Sewa Trust (lease agreement for 99 Years)	10.02.1992	GNCT of Dell

-

			i		
4.	80//14	4-15	Marfat Neem Karoli	10.02.1992	GNCT of Delbi
4.	and tra	1	Sewa Trust (lease		
			agreement for 99.		
			Years)	10.02.1992	GNCT of Delhi
5	80//15	4-16	Marfat Neem Karoli	10.024733	OHO! OF Deni
• 1	06/7.4-	1	Sewa Trust (lease		
- 1	<i>y</i> .	1	agreement for 99		
1	·		Years) Marfat Neem Karoli	10.02.1992	GNCT of Delhi
6	80//16	4-16	Martet Meem Marton	10,02,23,02	<b></b> ,
1			Sewa Trust (lease agreement for 99	·	
. 4	•		Years)	<u> </u> 	
	· ·	<u> </u>	Marfat Neera Karoli	10.02.1992	GNCF of Delhi
57	80//17	4-16	Sewa Trust (lease	1 40.000	
. ]			agreement for 99		
			Years		
			Marfat Neem Karoli	10,02,1992	GNCT of Delhi
68	80//18	4-16	Sewa Trust (lease		1
		•	agreement for 99		
		Ì	Years)		<u> </u>
	<u> </u>	<del>ن در در در در در در در در در در در در در </del>	LLAGE DERA MANDI		
			LIMITE POLITICAL		
				Prior to 1989	*ALLOTTED
59	296	23-16	GOVERNMENT	kunt m 1303	BY PRADHAN
			SCHOOL	Prior to 1989	*ALLOTTED
70	215	2-16	SAMSHAN BHUMI	ELINE IN TAGA	BY PRADHAN
	1			08.02.2008	GNCT of Delhi
71	<b>3</b>	77-13	DELHI JAL BOARD	08.02,2008	GNCT of Delhi
72	69/24	1-12	MCD School	Prior to 1989	GNCT of Belhi
73	103/20/1	2-7	Govt School	Prior to 1989	1 (MACT OF DERIV
			VILLAGE RAJOKARI	24-01-91	GNCT of Delhi
<del></del>	1	4-16	Education	24-01-91	disc t by benn
74	* 1850		department	24-01-91	GNCT of Delhi
		4-16	Education	24-01-91	disca or worsi.
75	1851		department	24-01-91	GNCT of Delhi
·-···	1	4-16	Education	74-01.71	Jules Al Della
76	1852		department	Z4-01-91	GNCT of Delh
	1	5-8	Education	\$4-NI-AI	AUCT OF DAME
77	1853		department	24-01-91	GNCT of Delh
		3-2	Education	24-01-91	Girt to best
78	1855		department	24-01-91	GNCT of Delh
		4-17	Education	24-01-91	Gradi or Dem
79	1857		department	24-01-91	GNCT of Delh
<del>,,</del>		5-9	Education	7.4-0.T-AT	Gisc1 of acis
80	1958		department	24-01-91	GNCT of Delh
		4-0	Education	24-01-71	Oliver or Grand
81	1859		department	24-01-91	GNCT of Dalh
	į.	4-7	Education	24-01-91	OMCT BY Dawn
82	1861	<u> </u>	department	24-01-91	GNCT of Delh
		4-16	Education	24-01-91	GWCIDEDGW
83	1862		department	54.04.04	GNCT of Delf
<del></del>		4-16	Education	24-01-91	GIACT OF REIL
84	1863	<u> </u>	department	37.54.04	GNCT of Delt
		4-16	Education	24-01-91	1 0000000000000000000000000000000000000
85	1,854	. [	department	04.04.04	GNCT of Delk
, <u>, , , , , , , , , , , , , , , , , , </u>	-	4-16	Education	24-01-91	CINCIDIES
86	1873		department	74.01.03	GNCT of Dell
<u> </u>	*	4-16	Education	24-01-91	GINDING
87	1874		department	24-01-91	GNCT of Dell
<del></del>		4-16	Education	三 三 三 三 三 三 三 三 三 三 三 三 三 三 三 三 三 三 三	SINCI DI MED
88	1675		department	Z4-01-91	GNCT of Dei
1	7.	1-7	Education	24-07-27	CHAPT OF DAIL
89	1876		department	24-01-91	GNCT of Del
		1-17	Education	74-01-21	1 0.701 01 001
90	1877		department	24-01-91	GNCT of Del
		2-10	Education	E-4-0321	1 14 m 1 0 1 10 10 10 10 10 10 10 10 10 10 10
91	1879		department.	24-01-91	GNCT of Del
	.	4-3	Education	₹#-0T-AT	GMCI OI DEI
92	1881	<u> </u>	department	36.04 04	GNCT of Del
	Ì	4-8	Education	24-01-91	GIACT OF DET
93	2052		department		GNCT of Del
	2053	6-0	Edication	24-01-91	UNUT OF DE
94		<u>1</u>	department		
	2054	5-3	Education	24-01-91	GNCT of Del
		1.	department		
95		Î · .	· · · · · · · · · · · · · · · · · · ·		
95		3-9	Education	24-01-91	GNCT of Del
95 96	2055	3-9	· · · · · · · · · · · · · · · · · · ·	24-01-91 24-01-91	

		W+2+	department		<u> </u>
·:.	1331	3-8	DDA	30-03-81	GNCT of Delhi
98		1.1	DDA.	30-03-81	GNCT of
99 100	1335	2-6	-	30-03-81	Delhi GNCT of
101	1336	6-13	DDA		Delhi GNCT of
· · ·	1337	6-4	DDA	30-03-81	Delhi GNCT of
102	1338		DDA	30-03-81	Delhi GNCT of
103	1339	4-16	DDA	30-03-81	Delhi GNCT of
104	1340	3-5	DDA	30-03-81	Delhi
105	1341	6-7	DDA	30-03-81	GNCT of Delhi
106	1342	5-19	DDA	30-03-01	GNCT of Delhi
107	1348	4.8	DDA I	30-03-81	GNCT of Delhi
108	1344	3-12	DOA	30-03-81	GNCT of Delhi
109	1345	2-12	DDA	30-03-81	GNCT of Delhi
110	1346	6-8	DDA	30-03-81	GNCT of Delhi
111	1347	4-16	DDA	30-03-81	GNCT of
112		4-16	DDA	30-03-81	Delhi GNCT of
113	1348	4-16	DDA	30-03-81	Delhi GNCT of
114	1349	4-15			Delhi GNCT of
<u>.</u>	1350	4-16	DDA	30-03-81	Delhii GNCT of
115	T351		DDA	30-03-81	Delhi GNCT of
116	1392	4-16	DDA	30-03-81	Delhi GNCT of
117	1353	4-16	DDA	30-03-81	Delhi
<b>1</b> 18	1354	4-16	AGO	30-03-81	GNCT of Delhi
119	1355	4-16	DDA	30-03-81	GNCT of Delhi
120	1356	4-16	DDA	30-03-81	GNCT of Delhi
121	1357	4-16	DDA	30-03-81	GNCT of Delhi
122	1358	4-16	DDA	30-03-81	GNCT of Delhi
123	1359	4-16	DDA	30-03-81	GNCT of Dello
124	1360	4-15	DDA	30-03-81	GNCT of
125	<u></u>	4,16	DDA	30-03-81	GNCT of
126	1361	4-16	DDA	30-03-81	Della! GNCT of
127	1362	4-16.			Delhi GNCT of
128	1363	4-16	DDA	30-03-81	Delhi GNCT of
129	1364	4-12	DDA	30-03-81	Delhi GNCT of
	1365	248	DDA	30-03-81	Delhi GNCT of
130	1366		DDA	30-03-81	Delhi GNCT of
131	1,367	2.9	DDA	30-03-81	Delhi
132	1,362	6.0	DDA	30-03-81	GNCT of Delhi
133	1383	4-16	DDA	30-03-81	GNCT of Delbi
134	1384	3-4	DDA	30-03-81	GNCT of Delhi
135	1385	4-16	DDA	30-03-81	GNCT of

λ 			<del>,</del>	<del></del>	Delhi
136	1512	4-16	ÐDA <sub>.</sub>	30-03-81	GNCT.of Delhi
137	1517	2-16	DDA	30-03-81	GNCT of Delhi
138	1518	4-16	DDA	30-03-81	GNCT of Delhi
139	1519	436	DDA	30-93-81	GNCT of Delbi
140	1741	9-4	DDA	30-03-81	GNCT of Delhi
<del></del>	<del>4) ( = , 2, 12, 111, 32, 111, 32, 111, 34, 111, 111, 111, 111, 111, 111,</del>	V	ILLAGE Mahipalpur		1.000
· *	834	2-0	DOA	÷	GNCT of
141				5,10,89	Delhi
	838/1	1-10	DDA	5/40/63	GNCT of
142		N		5.10.89	Delbi
	938/2	1-12	DDA		GNCT of
143				5.10.89	Delhi
	838/3	3-2	DDA		GNCT of
144				5.10.89	Delhi
	839/2	2-4	DDA		GNCT of Deily
145	1			5.10.89	
	840	2-16	DÐA	الماسي <b>ة الماسية الماسية الماسية الماسية الماسية الماسية الماسية الماسية الماسية الماسية الماسية الماسية الماس</b>	GNET of Delhi
146	841/1	2 45		5.10.89	
4 29	041/1	2-10	DDA		GNCT of Delhi
147	841/2	1-7	DDA	5,10,89	GNCT of
148					Delhi
140	841/3	1-2	DDA	5.10,89	GNCT of
149		Ì	er er er er er er er er er er er er er e		Delhi
ATY	843/2	1-2	DDA	5.10.89	GNCT of
LSD .				5.10.89	'Delhi
	842/5	5-17	DDA	3,10,89	GNCT of
151		niroga .	ļ.	5.10.89	Delhi
	876/2	4-10	DDA	G7.M.G7.G7	GNCT of
LSZ:				5.10.89	Delbi
	879/1/2	1-3	DDA		GNCT of
53				5.10.89	Delhi
	979/2	1-5	DDA		GNCT of
84	**************************************			5.10,89	Delhi
-	880/1	1-2	DDA		GNCT of Dethi
\$5	881/1	1		5.10.89	
[	corts	3-2	DDA		GNCT of Delhi
56	1315/2	0-19	DDA	5.10.89	
ţ	*	9-63	D.U.A.	. [	GNCT of Delhi
57	Total	1066-19		5.10:89	
- Friends	(Pre Notification	1		PRINCIPLE TRANSPORT	
<u> </u>	1994) ALLOTM	ENT APTER THE	NOTIFICATION IN THE	VESD 34 /E Hon :	<u> </u>
<del></del>				1000 64/3/1384	· · · · · · · · · · · · · · · · · · ·
1	32/1	2-06 VILI	AGE CHATTARPUR MCD	09.07.2001	CMCW
ļ ^	*		2.25.44	62.07.2001	GNCT of Delhi

159	143/1	2:10	MCD	09.07.2001	GNCT of
160	144/1	2-0	MCD	09.07.2001	Delhi GNCT of
161	₹45/1	0-98	MCD	09.07.2001	Delhi GNCT of
162	280	8-02	MCD:	09.07.2001	Delhi GNCT of
163	298/2	0-07	MCD	09.07.2001	Delbi GNCT of
164	28	4-16	DTTBC	15.02.2010	Delhi GNCT of
165	30	4-16	DTTDC	15.02.2010	Delhi GNCT of
166	133	2-0	TRANSFORT	26.04.2005	Delht GNCT of
167	179	5-4	DÉPTT. TÍTE	15.06.2006	Delhi GNCT of
168	180	5-8	TTC	15,06,2006	Delhi GNCT of
169	281	4-15	1.7.2	15.06.2006	Delhi GNCT of
170	182	4-4	7.T.E	15.06,2006	Delhi GNCT of
171	183	3-5	DHS FOR HOSPITAL		Delhi GNCT of
172	184	4-16	DHS FOR HOSPITA		Delhi GNCT of
173	185	4-16	DHS FOR HOSPITAL		Delhi
174	186	4-16			GNCT of Delhi
75	188		DHS FOR HOSPITAL		GNCT of Delhi
76	1	4-16	DHS FOR HOSPITAL		GNCT of Delhi
	189	4-0	DHS FOR HOSPITAL	, ,,,,,,,,,,,,,,,,,,,,,,,,,,,,,,,,,,,,,	GNCT of Delbi
77	190	6-12	DHS FOR HOSPITAL		GNCT of Deihi
78	191	4.9	DHS FOR HOSPITAL	18.09.2007	GNCT of Délhi
79	192	4-16	DHS FOR HOSPITAL	18:09.2007	GNCT of Delhi
80	193	4-7	DHS FOR HOSPITAL	18.09,2007	GNCT of Delhi
	4.	VIL	LAGERA)PUR KHURD		
81	Níi	Nat .	Nil VILLAGE ASOLA	Nil	Nii
82	1593	26-5	DIRECTORATE OF EDU. NOT OF DELHI	28.01.2015	GNCT of
93	1643	1-0	CHAUPAL	2007	Delhi GNCT of
34	1157	6-2	DRI'H! BOTICE	25.03.2015	Delhi GNCT of
<del></del>	<del></del>		1 1 1 1 1 1 1 1 1 1 1 1 1 1 1 1 1 1 1 1	<u> </u>	Delhi
5	1311	02-03	VILLAGE Bhati jal Board	19.12.2007	GNCT of
	· · · · · · · · · · · · · · · · · · ·	V	Department LLAGE NEB SARAI		Delht
6	420	0-8	Health Department for Dispensary	06.09.2011	GNCT of
7	96 MIN	4-4	Barat Ghar & Park	2004	Delhi GNCT of
3	74	4-16	DSHDC.	08.06.2007	Bejhi GNCT of
9	75.	4-11	DSHDC.	D8.06.2007	Delhi GNCT of
Õ ;	76	2-08	DSILDC.	08,06.2007	Delhi GNCT of
1 7	77	3-10	DSHDÇ.	08.06.2007	Delhi GNCT of
2   8	12	3-06	DSHDC.	08.06.2007	Delhi GNCT of
3 6	13:	4-14	DSHOC.	08.05.2007	Delhi GNCT of
<u> </u>	The state of the s	VIII	AGE MAIDANGARHI		Delhi
6	32	11-5	IGNOU University	25.11.2014	and to the second

195	391	5-15	Val V and and an and a		Delhi
وج	, 1987		SAARC UNIVERSIT	Y 25.11.2014	GNCT of Delhi
196	224	white is the	VILLAGE SAIDULAJAB		
740	624	26-15	DTTDC for Tourisu Complex	95.04.2005	GNET of Delhi
197	242	1-10	Rural Medical Society for Hospita	15.03,1994	GNCT of Delhi
198	277 m/n	10-7	DDH Development Deptt, for	23.07.2008	GNCT of Delhi
	A Part of the Part		construction of park.		
		- 1949 tallistanterist terter manifer en un de la grand	VILLAGE JAUNAPUR	<del>, , , , , , , , , , , , , , , , , , , </del>	
199	29//10	14-8	Education	17.02.2015	GNCT of
			Department	17.02.2015	Delhi
200		3-10	Education Department	17.02.2015	GNCT of Delhi
201		4-16	Education Department	17.02.2015	GNCT of Delhi
202	29//12/1	2-3	Education Department	17.02.2015	GNCT of Delhi
203	29//21/1	3-14	Education Department	17.02.2015	GNCT of Delhi
04	30//16	2-19	Education Department	17.02.2015	GNCT of Delhi
05	30//25	3-10	Education Départment	17,02,2015	GNCT of Delbi
06	31//S Min	2-19	Education Department	17.02.2015	GNCT of Delhi
07	31//7	1-10	Education Department	17.02.2015	GNCT of Delhi
90	29/1	3-10	Education Department	17.02.2015	GNCT of Delhi
)9	Z/1	Z-0	Education Department	17.02.2015	GNCT of Delhi
Ô	10	4-8	Education Department	17.02,2015	GNCT of Delhi
1	9/2	2-10	Education Department	17.02.2015	GNCT of Delhi
2	11	4-16	Education Department	17.02.2015	GNCT of Delhi
3	12/1	2-3	Education Department	17.02.2015	GNGT of Delhi
4	21/1	3-14	Education Department	17.02,2015	GNCT of Delhi
5	20	5-10	Education Department	17.02.2015	GNCT of Delhi
5	30/16	2-16	Education Department	17.02.2015	GNUT of Delhi
	25	3-10	Education Department	17.02.2015	GNCT of Delhi
	31/5 Min	2-19	Education Department	17.02.2015	GNCT of Delhi
	31/7	1-10	Education Department	17.02.2015	GNCT of Delhi
	105/1	4-16	Dy.Comm. (South Zone ) SDMC, For	24.02.2016	GNCT of Delhi

				•	
		The state of the s	primary school.		
721	105/2	2-12	Dy Comin. (South Zone ) SDMC, For construction of primary school	24.02.2016	GNCT of Delhi
227	105/10	2-10	Dy Comm. (South Zone ) SDMC, For construction of	24.02.2016	GNCT of Delhi
223	104/4	2-8	primary school  Dy.Comni. (South Zone J SDMC, Por construction of primary school	24,02,2016	GNCT of Delhi
224	104/5	3-12	Dy.Comm. (South Zone ) SDMC, For construction of primary school	24,02,2016	GNCT of Delhi
225	45//8 Min	0-6	MTNL.	17.05.2002	GNCT of Delhi
226	79/22	4-16	T.T.E , GNGTO	22,01,2013	GNCF of Delhi
227	79/23	4-7	T.T.E. GNCTD	27.04.2012	GNCT of Delhi
228	24/1/2 min	4-16	T.T.E, GNCTD	27.04.2012	GNCT of Delhi
229	80722	4-16	T.T.E. GNCTD	22.01.2013	GNCT of Delhi
230	80/23	4-16	T.T.E, GNCTO	31.10.2011	GNCT of Delhi
231	80/24	4-16	TTE GACTO	31.10.2011	GNCT of Delhi
232	80/25	4-16	T.T.E. GNCTD	31,10,2011	CNCT of Delhi
233	91/1	4-16	T.T.E, GNCTB	22.01.2013	GNCT of Delhi
234	91/2	4-16	T.Y.E, GNCTD	22.01.2013	GNCT of Delhi
235	91/3	4-16	T.T.E GNCTD	31.10.2011	GNCT of Delhi
236	91/4	4-16	T.A.B. GNOTO	31.10.2011	GNCT of Delhi
237	91/5	4-16	T.T.E, GNCTD	31.10,2011	GNCT of Delhi
238	91./6	4-16	T.T.E, ENCTD	31.10,2011	GNCT of Delhi
239	91/7	4-16	T.T.E, GNCTD	31,10,2011	GNCT of Delhí
240	91/8	4-16	T.T.E. GNCTD	31.10.2011	GNCT of Delhi
241	91/9	4-16	T.T.E, GNCTD	22.01.2013	GNCT of Delhi
242	91/10	4-16	T.T.E, GNCTD	22.01.2013	GNCT of Delhi
243	91//14	4-16	Education Department	31.10.2011	GNCT of Delhi
244	91//15	4-16	Education Department	31.10.2011	GNCT of Delhi
245	91//16	4-16	Education Department	31.10.2011	GNCT of Delhi

246	91//17	4-16	Education Department	31.10.2011	GNCT of Delhi
247	91//25	#-16	Education	31,10,2011	GNCT of
			Department		Delhi
248	92/2	<b>4~16</b> .	Education Department	22.01.2013	GNCT of Delhi
249	92/3	4-16	Education Department	27.04.2012	GNCT of Delhi
250	92/4/1/2	3-13	Education Department	27.04.2012	GNCT of Deibl
251	92/5	4-16	Education Department	22.01.2013	GNCT of Delhi
252	92/6	4-16	Education Department	22.01.2013	GNCT of Delhi
253	92/7	4-8	Education Department	22.01.2013	GNCT of Delhi
254	92/8	4-0.	Education Department	27.04.2012	GNCT of Delhi
255	92/9	4-16	Education Department	27.04.2012	GNCT of Delhi
(5 <del>6</del>	92/10	4-16	Education Department	27.04,2012	GNCT of Delia
57	92/11	416	Education Department	27.04.2012	GNCT of Delhi
58	92/12	4-16	Education Department	27.04.2012	GNCT of Delhi
59 5	92/13/1	1-16	Education Department	27.04.2012	GNCT of Delbi
<b>6</b> 0	92/13/2	1-16	Education Department	27.04.2012	GNCT of Delini
<b>Б</b> 1	92/19	5-0	Education Department	27.04.2012	GNCT of Delhi
62	92/20	4:15	Education Department	27.94.2012	GNCT of Delhi
63	92/21	4-16	Education   Department	27.04,2012	GNCT of Delhi
64	92/22	3.17	Education Department	27.04.2012	GNCT of Delhi
65	127	28-3	DSHDC	26.07.2007	GNCT of Delhi
56	129	6-11	DSNDC	26.07.2007	GNCT of Delhi
57	129	8-5	DSHOG	26.07.2007	GNCT of Delhi
¥8	130	23-2	PSTIDC	26.07.2007	GNCT of Delhi
9	131 Min	96-11	ĎSIIĎĆ	26.07.2007	GNCT of Delbi
	132 M(n	46-1	DSIIDC	26.07.2007	GNCT of Delhi
	79/2	4-0	For setting of Nature Care Home	22.01.2013	GNCT of Delhi
2	79/8/1	1-14	For setting of Nature Care Home	22.01.2013	GNCT of Delhi

Ċ					1.
27	3 79/8/2	2-17			
Lim-wood ab			For setting of Nature Care Home	22.01.2013	GNCT of Delh1
27	4 79/9	4-16	For setting of Nature Care Home	22.01.2013	GNCT of Delhi
27	5 79/12	<b>4-1</b> 6	For setting of Nature Care Home	22.01.2013	GNCT of Delhi
27	5 79/13/1	3-4	For setting of Nature Care Home	22.01.2013	GNCT of Delhi
27	7 79/13/2	1-12	For setting of Nature Care Rome	22.01.2013	GNOT of Delhi
270	3 79/18/1	1-18	For setting of Nature Care Home	22,01,2013	GNCT of Delhi
275	79/18/2	2-18	For setting of Nature Care Home	22.01.2013	GNCT of Deibi
280	79/19	4-16	For setting of Mature Care Home	22.01.2013	GNCT of Delhi
281	79/22	4-16	Por setting of Nature Care Home	22.01.2013	GNCT of Delhi
282	31/6 Min	1.7	Shri Ram Arpan Nidhi	22/01/2013	GNCT of Delhi
283	31/14	3-4	For setting of Nature Care House	22/01/2013	GNCT of Delbi
284	31/16	4-16	Shri Ram Arpan Nidhi	22/01/2013	GNCT of Delhi
285	31/23	2-15	Shri Kam Arpan Nidhi	22/01/2013	GNCT of Dethi
286	31/17	5.5.	Shri Ram Arpan Nidhi	22/01/2013	GNCT of Delhi
287	31/24	4-16	Shri Ram Arpan Nidhi	22/01/2013	GNCT of Delhi
288	31/25	4-16	Shri Ram Arpan Nidhi	22/01/2013	GNCT of Delhi
289	32/10/2	3-1	Shri Ram Arpan Nidhi	22/01/2013	GNCT of Deihi
290	32/11	4-7	Shri Ram Arpan Nidhi	22/01/2013	GNCT of Delhi
291	32/20	4-2	Sori Ram Arpan Nidhi	22/01/2013	GNCT of Delhi
292	32/21	4-7	Shri Ram Arpan Nidhi	22/01/2013	GNCT of Delhi
		VI.	Llage dera mandi		
293	56/8/2	1-0	GOVT: OF NCT OF DECHI DIRECTORATE OF EDUCATION	27-04-2015	GNCT of Delhi
294	56/13/1	4-10	GOVT. OF NCT OF DELHI DIRECTORATE OF EDUCATION	27-94-2015	GNCT of Delhi
95	123//4/1	1-12	DSHDC	16.10.2007	GNCT of Delhi
96	123//7	4-16	DSIIDC	16.10.2007	GNCT of Delhi
97	1.23//8	4-16	DSIPC	16.10.2007	GNCT of Delhi
98	123//13	4-16	DSHDC	16.10,2007	GNCT of Delhi

·					
299	123//14	4-15	DSIID¢	16.10.2007	GNCT of Delhi
300	55/16/2	0-7	Education Department, GNCTD	27/04/2015	GNCT of Delhi
301	182/20//2	3-16	DTC	26.11.2008	GNCT of Delhi
302	13	4-16	PTC	26.11.2008	GNCT of Delbi
303	14	4-16	DIC	26,11,2008	GNCT of Delhi
304	15	4-12	DIC	26.11,2008	GNCT of Delhi
305	1.6	4-18	DTC	26.11.2008	GNCT of Delhi
306	17	4-16	DTC	26.11.2008	GNET of Delhi
307	24//2	1-18	DTG	26.11.2008	GNCT of Delhi
308	25	4-19	PIC	26.11.2008	GNCT of Delhi
309	142//1	4-14	DSHDC	16.10.2007	GNCT of Delhi
310	142//2	4-16	DSNDC	16.10.2007	GNCT of Delhi
311	142//3/1	1.9	DSTIDE	16.10.2007	GNCT of Delhi
312	142//3/2	1-9	DSHDC	16.10.2007	GNCT of Delhi
313	142//4	4-06	DELIDE	16.10.2007	GNCT of Delbi
	142//5	4-15	DSNEC	16.10.2007	GNCT of Delhi
115	142//6	4-16	DSMDC	16,10.2007	GNCT of Delhi
16	142//7	4-9	DSNDC	16.10.2007	GNCT of Deliat
17	142//8/1	1.9	DSHIDC	16.10.2007	GNCT of Delhi
18	142//8/2	3-14	DSIIDC	16.10.2007	GNCT of Delhi
19	142//9	4-16	DSNDC	16.10,2007	GNCT of Defhi
	142//10	4-16	DSTIDE	15.10.2007	GNCT of Delhi
	1.42//11	4-16	DSIIDC	15.10.2007	UNCT of Delhi
	<b>42</b> //13/2	1-9	DSHDC	16.10.2007	GNCT of Deihi
	42//14 •	4-13	DENIDC		GNCT of Delhi
	42//25	4-19	PSINDC	.! !	GNCT of Dethi
5 1	43//1	4-16	DSHDC	16.10,2007	GNCT of Delhi

	*				
326	143//2	4-15	DSHDC	16.10.2007	- Charles 6
,		17.40	banbc.	10.10.2007	GNCT of Defhi
327	143//3	4-16	DSIIDC	16.10.2007	GNCT of Delbi
328	143//4	4×16	DSHDC	16.10.2007	GNCT of Delhi
329	143//5	4-16	DSHIPC	16.10.2007	GNCT of Delhi
330	148//6	4-16	DSHOC	16.10.2807	GNCT of Delhi
331	143//7	4-16	DSHDC	16.10.2007	GNCT of Deihi
332	1.43//8	4-16	DSHDC	16.10.2007	GNCT of Delhi
333	143//9	4-16	DSUDC	16.10.2007	GNCT of Delhi
<del>13</del> 4	143//10	4-16	DSHĐC	16.10.2007	GNCT of Delhi
335	143//11	4-16	DSIIDC	15.10.2007	GNCT of Delhi
336	143//12	4-16	DSHDC	16.10,2007	GNET of Delhi
37.	143//13	4-16	pzhoc	16.10.2007	GNCT of Delhi
38	143//14	4-16	DSHDC .	16.10,2007	GNCT of Delhi
39	143//15	4-16	painc	16.10.2007	GNCT of Delhi
40	143//15	4-16	DSUDE	16.10.2007	GNCT of Delhi
41	143//17	4-16	DSIIDC	16.10.2007	GNCT of Delhi
42	143//18	4-16	DSUDG	16.10.2007	GNCT of Delhi
43	143//19	4-16	DSIIDC	16.10.2007	GNCT of Delhi
(4	143//20	4-16	DEHDC	16.10.2007	GNCT of Delhi
15	143//21	4-16	DSTIDE	16.10.2007	GNCT of Delhi
5	143//22	4-16	DSIDC	16.10,2007	GNCT of Delhi
7	149//23	4-16	DSHDC	15.10.2007	GNCT of Defhi
8	143/24	4-16	DSINC	15.10.2007	GNCT of Delhi
9	143/25/1	1-12	DSIDC	16.10.2007	GNCT of Delhi
0	156//),	4-12	DSNDC	16.10.2007	GNCT of Delhi
1	156//2	4-12	DSLIDC	16.10.2007	GNCT of Delbt
2	156//3	4-12	DSHDC	16.10.2007	GNCT of Delhi

,					
353	156//4/1	3-12	DSNDC	16.10.2007	GNCT of Delhi
354	156//10	4-12	DERFOC	16.10.2007	GNCT of Delhi
355	156//11	4-12	DSIIDC	16.10,2007	GNCT of Delhi
356	156//20	4-12	DS(IDC	16.10.2007	GNCT of Delhi
357	156//21	4-12	DSIDE	15.10.2007	GNCT of Delhi
358	170//4	4-12	DSHDC	16.10.2007	GNCT of Delbi
359	1,707/8	4-16	DSIIDC	16.10.2007	GNCT of Delhi
360	170//9	4-15	DSIDC	16.10.2007	GNCT of Delhi
361	170//10	4-16	ositoc	16.10.2007	GNCT of Delhi
362	170//11	4-16	DSIIDE	16.10.2007	GNCT of Delhi
363	176//12	4-16	DSHDC	16.19.2007	GNCT of Dethi
364	1701/13	4-16	DSMDG	16.10.2007	GNCT of Delhi
365	170//17/2	0-12	DSHDC	16.10.2007	GNCT of Delhi
366	170//18	4-16	DSHIDC	16.10.2007	GNCT of Della
367	170//19	4-16	DSHDC	16,10.2007	GNCT of De)hi
368	170//20	4-16	DSHDC	16.10.2007	GNCT of Delhi
368	170//21	4-16	DSTIDC	16.10.2007	GNCT of Delhi
369	170//22	4-16	DSHDG	16.10.2007	GNCT of Delbi
370	170//23	4-16	DSHDC	16.19.2907	GNCT of Delbi
371	120//24/2	0-12	DSIDC	16.10.2007	GNCT of Delhi
		Ť.	ILLAGE RANGPURI	:	
378	771	5-14	DDA	22-86-99	CNCT of Delhi Board
79	1071	5-6	pwp	26-02-99	GNCT of Delki
	1072	2-14	PWD	26-02-99	GNCT of Delbi
	1250	4-10	DDA	07-01-99	GNCT of Delhi
	1261	<b>3-8</b>	DDA	07-01-99	GNCT of Delhi
83	1262	5-19	DDA	07-01-99	GNCT of . Deltu

	•		!		
384	1263	:5-3	DDA	07-01-99	GNCT of Delhi
395	1264	4:10	DDA	07-01-99	GNCT of Delhi
366	1329	6-0	DDA	07-01-99	GNCT of Delhi
87	13 <del>96</del>	4-13	DDA	07-01-99	GNCT of Delhi
88	1397	4.10	DDA	07-01-99	GNCT of Delhi
89	1421	4-15	PWD	26-02-99	GNCT of Delbi
90	1460	4-9	₽₩D	15-07-98	GNCT of Delhi
91	1461	4-16	PWD	15-07-98	GNCT of Dethi
92	1462	4-16	PWD	15-07-98	GNCT of Delhi
93	1463	4-16	PWD	15-07-98	GNCT of Delhi
14	1464	4-16	PWD	15-07-98	GNCT of Delhi
	1467	4-15	PWD	15-07-98	GNCT of Delbt
5	1471	4-16	PWD	15-07-98	GNCT of Delhi
6	1472	4-16	PWD	15-07-98	GNCT of Deihi
7	1473	A-16	PWD	15-07-98	GNCT of Delhi
	1474	4-16	PWD	15-07-98	GNCT of Delhi
1	1479	4-16	PWD	15-07-98	GNCT of Delhi
Ċ	1482	4-16	PWD	15-07-98	GNCT of Delhi
1	1484	4-16	PWD	15-07-98	GNCT of Delhi
3	1490	4-16	PWD	15-07-98	GNCT of Delhi
	1491	4-16	PWD	15-07-98	GNCT of Delhi
	(493	4-16	PWD	15-07-98	GNCT of Delki
	494	3-17	PWD	15-07-98	CNCT of Delhi
1	<b>4</b> 95/1	4-1.6	PWD	15-07-98	GNCT of Delhi
1	797	5-2	PWD	15-07-98	GNCT of Delhi
1	800	4-16	FWD	15-07-98	GNCT of Deihi
1	801	4-16	PWD	15-07-98	GNCT of Delta

	Grand Total (Fre+ Post Notifications)	3057-04	-		
. 7	Total (Post Notification 1994)	1990-15			
<b>+16</b>	1824	4-16	PWD	15-07-98	GNCT of Delhi
	1822	Tremanda 4 4 5	PWD	15-07-98	GNCT of Delhi
415	1821	4-16	PWD	15-07-98	GNCT of Delhi
414	1820	4-16	PWD	15-07-98	GNCT of Delhi
412 413	1819	<b>4</b> -16	PWO	15-07-98	GNCT of Delhi
411	1814	5-7	PWD	15-07-98	GNCT of Delhi
410	1812	3-2	PWD	26-02-99	GNCT of Delhi

\*Prior to 1989 the Gram Sabha lands were managed by the Panchayats and allotment was done by the Pradhan of respective Panchayats.

R-y

				ant valous form		
				Establis	31000 6-100 3100	
			St. Company of the			
				The state of the s		
・ 1 年 1 日本 1 日本 1 日本 1 日本 1 日本 1 日本 1 日本						
1 - Control of Landschaff						). 

#### Annexure-R5

# Area under Stay of Court Cases:-

	a under Stay of G					
S. No.	WPC / Case No.	Case Title	Order	Area and Kh.Nos.		
	Civil writ Petition	Radha Soami	NDOH-	Total area:-		
	no. 6579/2018	4 ' '	10/07/2019.	<b>696-10</b> Bigha-		
	(Asola Village)	Beas and	)" ·	Biswa		
		Anr v/s Govt	dated	I. Stay after		
		of NCT, Delhi	11/06/2018	handed over: -		
			the court	Total area :-		
	* •		directed for	<b>612-09</b> Bigha -		
	<b>1</b>		no coercive	Bíswa		
		·	action	(Kh.No. 1736		
			against the	(11-01), 1748		
***************************************	Political in the Control of the Cont		Petitioners till	• • • • • • • • • • • • • • • • • • • •		
	<b>1</b>		next date of	(6-5), 1746(36-		
			hearing. This	0), 1738 (0-		
		,	interim order	14), 1740 (5-		
	•		is still	07), 1742 (4-0),		
			continued.	1744 (25-11),		
				1750(170- 0),1573 (1-0),		
				1576 (19-12),		
				1552 (103-08),		
			· ·	1547 (5-4),		
Est				1517 (17-19),		
		in the same	-	1528 (8-0),1552		
				(23-10), 1521		
		· · · · · · · · · · · · · · · · · · ·		(14-09), 1523		
		1		(32-14), 1590		
				(0-7), 1586 (1-		
				12), 1582 (1-		
				09), 1506 (17-		
	ne de la companya de la companya de la companya de la companya de la companya de la companya de la companya de			14), 1498 (29-		
				10), 1500 (37-		
				19), 654 (8-0),		
				1490 (2-8))		
		,		village Asola.		
		· , .	ļ	Copy of order		
			·	enclosed		
		market in the state of the stat	****	R5(A).		
		i i i i i i i i i i i i i i i i i i i	· · · · · · · · · · · · · · · · · · ·	ii. Stay prior to		
		A sure la constante de la cons		hand over:-		
	· · · · · · · · · · · · · · · · · · ·	Since	.	Total area:-		
	-	م <del>ا</del>	!	<b>84-01</b> Bigha-		
				Biswa (Kh.No.		
				1435(43-05),		
<u> </u>				1437 (40-17))		
2		M/s Swastik	NDOH-	Total area :- 7-17		
1.	1	J				

W.P. (C ) NO: 12218/2015 & CM APPL.32437/2018 (Village Asola)	Construction & Builders Pvt, Ltd.	22/04/2019	Bigha – Biswa Stay prior to the hand over :- <b>7-17</b> Bigha- Biswa (Kh.No.1876/1310 (7-17)) Copy of order enclosed <b>R5(B)</b> .
WPC No. 9015/2018 (Bhati Village)	Radha Soami Satsang Beas v/s Govt. of NCT of Delhi	10/07/2019. In the	i. Stay after hand over:- Total area <b>433-05</b> Bigha- Biswa (Kh.No., 648 (3-06), 659 (5-00), 665(7-0), 666(7-0), 708 (20-00),712 (32-07),715 (34-10), 745(8-0). Copy of order enclosed <b>R5(C)</b> .  ii. Stay prior to hand over:- <b>70-0</b> Bigha-Biswa (Kh.No. 511 (10-05), 517 (2-13), 518 (0-02), 519 (1-04), 520 (2-19),521 (0-18), 526 (16-15),527 (5-12), 574 (7-7), 898 (2-10), 931 (10-0), 593 (9-03), 595 (1-00)
WPC No 10505/2018 (Bhati Village)	Anant Raj Ltd V/S Govt. of NCT of Delhi & Others	Pending NDOH- 30/07/2019	02)). Total area :- Stay after hand over: 119-2 Bigha- Biswa ( (Kh.No. 840 (35- 12),848 (6-11), 1478 (11-15), 1482 (5-4), 1486 (48-

	·		!	
The state of the s				17), 1488 (1-0), 1489 (3-4), 1490 (1-11) & 1512 (5- 8)). Copy of order enclosed <b>R5(D)</b> .
5	WP(C) No. 4029/2018 (Village Neb Sarai)	SOHAG DEVI AND OTHERS V/S GOVT.OF NCT OF DELHI (khasra no. 435, village Neb Sarai)	Pending NDOH 17-07-2019	Total area:- Stay after hand over <b>15- 05 Bigha- Biswa</b> (Kh.No. 435 (15- 5)) Copy of order enclosed <b>R5(E)</b> .
5	WP (C) 11246/2018 & C.M. 43680/2018 (Village Dera Mandi)	26/19 ,26/20 Min, 26/21 Min, 26/22	Stay Order Dated. 16.10.2018	Total Area: 16-12 bigha-biswa stay prior to the handover Copy of order enclosed R5(F).
	WP (C) 6479/2018 and 6569/2018 (Village Ghitorni)	628 (5-10) and 629/2 (5-10)	Stay Order Dated, 24.07.2019	Total area: 11-00 Bigha- Biswa. Copy of order enclosed R5 (G)

Total area under stay: 1369-11 Bigha- Biswa

- i. Stay after hand over: 1180-01 Bigha Biswa
- ii. Stay prior to hand over: 189-10 Bigha- Biswa

NOOH RICA)

3-30

# IN THE HIGH COURT OF DELHI AT NEW DELHI

+ W.P.(C) 6579/2018, CM APPL. Nos. 25104/2018, 25172/2018, 37747/2018, 42488/2018 & 45974/2018

RADHA SOAMI SATSANG BEAS & ANR ..... Petitioners

Through: Mr. Sandeep Sethi, Sr. Advocate with Mr. Pramod Kumar Ahuja,

Mr.Davinder Verma, Mr.H.S.Sharma. Mr.Deepak Khosla and Mr.Sohan

Kumar, Advocates.

versus.

GOVT OF NCT OF DELHI & ORS

.... Respondents

Through: Mr. Naushad Ahmed Khan, ASC

(Civil) GNCTD with Mohd. Tauheed Arshi and Ms. Mauisha Chauhan,

Advocates.

CORAM

- HON'BLE MR. JUSTICE LS.MEHTA

ORDER

0/0

04.02.2019

Previous order dated 26.11.2018 be complied with.

List on 10.07.2019.

Interim order to continue.

As prayed, copy of this order be given dasti under the signatures of Court Master.

FEBRUARY 04, 2019

LS.MEHTA, J

ORDER ettet. 11 1012018

IN THE HIGH COURT OF DELHI AT NEW DELHI

W.P.(C) 6579/2018

RADHA SOAMI SATSANG BEAS & ANR. Through:

.....Petitioners

Mr. Sanjeev Puri, Senior Adv., with Mr. Pramod Rumar Ahuja and Mr. H.S. Sharma,

Advocates.

Versus

GOVI OF NCT OF DELHI & ORS.

Through: Mr. Naushad Khan, Advocate for GNCID.

CORAM:

L

HON'BLE MS. JUSTICE SANGITA DHINGRA SENGAL HON'BLE MR. JUSTICE C. HARI SHANKAR

The present writ petition has been filed under Article 226 of the Constitution of India for issuance of a writ/order and/or direction in the nature of mandamus, certiorari or any other appropriate writ or direction for quasifing of order dated 28.11.2017, demarcation notice dated 28.11.2017, notice/notification dated 19.02.2018 and 01.03.2018, notice/notification dated 03.03.2018, all issued by respondent No. 2 and for issuance of a writtorder and/or direction in the nature of certionari or any other appropriate writ for quashing the map and report prepared by M/s. Dhyani Consultants Inc., demolition report dated 17,03:2018 of respondent No. 2 declaring the demolition carried by respondents on 14.03.2018 as null and void besides issuing writ of mandamus directing the respondents to initiate the process of

1257 ..........



demarcation of Village Asola, New Delhi as per law and to carry our consolidation of the entire land of Village Asola, Tehsil Saker, New Delhi.

- 2. Aggrieved by the action carried out by respondent No. 2, learned Senior Counsel appearing for the petitioners submits that the petitioner No. 1 is a legal and absolute owner and in possession of the land measuring 12 Bighas 03 Biswas comprised in Khasra Nos. as detailed in Para 9 (e) of the writ petition. He further submits that the respondent No. 2 carried out illegal demarcation and demolition of the property of the petitioner No. 1 without serving a notice and also violated the stay order dated 23.09.2017 granted by the Senior Civil Judge, Saket, New Delhi.
- Learned counsel appearing for the respondent No. 2 submits that it is impossible for them to issue notices to each person individually and therefore common public notices have been issued. Notice dated 19.02.2018 was issued by the office of Sub-Divisional Magistrate (Saket). Govt. of NCT of Delhi, M. B. Road, New Delhi with respect to Kinasra No. 1517 (17-19), 1528 (8-0), 1752 (103-8), 1750 (170-0), 1573 (1-0), 1748 (28-16), 1736 (11-01) 1735 (0-19), 1746 (36-0), 1744 (25-11), 1728 (131-0), 1354 (25-10), 1348 (11-13), 1435 (43-05), 1437 (40-17), 1632 (3-11), 1082 (0-11), 1593 (28-5), 654 (8-0), 1552 (23-10), 1479 (3-14), 1547 (5-4), 1576 (19-12), 1740 (5-7), 1742 (4-0), 447 (4-16), 1334 (13-4), 1498 (29-10), 1749 (6-5), 1500 (37-19), 1506 (17-14), 1495 of Village Asola Tehsil Saket followed by

SUNITA GOSAIN
ASTISIONI ROSINGERE
High Court of Dolhi

des

335



another notice dated 01.03.2018 with respect to Khasra Nos. 1517(17-19), 1528(8-0), 1752(103-8), 1750(170-0), 1573(1-0), 1748(28-16), 1736(11-01), 1735(0-19), 1746(36-0), 1744(25-11), 1728(131-0), 1354(25-10), 1348(11-13), 1435(43-05), 1437(40-17), 1632(3-11), 1682(0-11), 1593(28-5), 654(8-0), 1552(23-10), 1479(3-14), 1547(5-4), 1576(19-12), 1749(5-7), 1742(4-0), 447(4-16), 1334(13-4), 1498(29-10) 1749(6-5), 1500(31-19), 1506(17-14), 1495, 1643(32-15), 1667(38-1), 1668(28-15), 1661(0-15), 1332(58-7), 1601(0-8), 1521(14-9), 1523(32-14), 1590(0-7), 1586(1-12), 1582(1-9), 1510(15-17), 1490(2-8), 1724(59-06), 1738(0-14), and further notice dated 03.05.2018 with respect to Khasra Nos. 46(1-0), 447(4-16), 1082(0-11), 1437(40-17), 1435(43-05), 1632(3-11), 1513(08-06), 1517(17-19) and 1510(15-17) whereby all the encroachers were directed to remove all kinds of encroachments from aforesaid khasra numbers.

- 4. Learned Senior Counsel appearing for the petitioner No. I submits that none of the khasra no. mentioned in the aforesaid notices are within the occupation of the petitioner No. I and Khasra Nos. in the possession of the petitioner No. I have been detailed in para 9 (e) of the writ petition.
- 5. It is pertinent to notice that in the notice dated 19.02,2018, it is mentioned that "And whereas, the Supreme Court Monitoring Committee had visited District South in particular village Asola on 19/02/2018. The Committee had wade certain observations after

SUNITA GOSAIN
Asulatant Registrey
High Court of Delini
New Delini

\*5

1 hrs



seeing the unahthorized/illegal construction on the Govt./Forest/Goon Sabha land and had directed the District Task Force (district South) to take legal course of action to remove the same and submit action taken report within a week in this regard."

- Supreme Court Monitoring Committee has not been made a party to the present writ petition. Learned Senior Counsel for the petitioner No. I seeks time to move an appropriate application to implead the Supreme Court Monitoring Committee as respondent to the present writ petition. He further submits that there is a threat of demolition on the property of the petitioner No. I.
- 7. Learned counsel for the respondent No. 2 submits that he will request the concerned officers to hold their hands till 13.06.2018.
- 8. List on 13.06.2018.
- 9. No coercive steps shall be taken by the respondents till the next date of hearing.
- 10. Dasn under the signatures of the Court Master.

Sangita dhingra sehgal, J.

C. Hari Shankar, J.

JUNE 11, 2018

SUNITA GOSAÍN Associa de Sentini Hen Company

N D G H RE(B)

IN THE HIGH COURT OF DELHI AT NEW DELHI

W.P.(C) 12218/2015 & CM APPL.32437/2015 M/S SWASTIK CONSTRUCTION & BUILDERS PVT. LTD.

..... Petitioner

Through:

Mr.Kumar Vikram, Advocate

versus

UNION OF INDIA & ORS

..... Respondents

Through

Mr. Yeeshu Jain, Advocate with Ms. Jyoti Tyagi, Advocate for R-1. Mr.Naushad Ahmed Khan, ASC (Civil) GNCTD with Mr.Zahid

Hanief, Advocate.

CORAM:

HONBLE MR. JUSTICE LS.MEHTA

ORDER 08.02.2019

Counsel for the petitioner submits that in the order dated 07.12.2018, the name of the place is wrongly mentioned as 'Khasra No. 1314/1315 situated at C-2, A-16 Village, New Delhi.' instead of 'Khasra No. 1922/1314, 1315 situated at C-2/A, village Asola, New Delhi.' and prays that the order be modified.

The prayer is allowed.

The order dated 07.12.2018 is modified to the extent that 'Khasra No. 1314/1315 situated at C-2, A-16 Village, New Delhi.' be read as 'Khasra No. 1922/1314, 1315 situated at C-2/A, village Asola, New Delhi.'

Mr. Naushad Ahmed Khan, learned ASC submits that he has already filed the status report vide diary No.22209 dated 07.02.2019. Registry is

1318

directed to trace it and place on record.

Advance copy of the demarcation plan along with status report is supplied to the counsel for the petitionex.

Renotify on 22.04.2019.
Interim order to continue.

LS.MEHTA, J

FEBRUARY 08, 2019

ORDER 571 1399
07/10/18

S-7

IN THE HIGH COURT OF DELHI AT NEW DELHI W.P.(C) 12218/2015 & CM APPL 32437/2015

M/S SWASTIK CONSTRUCTION & BUILDERS PVI. LTD.

Through: Ms. Neha Walia, Petitioner in person.

versus

UNION OF INDIA & ORS

..... Respondents

Through:

Mr. Zahid Hanif, Advocate for Mr. Naushad Ahmed Khan, ASC,

Civil GNCTD.

CORAM:

HON'BLE MR. JUSTICE I.S.MEHTA

ORDER 07.12.2018

07.12.20

Mr. Naushad Abmed Khan, learned ASC was present before the Court in the morning session and now in the post lunch session, Mr. Zahid Hantef is present on his behalf.

The petitioner submits that the respondents are threatening of demolishing the structure raised on Khasra No. 1314/1315 situated at C 2, A-16 Village, New Delhi.

The revenue record shows that the ownership and possession is still with the petitioner.

In these circumstances, the respondents are directed to maintain status quo till the next date of hearing.

List on 08.02,2019.

I.S.MEHTA, J

DECEMBER 07, 2018 Pallovi

11/m NO 1111 AFCE

\$~.2**%** 

#### IN THE HIGH COURT OF DELHI AT NEW DELHI

+ W.P.(C) 9015/2018

RADHA SOAMI SATSANG BEAS

..... Petitioner

Through: N

Mr. Sandeep Sethi, Sr. Advocate with

Mr. Pramod Kumar Abuja,

Mr. Davinder Verma, Mr.H.S. Sharma,

Mr.Deepak Khosla and Mr.Sohan

Kumar, Advocates.

versus

GOVT, OF NCT OF DELHI AND ORS.

.... Respondents

Through:

Mr. Naushad Ahmed Khan, ASC (Civil) GNCTD with Mohd. Tauheed Arshi and Ms. Manisha Chauhan,

Advocates.

CORAM:

HON'BLE MR. JUSTICE I.S.MEHTA

ORDER 04.02.2019

Ø,C

CM APPL 52271 in W.P.(C) 9015/2018

Parties are directed to appear before the SDM Office for the purpose of demarcation from 26.02.2019 to 28.02.2019 at 10:30 am.

List on 10.07.2019.

Interim order to continue.

As prayed, copy of this order be given dusti under the signatures of Court Master,

I.S.MEHTA, J

FEBRUARY 04, 2019

IN THE HIGH COURT OF DELHI AT NEW DELHI

W.P.(C) 9015/2018

RADHA SOAMI SATSANG BEAS

Through:

Mr. Pramod Kumar Ahuja, Advocate with Mr. Davinder Verma, Mr. H.S. Sharma, Mr. Deepak Khosla and Mr. Sohan Kumar, Advocates.

versus

GOVT. OF NGT OF DELHI AND ORS.

..... Respondents

Through:

Mr. Naushad Ahmed Khan, ASC (Civil) with Mr Zahid Hanief,

Advocate.

CORAM:

HON'BLE MR. JUSTICE LS.MEHTA

ORDER 20.12.2018

9/0

# CM APPL. 52271/2018 in W.P.(C) 9015/2018

Amended memo of parties is taken on record.

Petitioner is directed to assist revenue authorities for their demarcation, subject to the cost incurred.

List on 04.02.2019.

Interim order to continue.

As prayed, copy of this order be given dasti under the signatures of Court Master,

LS.MEHTA, J

**DECEMBER 20, 2018** nd

IN THE HIGH COURT OF DELHI AT NEW DELHI W.P.(C) 10505/2018, CM APPL No. 41006/2018, 43843/2018 ANANT RAJLTD.

.... Petitioner

Through:

Mr.Deepak Khosla, Mr.Samit Khosla

and Mr. Soham Kumar, Advs.

versus

GOVT. OF NCT OF DELHI AND ORS.

..... Respondents

Through: Mr. Naushad Ahmed Khan, ASC with

Mr.Zahid Hamef and Ms.Manisha.

Advs. for R-1

CORAM:

HON'BLE MR. JUSTICE YOGESH KHANNA

ORDER 19.03.2019

%

Rejoinder is to be filed by the petitioner to the counter affidavit filed by the respondent. Be filed within four weeks from today.

List on 30th July, 2019.

YOGESH KHANNA, J.

MARCH 19, 2019

1403 16/10/2515

# IN THE HIGH COURT OF DELHI AT NEW DELHI

W.P.(C) 10505/2018

ANANT RAJ LTD.

....Petitioner

Through:

Mr. Amit Sibbal, Senior Advocate with Mr. Deepak Khosla, Mr. H.S. Sharma & Mr. Sohan Kumar,

Advocates

Versus

GOVT. OF NCT OF DELHI & ORS.

..... Respondents

Through: Nema.

CORAM: HON BLE MR. JUSTICE SUNIL GAUR

> ORDER 16.10.2018

### C.M. 43843/2018

By way of this application, petitioner seeks early hearing of C.M. 41006/2018 and prays for interim orders till the next date of hearing. Advance copy of the application has been supplied to the side opposite but there is no representation on their behalf.

Upon petitioner taking steps, notice of the application be issued to respondents by speed post, returnable on the date fixed i.e. 1st November, 2018. Let the tracking report of speed post and affidavit of service be filed on or before the next date of hearing.

List on the date fixed i.e. In November, 2018,

In view of averments made in paragraph No.3 of the application, status quo, as of today, in respect of subject property be maintained.

W.P.(C) 10505/2018

Page 1

A copy of this order be given dasti under the signatures of Court Master to counsel for petitioner.

OCTOBER 16, 2818

SUNIL GAUR, J

W.P.(G) 10505/2018

Page 2

IN THE HIGH COURT OF DELHI AT NEW DELHI

W.P.(C) 4029/2018 & CM APPL, 15940/2018 SOHAG DEVI AND ORS.

..... Petitioners

Through;

Mr. Vishal Raj Sehijpal, Advocate with Mr. Subail Khan and Mr. Sunil Sagar, Advocates.

versus

GOVERNMENT OF NCT OF DELHI AND ORS ..... Respondents

Through:

Mr. Ampama Srivastava, ASC for GNCTD with Mr. Dhairya Gupta, Advocate for R-1, R-2 and R-3.

HON'BLE MR. JUSTICE LS.MEHTA ORDER 11.02.2019

Previous order be complied with.

List on 17.07.2019.

Interim order to commue.

LS.MEHTA, J

FEBRUARY 11, 2019

DER 242 23/4/2018 0RDER Std 1906 23/04/2018

IN THE HIGH COURT OF DELHI AT NEW DELHI

W.P.(C) 4029/2018 & C.M.No.15940/2018

SOHAG DEVI AND ORS.

..... Petitioner

Through Mr. Vishal Raj Schijpal, Adv.

versus

GOVERNMENT OF NCT OF DELHI AND ORS. ..... Respondent
Through None.

CORAM;
HON'BLE MS. JUSTICE REKHA PALLI
ORDER
% 23.04.2018

#### C.M.No.15941/2018

Allowed, subject to all just exceptions.

The application stands disposed of.

#### W.P.(C) 4029/2018 & C.M.No.15940/2018

Vide the present petition, the petitioners are seeking quashing of the impugned notification dated 02.04.1996 issued by the Revenue Department of the Govt. of NCT of Delhi, to the extent of reserving Khasre no.435, Village Neb Sarai, Tehsil Mehrauli, Delhi as Forest Land, which land was allotted to the petitioners/their predecessors by the Government itself in 1981.

Learned counsel for the petitioners submits that the petitioners have been in possession of the land on the aforesaid Khasra for the last 35 years after being allotted the same under the 20 Point

110%

Programme in 1980-83 as a part of the Indira Avaas Yojana.

He further submits that, after the land was allotted to them, the petitioners were provided electricity and water connections, and were also issued Election Identity Cards, Aadhaar Cards and other documents by the concerned Government departments. He submits that the respondents initiated steps to demolish the properties of the petitioners on the said land in gross violation of the principles of natural justice, and by ignoring the admitted position that the aforesaid land was allotted to them only as a part of the Indira Avaas Yojana.

Learned counsel for the petitioners submits that the petitioners were never informed of the impugned notification dated 02.04.1996 or of any order passed by the National Green Tribunal against the laud lawfully owned by the petitioners, and submits that he learned about the Impugned Notification during the hearing of W.P.(C) No. 3704/2018 on 16.04.2018, which petition was then withdrawn with liberty to challenge the notification. He further submits that a copy of the said order passed in W.P.(C) No. 3704/2018 has not been made available to him till date. He places reliance on the order dated 08.05.2017 passed by the Division Bench in LPA No.345/2017. In that case, while considering an Appeal against order dated 09.03.2017 passed by the Single Judge in W.P.(C) No. 2146/2017 rejecting a challenge to the same notification dated 02.04.1996, the Division Bench has directed the parties to maintain status que regarding the title, possession and construction of the properties.

Despite service, none appears for the respondents.

Having heard learned counsel for the petitioners, I am of the view that the petitioners have been able to make out a prima facie case and grave prejudice would be caused to them if the respondents are not restrained from undertaking any further demolition in respect of the land in question.

· Till the next date of hearing, the respondents are restrained from taking any further demolition action on the land in question. The parties shall maintain status quo with respect to the title, possession and construction of the property.

Upon the petitioner filing process fee, issue notice to the respondents through ordinary process, registered A.D. and speed post returnable on 24.07,2018.

Dani under the signature.

REKHA PALLI, J

APRIL 23, 2018

1568 RE(F)

#### IN THE HIGH COURT OF DELHI AT NEW DELHI

W.P.(C) 11246/2018 & C.M. 43680/2018

ASHISH SINGH AND ANR.

.... Petitioners

Through:

Mr. Sanjay Podar, Senior Advocate

with Mr. Hardik Luthra & Mr. Alok Sbukla, Advocates

Versus

UNION OF INDIA AND ORS.

..... Respondents

Through:

Mr. Abhay Prakash Sahay,

Advocate for respondent No.1-UOI Mr. Amupam Šrivastava, Addl. Standing Counsel for GNCTD with

Ms. Niharika, Advocate

CORAM: HON'BLE MR. JUSTICE SUNIL GAUR

The grievance of petitioners is that their Representation (Annexure P-11) made on 4th June, 2018 is still pending.

Learned senior counsel for petitioners submits that Corrigendum sought in respect of subject land ought to be granted, as in similarly situated case, it has been aiready granted on the application of 29th July, 2018 (Annexure P-12).

In view of aforesaid, it is deemed appropriate to dispose of this petition and application with direction to the sixth respondent to consider petitioners' Representation (Annexure P-II) of 4th June, 2018 in the light of decision of this Court (Amexure P-13) and of Forest Settlement

141.

Officer (Annexure- P14) and decide it within twelve weeks by passing a speaking order. If deemed appropriate, an opportunity of personal hearing be also afforded to the Authorized Representative of petitioners. The fate of petitioners' Representation (Annexure P-11) of 4th June, 2018 be made known to them within two weeks thereafter, so that they may avail of the remedies, as available in law, if need be.

Till then, status qua, as of today, in respect of subject land be maintained.

With aforesaid directions, this petition and the application are accordingly disposed of.

Dasti.

(SUNIL GAUR)
JUDGE

OCTOBER 16, 2018

#### 5-13 & 14

#### \* IN THE HIGH COURT OF DELHI AT NEW DELHI

W.P.(C) 6479/2018 & CM Appl. 24874/2018
 SHRI DEV RAJ AND ORS.

..... Petitioners

versus

versus

LIEUTENANT GOVERNOR, DELHI AND ORS.

..... Respondents

W.P.(C) 6569/2018 & CM Appl. 25073/2018 VED PAL

..... Petitioner

LT GOVERNOR & ORS

..... Respondents

## Counsel for the petitioner:

Mr. N.S. Vashisht, Mr. M.P.Bhargava, Advocates

Counsel for the respondent:

Mr. Devesh Singh, Additional Standing Counsel for Govt, of NCT of Delhi for respondent No. 1 to 4. Mr. Zahid Advocate for Mr. Naushad Ahmed Khan Additional Standing Counsel for Govt. of NCT of Delhi in item 14.

#### CORAM:

HON'BLE MR. JUSTICE S. RAVINDRA BHAT HON'BLE MR. JUSTICE PRATEEK JALAN

> ORDER 25.02.2019

4/0

List on 24.07.2019.

Interim orders to continue.

On the next date of hearing, the relevant records shall be produced by the respondents.

S. RAVINDRA BHAT, J

PRATEEK JALAN, J

FEBRUARY 25, 2019 pkb

15H

# Devesh Singh

Addit Standing Counsel (Civil) Sovt. of MCT of Delhi Chamber No. 150, Patiala Hoose New Delhi - 110001 E-mail: Graynoody Stypgii, con 120ble; No. 9810644355

Oate: 01.03.2019

Most Ligeni

10

The Dy. Conservator of Forests, Govt. of NCT of Delhi. Department of Forests and Wildlife, West Forest Division, Mandir Lane, New Della-110060

Re.: Directions contained in the Order dated 25.02.2019. In WP(C) No. 6479 of 2019, in the matter of Dev Raj & Ors. vs. Lt. Governor of RCT of Delhi & Ors. and in WP(C) No. 6569 of 2018 in the matter of Ved Pal vs. Lt. Governor & Ors.

SŧF.

The abovesaid Petitions were listed before a Dinision Bench of the Hon'ble Delhi High Court (Coram the Hon'ble Mr. Justice 5. Ravindra Blast and the Hon'ble Mr. Justice Proteck scian) on the 25° of February, 2018, when the Hon'ble Court was pleased to direct that the interim orders in the said Potations were to combinue furthermore, the Hon'ble Court while fixing the matter for the 24° of July, 2019, was pleased to direct the undersigned to produce relevant records of the abovesaid cases with the respondents. In this view of the matter, you are respected to kindly produce all the relevant records of the abovesaid two Petitions before the Hantble Court on the next date of bearing which is the 24° of July, 2019. Kindly treat this as Most Ungent.

This is for your information and necessary action.

Your smooth

Addi. Standing Cumed. Addi. Standing Cumed. Addi. No. N. T. of Delhi

Les out

5.1.

8~23

IN THE HIGH COURT OF DELHI AT NEW DELHI

W.P.(C) 6479/2018 & CM No.24874/2018 (stay)

SHRI DEV RAJ AND ORS.

..... Petitioners

Through: Mr.N.S. Vasisht, Mr. Vishal Singh, Ms. Jyoti Kataria Bajaj and Mr.M.P. Bhargawa,

Advocates.

versus

LIEUTENANT GOVERNOR, DELHI AND ORS. ..... Respondents
Through: Ms.Urvi Mohan, Adv. for Mr.Sanjay Ghose,
ASC for GNCTD.

CORAM:

HON'BLE MR. JUSTICE G.S.SISTANI HON'BLE MS. JUSTICE SANGITA DHINGRA SEHGAL

> ORDER 01.06.2018

%

#### CM No.24875/2018 (exemption)

Exemption allowed, subject to all just exceptions.

The application stands disposed of.

# W.P.(C) 6479/2018 & CM No.24874/2018 (stay)

The present writ petition is directed against the order dated 17.05.2018 which has been styled as a notice.

Mr. Vashisht, counsel for the petitioners, submits that by the aforesaid notice, the petitioners have been asked to remove encroachment/unauthorized occupancy failing which the structures would be demolished. The petitioners claim right over the land being an Asami under Section 74 (2) of the Delhi Land Reforms Act and they are liable to be declared as *bhumidar* under Section 74(4) read with Section 73 of the Delhi Land Reforms Act. Mr Vasisht further submits that the land is being used

only for farming. He further submits that no notice to show cause has been issued to the petitioners to enable petitioners to produce the relevant documents before the Deputy Conservator of Forest, West Forest Division.

No right of hearing has been granted, neither any principle of natural justice has been followed.

Notice to show cause as to why the petition be not admitted. Counsel appearing on behalf of the respondent Nos.1 to 4 accept notice.

Counter affidavit be filed on or before 02.07.2018. Rejoinder, if any, be filed within one week thereafter.

List on 10.07.2018.

Till the next date of hearing, no coercive action shall be taken against the petitioners.

Dasti under the signature of Court Master.

G. S. SISTANI, J

SANGITA DHINGRA SEHGAL, J

JUNE 01, 2018

#### <u>Annexure-R 6</u>

## AREA UNDER MIN KHASRA NOS. FOR WHICH TATTIMA PROCEEDINGS INITIATED IN THE COURT OF RA/SDM

Khasra No.	Khasra as pe	Total area of the Khasra as per Revenue Record		forest land Tattima is jired
	Bigha	Biswa	Bigha	Biswa
	1. V	illage Neb S	arai:	
96	T 6	8	4	8
170/2	1	8	<u>i</u>	1
420 420	23	2	5	10
The state of the s	Total		10	19
	2.	. Village Dec	di:	
24	5	2	0	6
25 <u>2</u> 5	5	15	0	19
<b>6</b> 3	106	Q	96	8
64	120	0	115	4
12	6	10	0	4
13	5	14	4.	7
19	4	16	4	8
20	4	16	3	0
4/2	4	16	4	13
17	4	16	2	8
7/3	7	4	0	44
	Total	<u> </u>	232	01
	3	. Village Asc	ola:	
121	15	12	13	17
253	13	0	5	0
803	40	11	15	
1007	33		2	0
1134	27	0 3	13	13
1246	40	6	37	2
1454	23	3	4	3
1521	21	8	14	9
1523	30	14	20	14
1673	25	14	2 2	14
1675	25	7		7
1722	21	8	12	8
1723	176	5	146	5
1	Total	arligation of the second of the second	293	00_
	At African Section 2	4. Village Bl	nati:	
239	28	4	20	0
A CONTRACTOR OF THE PARTY OF TH	12	17	1	0
295	21	09	7	9
328 378	23	17	18	7

400	12	16	3	16
427	$\frac{1}{21}$	6	6	5
459	14	10	2	19
460	94	0	16	0
708	137	05	117	10
712	102	7	32	7
730	5	<u> </u>	0	02
742	Ö	14	Ō	04
743	3	02	Ö	2
761	6	01	Ŏ	2
764	24	18	23	08
770	2	13	i i	13
774	47	9	35	7
867	4	18		0
954	16	16		8
961	15	7	8 7	13
			2	8
963	12	16 13		
969	2		3 2 3	11 0
1031	11	13	3	5
1113	3 6		1 2	
1138/2	3	10		10
2076/	3	02	0	18
1276		425		4 ***
2078/	1	12	4	12
1278				4.6
1304	7	17 8 9	3	19
1306	28	8	25 7	12
1385	9		** <del>***********************************</del>	9
1474	26	1	15	7
1476	4	16 7	3	19
1486	50	7	48	17
1548		11	3	11
1604	37	6	<u>3</u>	6
1605/2	8	7 4	4	0
1740	7	4	7	04
1744	8	9	8	09
	Total		306	17
	5. Vil	lage Maldan	garhi:	
	52	10	52	10
778/330	5	11	0	9
1001/424	36	19	18	15
Min	Tunnanii.			
541	10	14	10	0
908/547	11	8	11	8
569	111	12	18	0
687/570	236	18	198	12
57/2	254	18 5 5	126	5
690/574	218		68	<u> </u>

. 591	15	04	1,3	14
927/602	4	6.	3.	3
936/760/ 613	17	18	1	T T
662	119	14	92	14
	Total		615	4
		. Village Satb	ari:	
1049	44	1	5	<u>t</u>
1134	154	4	115	4
	Total	•		
		) N	120	
		<del>angginan makanpagahapapahanin dinam</del>	<u></u>	· · · · · · · · · · · · · · · · · · ·
Actual Committee in the		Village Jauna	pur:	· · · · · · · · · · · · · · · · · · ·
47//23 Min	5	4:56	A "	16
E2+/0	4	12	4	8
53//9 89//2	4	16	2	8
53//13	4	16	4	4
57//12	4	16	0	12
**************************************	Total	<b>4.9</b>	44	00
		/illage Dera M	<u> </u>	<u></u>
24/10/1	3	4	1	0
24/12	4	16	2	8
24/20/1	3	16	1	5
56/3	.4	12	1	6
61/25	4	16	1	17
203	71	14	71	14
86/2	4	16	2	8
86/9	4	16	2	8
91/8	4	16	2	16
91/16	4	15	0	19
107/11/2	2	4	1	6
	Total	<u>,,,,,,,,,,,,,,,,,,,,,,,,,,,,,,,,,,,,,</u>	110	18
*		llage Tughala	kabad:	1
2639/742	0	14	0	14
2209/1046	31	19	31	19
2218/1051	0	8	0	- 8
2220/1051	2	9	2 1	9
2222/1052	1	1	<u> </u>	1
2225/1053	0	14	0	14
2226/1053	0	19		19
2228/1053	0	9	_	9
2071/1055	1	7	1	7
2072/1055	0	3	0	3
2073/1055	0	1 9	0	-1
1258/2	0	9	0	9
2639/1953/1406	0	17	0	17
1483	5	1	5	1
2253/1509	.0	4	0	4

2254/1509	0	6	0	6
2259/2260/1509	0	18	0	18
2271/1518	1	2	1	2
The state of the s	2	13	2	13
2273/1518	2	4	2	4
2162/1523	<del></del>	1	! 1	1
2284/1543	12	3	12	3
2287/1545	3	17	3	17
2288/1545	The same of the sa	1	13	1
2289/1545	13	7	,	7
2290/1545	<u>1</u> 3	<u> </u>	1 3	17
2291/1545		17	<u></u>	······
2292/1545	25	15	25	<u>15</u>
2294/1545	14	5	14	5
2304/1565	1	19	1	19
2307/1565	<u></u>	7	2	7
2696/1588	1	2	1	2
2178/1594	1	16		16
2179/1594/3/2	0	12	0	12
2315/1597	12	19	12	19
2316/1597	3	5	3 2	5
2317/1597	2	14	.2	14
2327/1614	1	1	1	1
2329/1615	4	4	4	4
2341/1616	5	1	5	1
22 12/2520	Total	1	166	4
		Village Pul P		
241/2/2	2	15	0	12
TOTAL	<del>***</del>		ō	12
	11.	Village Ri	1	
1164	19	4	17	0
1174	4	16	2	16
1232	4	16	2	5
	17	9	8	16
1915/1	10	12	6	3
1916	Total	<u> </u>	37	0
<u> </u>	· · · · · · · · · · · · · · · · · · ·			
	4.7	Williams Da	83/147 E 1971 T	
920	<u>12.</u>	Village Ra		n
869	5	4	5	0
870	5 4	4 16	5	0
870 871	5 4 4	4 16 16	5 3 2	0 8
870 871 885	5 4 4 4	16 16 16	5 3 2 1	0 8 10
870 871 885 890	5 4 4 4 4	4 16 16 16 16	5 3 2 1 3	0 8 10 0
870 871 885 890 892	5 4 4 4 4 4	16 16 16 16 16 16	5 3 2 1 3 0	0 8 10 0 16
870 871 885 890 892 895	5 4 4 4 4 4 4	4 16 16 16 16 16 16	5 3 2 1 3 0 2	0 8 10 0 16 0
870 871 885 890 892 895	5 4 4 4 4 4 4 4	4 16 16 16 16 16 16 16	5 3 2 1 3 0 2 4	0 8 10 0 16 0 4
870 871 885 890 892 895 898 900	5 4 4 4 4 4 4 4	4 16 16 16 16 16 16 16 16	5 3 2 1 3 0 2 4	0 8 10 0 16 0 4
870 871 885 890 892 895 898 900	5 4 4 4 4 4 4 4 4	4 16 16 16 16 16 16 16 16 16	5 3 2 1 3 0 2 4 1 2	0 8 10 0 16 0 4 0
870 871 885 890 892 895 898 900	5 4 4 4 4 4 4 4	4 16 16 16 16 16 16 16 16	5 3 2 1 3 0 2 4 1 2	0 8 10 0 16 0 4
870 871 885 890 892 895 898 900	5 4 4 4 4 4 4 4 4	4 16 16 16 16 16 16 16 16 16	5 3 2 1 3 0 2 4	0 8 10 0 16 0 4 0

in Maria - Maria - Maria - Maria - Maria - Maria - Maria - Maria - Maria - Maria - Maria - Maria - Maria - Mari				
	. Total		58	13
1511	4	16	3	16
1508	4	16	2	8
1416	4	16	4	33
1067	4	16	4	1
1034	6	4	4	16
1003	5	8	5	б

#### Annexure -R7

## LIST OF PRIVATE AREA NOTIFIED AS FOREST ( TO BE SETTLED BY THE FOREST SETTLEMENT OFFICER/ ADM)

S.No. Name of village	Kh.No.& Area as per Revenue Record	Private area Notified
1, - Neb Saral	458 (4-16)	4-15
	533/1 and	2-14
	533/1 (2-14)	
		Total area :-7 Bigha -10 Biswa
2. Deoli	46/16 (4-16)	2-8
	A	Total area:-2 Bigha- 08 Biswa
3. Bhati	1489 (3-4)	3-14
	1681 (1-17).	1-17
		Total area:-
		05 Bigha -01 Biswa
4. Maidangarhi	213 Min (3-14)	3-14
	523 (12-2)	12-2
	548 (2-11)	2-11
		Total area :-19 Bigha -07 Biswa
5. Jonapur	29//13 MIN	0-2
	33//24/2 MIN	0-16
	42//16 MIN	0-12
	42//17 MIN	0-4
	45/3/2 MIN	2-13
	45//22 MIN	0-7
	46//11 MIN	0-13
	46//16 MIN	0-6
	46//18 MIN	0-1
	19 MIN	0-8
	46//20 MIN	0-18
	21 MIN	0-5

		*	
		22 MIN	0-7
		23 MIN	0-1
		47//6/1 MIN	0-11
		69//7	4-16
		82/1 MIN	0-4
		10 MIN	0-4
		120//1 MIN	0-14
		120/2 MIN	0-11
		82/1 MIN	0-4
	The state of the s	45//21 MIN	0-7
		108/4	3-19
		108/5 108/7	3-6 5-0
We num nitti ede.		47//2	5-16
in the second se	•		Total Area: 33-05
6	. Dera Mar	ndi 142/3/1 Min	2-8
		27/14	4-12
		27/15	4-12
я <u>яндера</u>		27/16/1	2-0
		27/16/2	2-16
		27/17	4-16
		27/24	· 4-16
		27/25	0-16
		44/20 min	2-17
· ·		47/10 Min	0-12
		1	
		47/10 Min	3-8
		47/10 Min 47/10 Min	3-8 <b>0-</b> 16
		1	

102/25/2 Min	1-19
108/1/1	2-0
108/9/2	3-14
108/10/2	3-14
108/11	4-16
108/12	4-16
109/4	4 -10
109/5	4-10
109/6	4-16
109/7	4-16
118/19	4-16
34/4	3-4
37/2/1 Min	1-5
56/16/2	3-0
56/17	4-16
24/8 Min	1-0
119/2	4-12
. 119/3	4-12
119/4/1	2-1
119/4/2	2-0
119/7	3-13
119/8	5-8
119/13	3-17
119/14	5-4
119/17	4-16
119/18/1	2-0
773 1717	£*U

119/18/2 2-06  119/23/1 0-15  119/23/2 3-10  119/24 4-16  18/15/2 2-2  44/20 Min 2-14  115/3 6-1  183/23 4-16  168/1/1 1-4  157/12 4-16  Total area:-174-05  Bigha- Biswa
119/23/2 3-10  119/24 4-16  18/15/2 2-2  44/20 Min 2-14  115/3 6-1  183/23 4-16  168/1/1 1-4  157/12 4-16  Total area:-174-05
119/24 4-16  18/15/2 2-2  44/20 Min 2-14  115/3 6-1  183/23 4-16  168/1/1 1-4  157/12 4-16  Total area:-174-05
18/15/2 2-2  44/20 Min 2-14  115/3 6-1  183/23 4-16  168/1/1 1-4  157/12 4-16  Total area:-174-05
44/20 Min 2-14  115/3 6-1  183/23 4-16  168/1/1 1-4  157/12 4-16  Total area:-174-05
115/3 6-1 183/23 4-16 168/1/1 1-4 157/12 4-16 Total area:-174-05
183/23 4-16 168/1/1 1-4 157/12 4-16 Total area:-174-05
168/1/1 1-4 157/12 4-16 Total area:-174-05
157/12 4-16  Total area:-174-05
Total area:-174-05
7. Rajokari 1224 (4-16) (2-16)
1234/1(4-16) (4-16)
1234/4(4-16) (4-16)
1234/5 (4-16) (4-16)
1234/6 (4-16) (4-16),
1234/7(4-16) (4-16)
1568 (4-10) (5-2)
1812/1 (1-16) (1-16)
1990 (4-8) (4-8)
1996 (3-8) (2-1)
1997 (2-8) (2-8)
2051 (4-4) (4-4)

	ित्रः <u>प्राथमेन्त्रप्रितेषुक्ते स्व पृक्षि कृष्यित्रोत्त्रम्य प्राप्तात्त्रम्य स्वत्यास्य स्वत्यस्य स्वत्यास्य स्वत्यस्य ्यस्यस्य स्वत्यस्यस्यस्यस्यस्यस्यस्यस्यस्यस्यस्यस्यस्</u>	Total area:- 07-03 Bigha- Biswa
	1498 (3-15)	(3-15)
8. Rangpuri	1012/2 (3-8)	(3-8)
		Total area:-27-13 Bigha-Biswa
	2057 (4-16)	(4-16)

#### ANNEXURE - R8

# AREA NOTIFIED IN EXCESS THAN AREA AVAILABLE IN THE REVENUE RECORD ( TO BE SETTLED BY FOREST SETTLEMENT OFFICER/ ADM).

S.No.	.Name of	Khasra No.s	Excess
*	village		Area notified
MI:	Tughlakabad	2259/1509, 2260/1509, 2254/1509,	294-10
1.	iugiiiakavau	2289/1545, 2292/1545, 2315/1597,	Bighas-
		2327/1614, 2344/1617 to 2356/1617,	Biswa
		2384/1621, 2379/1623,	
		2409/1625to2440/ 1625,	
		2457/1764/1625, 2458/1767/1625,	
	**	2697/2438/1625, 2699/2440/1625,	-
		2700/2440/1625, 2701/2446/1625,	
		2702/2446/1625, 2703/2446/1625,	and the state of t
		2703/2446/1625, 4070/2424/1625,	: : :
		4070/2442/1625, 1796/1628,	
	· · · · · · · · · · · · · · · · · · ·	2459/1767/1628, 2704/2456/1628,	r d. de literatur
	₹ \$. • ·	2705/2456/1628,	a Anna anna
		2705/2456/1763/1628,	
		2706/1765/1628, 2706/2456/1628,	
	<b>j</b> i:	2707/1765/1628,	
	•	4108/2704/2456/1628,	1
		4109/2704/2456/1628,	
		4110/2704/2456/1628,	İ
		4111/2704/2456/1628,	ļ. }
		4112/2704/2456/1628,	**************************************
		4113/2704/2456/1628,	1
	. 4411 (0444	4114/2704/2456/1628,	
		2460/1768/1631, 2462/1768/1631,	
1 1 1 1 1		2712/1461/1631, 4055/2713/1631,	1
		4056/2713/1631, 4057/2713/1631,	
	:	2465/1637, 2470/1637/1637,	 
		2704/2471/1637, 3070/2469/1637, 4106/2715/1637,	
		1 1 1 1 1 1 1 1 1 1 1 1 1 1 1 1 1 1 1 1	
	7 *	4106/2715/2414/1637, 4107/2715/1637,	
		4107/2715/1037, 4107/2715/2414/1637, 1771/1639,	
	•	2491/1644, 2956/2512/1773/1647,	
		2537/1675, 2538/1675, 2538/1676,	
	revenues de la companya de la compan	4095/1678, 2541/1679, 4058/2676,	
		4059/2647	
2.	Pulpehladpur		0-05
Harman Na	is citaminant.		
			Bighas-
	-		Biswa
		1	
3.	Rajokari	1308 (0-7), 1486 (0-2), 1568(0-12),	5-00
	***************************************	1726 (0-2). 1856 (0-1).1990 (0-8).	Bighas-

		1997 (2-8) & 2075 (1-0)	Biswa
4.	Ranpuri	847 (0-6), 872 (11-4), 1390 (0-4), 1496/1 (1-0) , 1498 (1-1) & 1519 (1-6)	15-01 Bighas- Biswa
5.	Mahipalpur	The land does not exist in the field book	55-00 Bigha Biswa
	Total		369-16 Bigha- Biswa

#### Annexure-R9

### Village wise list of boundary wall, Pillars and Geo-Co-ordinates

S.No.	Name of village	Boundary wall	Pillars	Geo-Co-
	•	(In Meters)		ordinates
1	Aya Nagar	2200 mtrs.	289	432
		(Remaining area is		, , , , , , , , , , , , , , , , , , , ,
		surrounded by		75.
	<b>.</b>	Forest on all sides,	Í	
		hence boundary is		
		not required.)		
2	Chattarpur	168-09 Bigha-	84	248
		Biswa of area is	9,	270
• .		already under		.
		boundary wall and	į.	
Telanologia Lista Lista		in possession with	d	
		Forest	and the state of t	
		Department.		
		Lehoranciif.		
3	Neb Sarai	800 meters of	1.60	422
	recu odrai	* 1	100	439
		boundary wall &		
		1500 meters		
		fencing.		
4				
<b>1</b>	Sahoorpur	3024 08 Bigha-	88	291
		Biswa of area is		
		already under		
		boundary wall and		
	,	in possession with		
	• . •	Forest		
	*	Department.		1
	****			
5	Rajpur Khurd	N.A. (land allotted	132	132
		to Govt, Dept.)		
3	Deoli	4981 Bigha of	203	472
1		area is already	:	
		under boundary	·	
		wall, and in		
		possession of		
	· · · ·	Forest Dept.	,	
	Asola	3600 mtrs. new	810	496
		boundary wall.		1370
		8062-12 Bigha of		5
· · · • [		the area is already		
· ·		under boundary		) F
		wall and		i
:	i i	possession of	•	
,	- 10	Proposition (II)		
				1
		Forest Department.		

8	Bhati	2000 mtrs.	1353	2630
9 .	Maidangarhi	3476 - 00 Bigha-	106	1021
		Biswa of area is		in Arrest
		already under	regiment.	
		boundary wall.		
10	Saidulajab	Nil	16	366
11	Satbari	980 - 12 Bigha-	0	329
		Biswa of area is		
		already under		a de la companya de l
	<b>F</b>	boundary wall and		
	. * '	in possession with		
		Forest	-	
		Department.		
12	Jaunapur	1796	247	733
13	Dera Mandi	8850 - 12 Bigha-	250	1412
		Biswa of area is	1-7-	
į		aiready under		
		boundary wall		
			1	7.
14	Tughlakabad	3760-10 Bigha -	281	899
		Biswa Area aiready		
	•	under boundary		
•	(994/2) (21.5) B. B. B. B.	wall		
15	Pulpehladpur	Nil	165	628
16	Rajokari	NI	212	1127
	Rangpuri	Nil	211	807
···	<u>Ghitorni</u>	800 mtrs.	57	63
(9	Mahipalpur	N.A. (land allotted	N.A. (land	48
		to Govt. Dept.)	allotted to	<u> </u>
1			Govt.	1
	The National Control		Dept.)	
	Total	i. 11196	3794	12573
	•	Meters		
	•	Boundar		
	· . ·	y wall,		
		ii. 1500		
A	. • • •	Meters		
	•	fencing,		

R10 ENCROACHMENT IN THE FOREST AREA OF AAYA NAGAR								
; No.	E SE	Area	Area of the Consolid ated forest	Encroac Inment As Per Site	Status as Per Site			
	777	4-10	0-16	0-16	Unauthorized colony			
	2 779	2-19	2-19	1-13	Unauthorized colony			
·	781	2-16	2-16	2-16	Unauthorized colony Unauthorized			
	782	6-8	6-8					
	5 805	4-16	4-16	0-19	Unauthorized colony			
	6 843	4-16	4-16	0-12	Unauthorized colony			
	7 848	4-16	4-16	0-14	Unauthorized colony			
	8 879	4-16	4-16	0-13	Unauthorized colony			
	9 886	4-16	4-16	0-08	Unauthorized colony			
1	0 919	4-16	4-16	0-08	Unauthorized colony			
1 1	1 2 204 3	4-16	4-12	4-12	Unauthorized colony			
1	4 206	4-12	4-12	4-12	Unauthorized colony			
1	5 207	2-14	2-14	2-14	Unauthorized colony			
1	6 1354	4-16		0-08	Unauthorized colony			
	7 1358	4-16		1-02	Peer Mazar			
1 4	8 1359	4-16	4-16	1-16	Peer Mazar			
1	9 1360	4-16	1-16	0-14	Unauthorized colony			
2	0 1361	4-16	4-16	1-07	Unauthorized colony			
2	1 1362	4-16	4-16	0-08	Unauthorized colony			
2	2 1365	4-16	1-6	0-07	Unauthorized colony			
2	3 1366	4-16	1-16	1-00	Unauthorized colony			
	12K7	2.16	1.4	1_04	Unauthorized			

	EW	react	IMEN	Γ IN THE FO	REST AREA	R10 OF AAYA
				NAGAR	-	
The second secon	S No.	26 95 18 05	Area	Area of the Consolid ated forest	Encroac hment As Per Site	Status as Per Site
1	25	1368	4-16	1-0	1-00	Unauthorized colony
	26	1369	4-16	3-0	2-17	Unauthorized colony
***************************************	27	1371	4-16	2-0	0-12	Unauthorized colony
-	28	1376	4-16	1-0	0-12	Unauthorized colony
	29	1377	4-16	4-0	2-14	Unauthorized colony
	30	1397	4-16	4-16	0-04	Unauthorized colony
	31	1402	4-16	4-16	2-00	Unauthorized colony
Same of the Party	32	1403	4-16	4-16	2-04	Unauthorized colony
	33	1404	4-16	4-16	0-06	Unauthorized colony
	34	1407	4-16	4-16	0-14	Unauthorized colony
	35	1412	4-16	1-16	0-11	Unauthorized colony
	36	1413	4-16	1-0	0-04	Unauthorized colony
and with the season of	37	1414	4-16	1-0	0-04	Unauthorized colony
medical management	38	1415	4-16	1-10	0-15	Unauthorized colony
	39	1417	4-16	2-0	1-00	Unauthorized colony
-	40	1418	4-16	1-0	1-00	Unauthorized colony
	41	1419	4-16	1-10	0-09	Unauthorized colony
	42	1420	4-16	1-10	0-04	Unauthorized colony
	43	1421	4-16	1-0	0-14	Unauthorized colony
	44	1422	4-16	1-0	4-16	Unauthorized colony
***************************************	45	1423	4-16	1-0	4-16	Unauthorized colony

		·	;		Rio
EN	ROAC	HMEN.	IN THE FO	REST ARE	A OF AAYA
S No.	enseny No.	Area	Area of the Consolid ated forest	Engroac Inment As Per Site	Status as Per Site
46	1424	4-16	2-8	2-04	Unauthorized colony
47	1425	4-16	1-0	0-05	Unauthorized colony
48	1427	4-16	2-6	4-16	Unauthorized colony
49	1428	4-16	1-6	4-16	Unauthorized colony
50	1438	4-16	1-6	0-14	Unauthorized colony
51.	1440	4-16	4-16	2-00	Unauthorized colony
52	1444	1-14	1-14	1-04	Unauthorized colony
53	1949	4-16	2-10	0-06	Unauthorized colony
54	1954	4-16	1-0	0-03	Unauthorized colony
58	1955	4-16	1-0	0-06	Unauthorized colony
56	1956	4-16	1-10	0-16	Unauthorized colony
57	1957	4-16	1-10	1-04	Unauthorized colony
58	1961	3-5	3-5	0-05	Unauthorized colony
59	1978	4-16	4-16	1-16	Unauthorized colony
60	1979	4-16	4-16	2-05	Unauthorized colony
61	1980	4-16	4-16	1-09	Unauthorized colony
	1981	4-16	. 4-15	0-14	Unauthorized colony
	Total			172-00	<u>}</u>

					<u> </u>	
						R11
	o i di Pangan	ENCROA	CHMENT IN	THE FOREST	AREA OF CH	
- 15	5 N 3	KEJASRA			ENCROACH MENT AS	REMARK
				land		
						UNAUTHORIZED
	1	28	4-16	4-7	4-7	COLONY
1						UNAUTHORIZED
با	2	- 29	4-16	4-16	4-16	COLONY
ľ	, mig.	20				UNAUTHORIZED
-	3	30	3-8	1-8	1-8	
ľ		31	0-6	0-6	0-6	UNAUTHORIZED COLONY
-	4	34	0-0	U-0	U-D	UNAUTHORIZED
	5	36	2-18	2-18	2-18	COLONY
-		<u> </u>	2-10	2-10	Z-10	UNAUTHORIZED
	6	37	4-16	4-16	4-16	COLONY
-		***************************************	. 20			UNAUTHORIZED
	7	59	7-1	7-1	7-1	COLONY
1	<del></del>					UNAUTHORIZED
	8	89	4-16	4-16	4-16	COLONY
						UNAUTHORIZED
	g	90	4-16	4-16	4-16	COLONY
			***************************************	, , , , , , , , , , , , , , , , , , ,		UNAUTHORIZED
	10	95	4-16	4-16	4-16	COLONY
		-				UNAUTHORIZED
	11	96	4-16	4-16	4-16	COLONY
					! 	UNAUTHORIZED
	12	+ 98	5-4	5-4	. 5-4	COLONY
***************************************			أحويت الأ	* **	A 15	UNAUTHORIZED COLONY
-	13	99	4-16	4-16	4-16	UNAUTHORIZED
	14	100	4-16	4-16	4-16	COLONY
			7 49	*****	1 10	UNAUTHORIZED
	15	101	4-16	4-16	4-16	COLONY
T						UNAUTHORIZED
	16	102	3-18	3-18	3-18	COLONY
r					***************************************	UNAUTHORIZED
	17	103	5-19	5-19	5-19	COLONY
		* **				UNAUTHORIZED
	18	104	7-4	7-4	7-4	COLONY
					***************************************	UNAUTHORIZED
	19	105	4-16	4-16	4-16	COLONY
			•	2 MANA	Total market and a second a second and a second and a second and a second and a second and a second and a second and a second and a second and a second and a second and a second and a second and a second and a second a second and a second and a second and a second and a second and a second and a second and a second and a second and a second and a second and a second and a second and a second and a second	UNAUTHORIZED
	20	106	4-16	4-16	4-16	COLONY
				1		UNAUTHORIZED
L	21	107	4-16	4-16	4-16	COLONY

		The state of the s		ingainmha	74 P
			•		
				;	R11
	ENCOMA	LIKAZKIT TKI	tue endect	AREA OF CH	
S.N	KHASRA	KHASRA			REMARK
O.		AREA	Consolidat	MENT AS	REMARK
10.		ACLA:	ed forest		
			land	PER SILE	· !
			Idilu		UNAUTHORIZED
22	108	7-8	7-8	7-8	1
					UNAUTHORIZED
23	109	4-16	4-16	4-16	1 111
					UNAUTHORIZED
24	110	4-16	4-16	4-16	COLONY
		· · · · · · · · · · · · · · · · · · ·		:	UNAUTHORIZED
25	111	4-16	4-16	4-16	COLONY
		· · · · · · · · · · · · · · · · · · ·			UNAUTHORIZED
26	112	. 4-16	4-16	4-16	COLONY
				**************************************	UNAUTHORIZED
27	113	4-16	4-16	4-16	COLONY
					UNAUTHORIZED
28	114	4-2	4-2	4-2	COLONY
					UNAUTHORIZED
29	115	2-10	2-1	2-1	COLONY
					UNAUTHORIZED
30	116	5-12	5-12	5-12	COLONY
					UNAUTHORIZED
31	120	6-16	6-16	6-16	COLONY
				Maddelman	UNAUTHORIZED
32	. 121	5-18	5-18	5-18	COLONY
					UNAUTHORIZED
33	122	5-0	5-0	5-0	COLONY
34		* 4.5	4.5	ا بہ	UNAUTHORIZED
	123	4-2	4-2	4-2	COLONY UNAUTHORIZED
35	125	4-16	4-16	4-16	COLONY
1	<b></b>	77.1.0	T-,LO	7-10	UNAUTHORIZED
36	127	3-4	3-4	3-4	COLONY
	12/		J-4		UNAUTHORIZED
37	128	7-8	4-8	4-8	COLONY
				- T & 1	UNAUTHORIZED
38	129	4-16	4-16	4-16	COLONY
		·		1: 2007	UNAUTHORIZED
39	130	4-16	4-16	4-16	COLONY
					UNAUTHORIZED
40	. 131	4-16	4-16	4-16	COLONY
					UNAUTHORIZED
41	132	4-16	4-16	4-16	COLONY
42	138	. 5-14	5-14	5-14	
	***	- 2.T.I.	2-17	J-1-1	COLONY
43	139	4-16	416	, , ,	UNAUTHORIZED
· 1000年(後長)。	ak of twee 2010 <b>10%™£</b>	4-1731	*** i **\	4-16	COLONY

		Angalan	— more and a second control of the second co		***************************************
					R11
		liam and Tal	THE EAREST	AREA OF CHA	- · · · · · · · · · · · · · · · · · · ·
SN	KLESEA	KHASRA	Area of the		REMARK
ō.		AREA			
		WISELS.	ed forest	PER SITE	
		. »	land		
					UNAUTHORIZED
44	140	4-16	4-16	2-10	COLONY
1				-	UNAUTHORIZED
45	144	4-0	4-0	0-06	COLONY
					UNAUTHORIZED
46	147	4-16	4-16	0-10	COLONY
			·	No.	UNAUTHORIZED
47	148	4-16	4-16	0-05	COLONY
					UNAUTHORIZED
48	151	5-8	5-8	0-18	COLONY
			أسرام ع	0.04	UNAUTHORIZED
49	152	4-16	4-16	0-01	COLONY UNAUTHORIZED
		· · ·	مريد ني	0.00	COLONY
50	157	4-16	4-16	0-09	UNAUTHORIZED
		A # C.	# # # # #	2+16	COLONY
51	158	4-16	4-16	Z110)	UNAUTHORIZED
	e <del>ma</del> i	4-12	4-12	3-10	COLONY
52	159	4-75	7"14		UNAUTHORIZED
53	163	4-16	4-16	0-02	COLONY
		77.14	1 .5.39	V. <b>V</b> .	UNAUTHORIZED
54	164	3-11	3-11	2-08	COLONY
301					UNAUTHORIZED
55	167	7-0	7-0	0-06	COLONY
					UNAUTHORIZED
56	197	5-10	5-10	0,17	COLONY
					UNAUTHORIZED
57	204	6-12	6-12	2-07	COLONY
		÷.			UNAUTHORIZED
58	205	5-6	5-6	0-14	
				٠. يعر	UNAUTHORIZED
59	208	4-7	4-7	0-10	COLONY
		-	-		UNAUTHORIZED
60	211	7-18	7-18	1-12	COLONY UNAUTHORIZED
		پائو. پر	AA	4-9	COLONY
61	223	4-9	4-9	4-9	UNAUTHORIZED
-	374	ס <b>י</b> ד	3-17	2-08	COLONY
62	224	3-17	) - 1.	Z-V0	UNAUTHORIZED
63	225	4-17	4-17	4-17	COLONY
100	469	T-1.7	<u> </u>	7-1/	UNAUTHORIZED
64	226	4-16	4-16	4-16	COLONY
רייי	260	7-10	1 7.40	1 7 4 7	COLONI

R11 ENCROACHMENT IN THE FOREST AREA OF CHATTARPUR							
S.N O.	KHÅSRA	KHASRA AREA			REMARK		
65	230	5-17	5-17	1-13	UNAUTHORIZED COLONY		
66	277	6-0	6-0	1-17	UNAUTHORIZED COLONY		
67	298	3-5	. <b>3</b> -5	3-5	UNAUTHORIZED COLONY		
68	845	1-8	1-8	1-8	UNAUTHORIZED COLONY		
69	847	1-12	1-12	1-12	UNAUTHORIZED COLONY		
70	895/1/2	3-13	3-13	1-16	UNAUTHORIZED COLONY		
71	1022	0-18	0-18	0-18	UNAUTHORIZED COLONY		
	Total	***************************************		253-08			

Colony	RISED RISED
Consolid ated forest land	RISED RISED
SN No.         Khasra No.         Khasra Area         Consolid ated forest land         Encroach ment Area         Ren           1 7         4-16         4-16         1-08         UNAUTHO COLONY UNAUTHO COLONY UNAUTHO COLONY UNAUTHO COLONY UNAUTHO COLONY           2 8         4-16         4-16         2-15         COLONY UNAUTHO COLONY U	RISED RISED RISED
1 7 4-16 4-16 1-08 COLONY UNAUTHO UNAUTHO UNAUTHO UNAUTHO UNAUTHO UNAUTHO UNAUTHO UNAUTHO UNAUTHO UNAUTHO UNAUTHO COLONY UNAUTHO COLONY UNAUTHO	RISED
2 8 4-16 4-16 2-15 COLONY UNAUTHO UNAUTHO UNAUTHO UNAUTHO UNAUTHO UNAUTHO UNAUTHO COLONY UNAUTHO COLONY UNAUTHO COLONY UNAUTHO COLONY UNAUTHO	RISED
2 8 4-16 4-16 2-15 COLONY UNAUTHO 3 15 4-16 4-16 2-08 COLONY UNAUTHO 4 16 4-16 4-16 2-10 COLONY UNAUTHO 5 24 4-16 4-16 2-10 COLONY UNAUTHO 6 25 4-16 4-16 2-12 COLONY UNAUTHO 7 26 6-8 6-08 6-08 COLONY UNAUTHO 8 27 6-18 6-18 2-12 COLONY UNAUTHO 9 28 4-16 4-16 4-16 COLONY	RISED
3 15 4-16 4-16 2-08 COLONY UNAUTHO COLONY UNAUTHO S 24 4-16 4-16 2-10 COLONY UNAUTHO COLONY UNAUTHO ONE OF THE PROPERTY OF THE	
4 16 4-16 4-16 2-10 COLONY UNAUTHO COLONY UNAUTHO COLONY UNAUTHO COLONY UNAUTHO COLONY UNAUTHO COLONY UNAUTHO COLONY UNAUTHO COLONY UNAUTHO VINAUTHO  PISEN	
4 16 4-16 4-16 2-10 COLONY UNAUTHO COLONY UNAUTHO COLONY UNAUTHO COLONY UNAUTHO COLONY UNAUTHO COLONY UNAUTHO COLONY UNAUTHO T 26 6-8 6-08 COLONY UNAUTHO COLONY UNAUTHO COLONY UNAUTHO COLONY UNAUTHO COLONY UNAUTHO COLONY UNAUTHO COLONY UNAUTHO COLONY UNAUTHO COLONY	RICED
5 24 4-16 4-16 2-10 COLONY UNAUTHO COLONY UNAUTHO COLONY UNAUTHO COLONY UNAUTHO COLONY UNAUTHO COLONY UNAUTHO COLONY UNAUTHO COLONY UNAUTHO COLONY UNAUTHO COLONY UNAUTHO COLONY UNAUTHO COLONY UNAUTHO COLONY UNAUTHO COLONY	a kalangangan
5 24 4-16 4-16 2-10 COLONY UNAUTHO COLONY UNAUTHO COLONY UNAUTHO 7 26 6-8 6-08 6-08 COLONY UNAUTHO UNAUTHO UNAUTHO UNAUTHO UNAUTHO UNAUTHO UNAUTHO UNAUTHO UNAUTHO UNAUTHO UNAUTHO UNAUTHO	
6 25 4-16 4-16 2-12 COŁONY  7 26 6-8 6-08 6-08 COLONY UNAUTHO COLONY UNAUTHO UNAUTHO UNAUTHO UNAUTHO UNAUTHO UNAUTHO UNAUTHO UNAUTHO UNAUTHO UNAUTHO UNAUTHO UNAUTHO	RISED
6 25 4-16 4-16 2-12 COLONY UNAUTHO 7 26 6-8 6-08 6-08 COLONY UNAUTHO 8 27 6-18 6-18 2-12 COLONY UNAUTHO UNAUTHO UNAUTHO UNAUTHO	
7 26 6-8 6-08 6-08 COLONY UNAUTHO UNAUTHO UNAUTHO 2-12 COLONY UNAUTHO UNAUTHO UNAUTHO UNAUTHO 4-16 4-16 COLONY	RISED
7 26 6-8 6-08 6-08 COLONY UNAUTHO 8 27 6-18 6-18 2-12 COLONY UNAUTHO 9 28 4-16 4-16 4-16 COLONY	
8 27 6-18 6-18 2-12 COLONY UNAUTHO UNAUTHO UNAUTHO COLONY COLONY	RISED
8 27 6-18 6-18 2-12 COLONY UNAUTHO 9 28 4-16 4-16 4-16 COLONY	
9 28 4-16 4-16 4-16 COLONY	RISED
9 28 4-16 4-16 4-16 COLONY	
N. 11 11 11 11 11 11 11 11 11 11 11 11 11	RISED
F 30 (2011) 1 (2011) 1 (2011) 1 (2011) 1 (2011) 1 (2011) 1 (2011) 1 (2011) 1 (2011) 1 (2011) 1 (2011) 1 (2011)	
UNAUTHO	RISED
10 29 2-17 2-17 2-17 COLONY	
UNAUTHO	RISED
11 30 5-00 5-00 COLONY	
UNAUTHO	KISED
12 31 3-5 3-05 3-05 COLONY	NTOEN
UNAUTHO	RISED
13 32  4-16  4-16   COLONY	Party Programme and the second
UNAUTHO	KIZED
14 33   4-16   4-16   COLONY   UNAUTHO	DICEN
15 34 4-06 4-06 4-06 COLONY	MJEL
UNAUTHO	RISED
16 36 4-16 4-16 COLONY	2 th Jack State State,
UNAUTHO	RISED
17 37 4-16 4-16 4-16 COLONY	- Agran make too
UNAUTHO	3
18 39 4-16 4-16 COLONY	RISED
UNAUTHO	RISED
19 40 4-16 4-16 COLONY	
UNAUTHO	
20 41   4-16   4-16   0-10   COLONY	RISED

	ENCKO	CHMENT	IN THE FO	REST AREA	R12 OF NEB SARAI
SN O.	Khasra No.	Khasra Area	Area of the Consolid ated forest land	Encroach ment Area	Remark
	V.		153,1154		UNAUTHORISED
21	42	3-19	3-19	3-19	COLONY
22	43	3-19	3-19	3-19	UNAUTHORISED COLONY
			e de la companya de l		UNAUTHORISED
23	44	4-16	4-16	0-05	COLONY
					UNAUTHORISED
24	52	4-8	4-08	4-08	COLONY
	an a	2 46			UNAUTHORISED
	63/1	1-19	1-19	1-19	COLONY
	الرجور	4.6			UNAUTHORISED
∠6	64	4-16	4-16	4-16	COLONY
		D. 10	2.40	0 40	UNAUTHORISED
27	77.	3-10	3-10	0-10	COLONY
7960	82	2 00	n ne	2.00	UNAUTHORISED
20	02	3-06	3-06	3-06	COLONY
<b>⊸</b> n	63	4-14	4.14	7 00	UNAUTHORISED
2.7	83	<del>-1-1-1</del>	4-14	0-08	COLONY UNAUTHORISED
ኃሴ	84	4-04-	4-04	4-04	
JU	<u>OT</u>	1-7-0-4		7°U7	COLONY UNAUTHORISED
31	85	3-17	3-17	3-04	COLONY
	<b>9</b>	1-17	<b>√</b> " ±7	UTUT	UNAUTHORISED
32	94/1	0-16	0-16	0-16	COLONY
	550°40'7		east (se <sup>t</sup> )		UNAUTHORISED
33	96	6-08	4-08	4-08	COLONY
			(	<del> </del>	UNAUTHORISED
34	134	1-18	1-18	· · · · · · · · · · · · · · · · · · ·	COLONY
		<u> </u>	<u>₩ </u>		UNAUTHORISED
35	135	4-16	4-16	- 1	COLONY
				<del></del>	UNAUTHORISED
36	136	4-16	4-16	4-16	COLONY
					UNAUTHORISED
37	137	3-1	3-1	3-1	COLONY
		_		1	UNAUTHORISED
38	138	4-2	4-2	4-2	COLONY
	as strytel David				UNAUTHORISED
39	139	5-2	5-2	5-2	COLONY
		- 1	-		UNAUTHORISED
40	140	3-6	3-6	3-6	COLONY

	•			4	R12
EN(	ROACHMENT	IN THE	<b>FOREST</b>	AREA OF NE	B SARAI

Si O	Khasra No.	Khasra Area	Area of the Consolid ated forest land	Encroach ment Area	Remark
41	170/2	1-08	1-01	1-01	UNAUTHORISED COLONY
	173	0-14	0-14	0-14	UNAUTHORISED COLONY
43	263	1-00	1-00	1-00	UNAUTHORISED COLONY
44	311/3	0-17	0-17	0-17	UNAUTHORISED COLONY
45	362	0-14	0-14	0-14	UNAUTHORISED COLONY
46	435	15-05	15-05	8-00	UNAUTHORISED COLONY
47	436	1-09	1-09	1-09	UNAUTHORISED COLONY
48	437	3-18	3-18	3-18	UNAUTHORISED COLONY
49	<b>4</b> 39	4-03	4-03	4-03	UNAUTHORISED COLONY
50	440	5-10	5-10	5-10	UNAUTHORISED COLONY
51	441	2-9	2-09	2-09	UNAUTHORISED COLONY UNAUTHORISED
52	443	1-16	1-16	1-16	COLONY UNAUTHORISED
53	444	1-18	1-18	1-18	COLONY UNAUTHORISED
54	445	3-01	3-01	3-01	COLONY UNAUTHORISED
55	446	5-4	5-4	5-4	COLONY UNAUTHORISED
56	447	6-10	6-10	6-10	COLONY UNAUTHORISED
57	448	3-07	3-07	3-07	COLONY UNAUTHORISED
58	449	4-16	4-16	4-16	COLONY UNAUTHORISED
59	450/1	4-03	4-03	4-03	COLONY UNAUTHORISED
60	450/2	<u>3-16</u>	3-16	3-16	COLONY

		:			
		CHMENT	IN THE FO	REST AREA	R12 OF NEB SARAI
		<u> </u>	_	ş	
	<b>Ki</b> nasra No:	Khasra Area	Area of the Consolid ated forest land	Encroach ment Area	Remark
					UNAUTHORISED
61	451	3-09	3-09	3-09	COLONY
62	452	4-14	4-14	4-14	UNAUTHORISED COLONY
			**************************************		UNAUTHORISED
63	456	4-8	4-08	4-08	COLONY
					UNAUTHORISED
64	457	3-16	3-16	3-16	COLONY
					UNAUTHORISED
65	458	4-16 .	4-15	4-16	COLONY
	<b>*</b>				UNAUTHORISED
66	459	3-12	3-12	3-12	COLONY
					UNAUTHORISED
67	460	3-12	3-12	0-10	COLONA
					UNAUTHORISED
- 68	477	3-06	3-06	0-14	COLONY
		,			UNAUTHORISED
69	480	4-16	4-16	2-08	COLONY
			re-		UNAUTHORISED
70	482	3-18	3-18	0-12	COLONY
71	483	4-16	4-16	0-08	UNAUTHORISED COLONY
	485	4-16	4-16	2-16	UNAUTHORISED COLONY
<del></del>			1 1 1 2		UNAUTHORISED
72	486	3-19	3-19	1-02	COLONY
	+	, and all all all all all all all all all al		<u> </u>	UNAUTHORISED
74	487	4-16	4-16	2-03	COLONY
12 7 7 7 2 1 1 1 1 1 1 1 1 1 1 1 1 1 1 1	**************************************	. 1-max /84*			UNAUTHORISED
75	<b>4</b> 88	4-16	4-16	0-02	COTOMA
***	5 Y Y	g -age-type	1 M	<del>□</del> □ □ □	UNAUTHORISED
76	491	2-0	2-0	0-10	COLONY
				<u> </u>	UNAUTHORISED
77	493	3-11	3-11	0-08	COLONY
		: itiga — italia		**************************************	UNAUTHORISED
78	494	4-13	4-13	0-04	COLONY
10 0 0 0 0 0 0 0 0 0 0 0 0 0 0 0 0 0 0		<u> </u>			UNAUTHORISED
79	495	5-07	5-07	0-16	COLONY
		<del></del>		***************************************	UNAUTHORISED
ลก	501	4-16	4-16	1-08	COLONY
80	lon i	4-10	<del>1.4</del> -10	1 <b>-00</b>	IMTONI

	R12 ENCROACHMENT IN THE FOREST AREA OF NEB SARAI								
<b>S</b> 11	Khasra No.	Khasra Area	Area of the Consolid ated forest land	Encroach ment Area	Remark				
			19111111		UNAUTHORISED				
81	507	4-16	4-16	1-07	COLONY				
	de la constantina de la constantina de la constantina de la constantina de la constantina de la constantina de	-	the water		UNAUTHORISED				
82	516	12-9	12-9	1-02	¢OLONY				
					UNAUTHORISED				
83	532	34-11	34-11	7-11	COLONY				
					UNAUTHORISED				
84	533	8-18	8-18	8-18	COLONY				
		**************************************			UNAUTHORISED				
85	534	1-15	1-15	1-15	COLONY				
			•		UNAUTHORISED				
86	546	1-01	1-01	1-01	COLONY				
		*	<del>.  </del>		UNAUTHORISED				
87	634	29-3	29-3	3-10	COLONY				
			<u> </u>		UNAUTHORISED				
88	649	4-4	4-04	0-3	COLONY				
والمستحدث المساوا	Total	617-19	590-01	264-09					

		-			R13
ı. E	NEROACI	MENT IN	THE FORES	T AREA OF S	
S.N D.	KHASRA	KHASRA AREA	Area of the Consolid	ENCROACH MENT AS PER SITE	REMARK
4	25	0-10	0-10	0-10	Abadi encroachment
					Abadi
2	92	9-1	9-1	9-1	encroachment Farm house
3	329	1-4	1-4	1-4	encroachment
4	331	28-14	28-14	18-14	Farm house encroachment
5	336	1-0	1-0	1-0	Farm house encroachment
			Constitution of the consti		Raj vidya Kendra
6	. 340	2-0	2-0	2-0	encroachment
		West and			Raj vidya Kendra
7	345	30-6	30-6	25-6	encroachment Raj vidya
8	347	1-7	1-7	in 7	Kendra encroachment
			The state of the s		Raj vidya Kendra
9	349	46-0	46-0	46-0	encroachment
		M i k	O 13		Raj vidya Kendra
10	350	n_ + 1	0-14	0-14	encroachment Raj vidya
<b>i</b>	351	0-18	0-18	0-18	Kendra encroachment
		. :			Raj vidya Kendra
12	357	2-14	2-14	2-14	encroachment

				<u> </u>	
	364	98-7	60-7	58-11	Kendra (
3	370	16-13	16-13	16-13	Raj vidya Kendra encroachment
15	371	27-18	27-18	27-18	Raj vidya Kendra encroachment
<b>16</b>	407	1-17	1-17	1-17	Farm house encroachment
17	411	0-14	0-14	0-14	Farm house encroachment
<b>38</b>	424	1-0	1-0	1-0	Farm house encroachment
19	486	22-1	22-1	3-02	Farm house encroachment
20	489	66-4	66-4	1-12	Farm house encroachment
21	496	3-7	8-7	8-7	encroachment
22	501	9-1	9-1	9-1	Farm house encroachment
Tot	al			238-03	

R14 ENCROACHMENT IN THE FOREST AREA OF DEVLI									
S. No.	BLOCK NO.	KHASRA NO.	Forest Area As Per List	Encroache d Area As Per Site	REMARK				
	20	22	4-06	4-06	UNAUTHORIZED COLONY				
2	20	23/1	3-00	3-00	UNAUTHORIZED COLONY				
3	21	25/2	0-19	0-19	UNAUTHORIZED COLONY				
4	25	22/1	1-10	1-10	UNAUTHORIZED COLONY				
	38	3/1	3-13	3-13	UNAUTHORIZED COLONY				
6	38	8/2	1-19	1-19	UNAUTHORIZED COLONY				
	40	21	4-18	4-18	UNAUTHORIZED COLONY				
8	40	26	10-10	10-10	UNAUTHORIZED COLONY				
9	41	9	3-05	3-05	UNAUTHORIZED COLONY				
<b>1</b> 0	4	10	6-08	6-08	UNAUTHORIZED COLONY				
<b>11</b>	41	11	6-06	6-06	UNAUTHORIZED COLONY				
2	41	16	4-00	4-00	UNAUTHORIZED COLONY				
13	41	17	5-10	5-10	UNAUTHORIZED COLONY				
14	41	20/1	2-02	2-02	UNAUTHORIZED COLONY				
<b>4.5</b>	41	21/2	0-13	0-13	UNAUTHORIZED COLONY				
G	41	<sup>*</sup> 24	6-00	6-00	UNAUTHORIZED COLONY				
17	41	25	4-12	4-12	UNAUTHORIZED COLONY				

	***	5/2	2-13	<del></del>	2-13	UNA	AUTHORIZED COLONY
	42	6	4-16		4-16	UN/	AUTHORIZED COLONY
19	42	7/1	1-03		1-03	UN	AUTHORIZED COLONY
20	42	10/2	0-07		0-07	UN	AUTHORIZED COLONY
21	42	11/1	2-13		2-13	UN	COLONY COLONY
22	42	14	4-05		4-05	UN	IAUTHORIZED COLONY
23	42	15	4-16	)	4-16	,UN	COLONY
24 .		16/1	2-04	4	2-04	ì	NAUTHORIZED COLONY
20	42	. 17	4-1!	5	4-15	j.	NAUTHORIZED COLONY
26 27	42	20	5-0	0	5-0(		NAUTHORIZED COLONY
	42	21	4-1	6	4-10		NAUTHORIZED COLONY
28	42	22/1	2-0	14	2-0	Į.	INAUTHORIZED COLONY
29	42	25/2	2-1	L6	<u>2-1</u>	1	JNAUTHORIZED COLONY
30	43	6	5-4	00	5-0	1	UNAUTHORIZED COLONY
31	43	7/1	3-	00	3-(	- 1	UNAUTHORIZED COLONY
32 33	43	15/3	4-	06	. 4-(	ı	UNAUTHORIZED COLONY
	43	15/	1	15	3.47	1	UNAUTHORIZED COLONY
34	43	21/	2 1	-12	**************************************	12	UNAUTHORIZED COLONY
35	4.	22/	2	-12	. 2	12	UNAUTHORIZED COLONY
36	****	23,			The state of the s		UNAUTHORIZED

-		· · · · · · · · · · · · · · · · · · ·			
38	43	25/2	0-09	0-09	UNAUTHORIZED COLONY
39	44	11/1	2-10	2-10	UNAUTHORIZED COLONY
40	44	12	4-16	4-16	UNAUTHORIZED COLONY
41	44	19	3-16	3-16	UNAUTHORIZED COLONY
42	44	22	3-07	3-07	UNAUTHORIZED COLONY
43	44	23/1	1-12	1-12	UNAUTHORIZED COLONY
44	44	24/2	1-04	1-04	ŲNAŲTHORIZED COLONY
45	45	23	1-02	1-02	UNAUTHORIZED COLONY
46	45	27	10-04	10-04	TEMPLE
47	46	4/2	4-13	4-13	UNAUTHORIZED COLONY
48	46	6/2	1-00	1-00	UNAUTHORIZED COLONY
49	46	7	4-00	4-00	UNAUTHORIZED COLONY
50	46	15	7-04	4-16	UNAUTHORIZED COLONY
51	- 46	16	7-04	4-16	UNAUTHORIZED COLONY
52	46	17	2-08	2-08	UNAUTHORIZED COLONY
53	46	24/2	2-00	2-00	UNAUTHORIZED COLONY
54	46	25	4-15	4-16	UNAUTHORIZED COLONY
55	49	5/1	2-00	0-03	ŲNAUTHORIZED COLONY
56	49	6/2	1-15	Q-1 <b>6</b>	UNAUTHORIZED COLONY
57	56	2	4-16		UNAUTHORIZED COLONY

				١,	1 -
58	56	3	4-16	4-06	UNAUTHORIZED COLONY
59	56	18/2	3-00	1-04	UNAUTHORIZED COLONY
60	56	21/2	4-04	1-00	UNAUTHORIZED COLONY
61 ·	58	3	5-09	5-09	UNAUTHORIZED COLONY
62	58	<b>8</b>	6-09	5-00	UNAUTHORIZED COLONY
<b>6</b> 3	58	13	5-06	1-10	UNAUTHORIZED COLONY
64	58	14	3-13	1-10	UNAUTHORIZED COLONY
<b>6</b> 5	58	15	4-12	0-12	UNAUTHORIZED COLONY
66	58	18	4-16	0-12	UNAUTHORIZED COLONY
67	58	23	4-16	0-05	UNAUTHORIZED COLONY
68	59	1	4-12	4-12	UNAUTHORIZED COLONY
59	59	7	3-02	3-02	UNAUTHORIZED COLONY
70	59	8	4-16	4-16	UNAUTHORIZED COLONY
71	59	9	4-16	4-16	UNAUTHORIZED COLONY
72	59	10	4-12	4-12	UNAUTHORIZED COLONY
73	59	11	4-16	2-00	UNAUTHORIZED COLONY
74	59	12	4-16	4-16	UNAUTHORIZED COLONY
<b>7</b> 5	 59	13	4-16	4-16	UNAUTHORIZED COLONY
76	59	14	5-01	5-01	UNAUTHORIZED
77	59	17	4-16	1-14	UNAUTHORIZED COLONY
W		<del>i in na na na ni n'i Si Almini è Nu vi a i a n</del>	1. True	<u> </u>	

· 		,	- i	,	*
78	59	18	4-16	4-16	UNAUTHORIZED COLONY
79	59	19	4-16	4-16	UNAUTHORIZED COLONY
80	59	20	4-16	3-06	UNAUTHORIZED COLONY
81	59	21	4-16	3-00	UNAUTHORIZED COLONY
82	59	22	4-16	4-16	UNAUTHORIZED COLONY
83	59	23	4-16	4-16	UNAUTHORIZED COLONY
84	59	24	4-16	1-16	UNAUTHORIZED COLONY
85	60	1/2	3-07	3-07	UNAUTHORIZED COLONY
86	60	2/1	4-07	1-10	UNAUTHORIZED COLONY
87	60	4	4-16	0-02	UNAUTHORIZED COLONY
88	60	5	4-16	3-12	UNAUTHORIZED COLONY
89	- 60	5	4-16	0-02	UNAUTHORIZED COLONY
90	60	9	4-16	0-02	UNAUTHORIZED COLONY
91	60	10/1	2-01	2-01	UNAUTHORIZED COLONY
92	60	10/3	1-07	1-07	UNAUTHORIZED COLONY
93	60	12	5-14	1-12	UNAUTHORIZED COLONY
94	60	19	4-12	0-10	UNAUTHÓRIZED COLONY
95	60	20/1	4-04	1-04	UNAUTHORIZED COLONY
96	61	1/1	0-12	0-12	UNAUTHORIZED COLONY
97	61	4	4-16	4-16	UNAUTHORIZED COLONY

	. <del></del> .	•			
98	61		4-12	4-12	UNAUTHORIZED COLONY
9	61	6	4-12	4-12	UNAUTHORIZED COLONY
LOO	61	7	4-16	4-16	UNAUTHORIZED COLONY
L01	61	10/2	2-06	2-00	UNAUTHORIZED COLONY
102	61	11	4-0	1-10	UNAUTHORIZED COLONY
103	61	19	5-04	5-00	UNAUTHORIZED COLONY
104	61	20	4-16	0-04	UNAUTHORIZED COLONY
105	61	23	4-16	4-16	UNAUTHORIZED COLONY
106	61	24MIN	0-06	d-06	UNAUTHORIZED COLONY
107	61	25MIN	0-19	0-19	UNAUTHORIZED COLONY
108	63МІМ		96-08	28-08	UNAUTHORIZED COLONY
109	64MIN		115-04	8-04	UNAUTHORIZED COLONY
110	67	2/2	2-16	2-16	UNAUTHORIZED COLONY
111	67	9/1	2-06	2-06	UNAUTHORIZED COLONY
112	67	10/1	2-0	2-0	UNAUTHORIZED COLONY
113	\$7	11	4-16	0-06	UNAUTHORIZED COLONY
114	67	20/1	3-14	1-14	UNAUTHORIZED COLONY
115	67	20/2	1-02	1-02	UNAUTHORIZED COLONY
116	67	21/1	2-04	2-04	UNAUTHORIZED COLONY
117	67	21/2	2-11	1-06	UNAUTHORIZED COLONY

	<del>ૢૢ૽ૢૢૢૢૢૢૢૢ૽૽ૼઌઌૢ૽ઌ૱ઌૹૢઌઌ૽ઌ૽ૹૢૢૺઌ૽ઌૢૢૢૢૢૢૢૢૢૢૢૢૢૢૢૢૢૢૢૢૢૢૢૢૢ</del>	<del></del>	ma <del>llimidum urbi siisne <u>i</u> M</del> igasi si	<del>៶៸៶៸៸៸៶៸៰៸៱៸៸៸៶៙៸៸៸៸៑៸៸៷៱៸៶៷</del> %៸៱ <del>៝៰៱៸ៜ</del>	<del>Sáraski í sam móminis á smáll mandrásalan sóm millebónd</del> .
118	68	3/3	0-14	0-14	UNAUTHORIZED COLONY
19	- 68	6	4-02	0-18	UNAUTHORIZED COLONY
120	68	inish ing managari makan managari manag	8-14	3-04	UNAUTHORIZED COLONY
121	68	10/2	2-08	2-08	UNAUTHORIZED COLONY
122	68	14	4-10	4/10	UNAUTHORIZED COLONY
123	68	15/1	3-04	3-04	UNAUTHORIZED COLONY
124	68	15/2	1-12	1-0	UNAUTHORIZED -COLONY
125	68	16/1	1-00	1-00	UNAUTHORIZED COLONY
126	68	25/2	0-09	0-09	UNAUTHORIZED COLONY
127	69	1	4-15	4-16	UNAUTHORIZED COLONY
128	69	2	4-16	0-07	UNAUTHORIZED COLONY
129	69	6	4-16	0-13	UNAUTHORIZED COLONY
130	69	7	4-16	1-07	UNAUTHORIZED COLONY
131	69	10	4-13	4-13	UNAUTHORIZED COLONY
132	69	14	3-18	1-06	UNAUTHORIZED COLONY
133	69	15/2	1-05	0-14	UNAUTHORIZED COLONY
134	69	25/1	1-05	0-13	UNAUTHORIZED COLONY
135	70	6/2	2-11	2-11	UNAUTHORIZED COLONY
136	70	10/1	1-08	1-05	UNAUTHORIZED COLONY
137	70	10/2	3-03	1-05	UNAUTHORIZED COLONY

. •			•		•
138	70	11	5-06	1-08	UNAUTHORIZED COLONY
139	70	16/2	1-17	0-07	UNAUTHORIZED COLONY
140	70	20	6-07	3-12	UNAUTHORIZED COLONY
141	70	21	4-16	2-08	UNAUTHORIZED COLONY
142	71	2	4-12	2-12	UNAUTHORIZED COLONY
143	71	9	4-00	4-00	UNAUTHORIZED COLONY
144	75		4-16	1-10	UNAUTHORIZED COLONY
145	75	2	4-16	4-00	UNAUTHORIZED COLONY
146	75	3/1	1-18	1-18	UNAUTHORIZED COLONY
147	75	7/1	0-16	0-08	UNAUTHORIZED COLONY
148	75	8	4-16	0-08	UNAUTHORIZED COLONY
149	76	5/2	1-12	0-15	UNAUTHORIZED COLONY
150	76	6/2	1-12	0-09	UNAUTHORIZED COLONY
151	76	14	4-18	1-00	UNAUTHORIZED COLONY
152	77	5/2	0-08	0-08	UNAUTHORIZED COLONY
153	78	- 1	4-08	3-18	UNAUTHORIZED COLONY
154	78	2	4-16	0-04	UNAUTHORIZED COLONY
155	78	9	5-14	2-14	UNAUTHORIZED COLONY
156	78	12	3-16	1-00	UNAUTHORIZED COLONY
157	78	19	4-03	1-00	UNAUTHORIZED COLONY

13/0

P	TOTAL AREA	452-14
		,

## Annexure- R15

ENCROACHMENT IN THE FOREST AREA OF ASOLA										
Khasra No.	Area (As per Field Book)		per Field Consolidated		Area Encroached		Remarks			
*** ****	Bigha	Biswa	Bigha	Biswa	Bigha	Biswa	-			
149	2	2	2	2	02	02	Unauthorized colony			
221 [	1	2	**************************************	2	01	02	Farm house encroachment			
242	1	10	1	10	01	10	Unauthorized colony			
483	1	14	1	14	01	14	Unauthorized colony			
507	1	14		14	01	14	Unauthorized colony			
518	5	16	5	16	05	16	Unauthorized colony			
535	3	12	3	12	03	12	Unauthorized colony			
693	2	6	2	6	02	06	Farm house encroachment			
733	8	16	8	16	08	16	farm house encroachment			
750	-	1	1	1	01	01	farm house encroachment			
752	2	18	2	18	02	18	farm house encroachment			
835	2	13	2	13	02	13	farm house encroachment			
869_	· • • • • • • • • • • • • • • • • • • •	7	<b>4</b>	7	01	07	farm house D- 19 Prashant Chowdary			
896	10	3	10	3	10	03	farm house encroachment			
902	1	13	1	13	01	13	In the farm house of D-34			

	<del></del>			<del></del>	02	13	farm house
903 -	2	_13	2	13			encroachment
	<del>,</del>	)			01	19	farm house
1077	1	19	1	19			encroachment
					01	14	farm house
1113	1	14	1	14			encroachment
****				,	06	07	farm house
1141	6	. 7	6	7			encroachment
	•				06	02	farm house
1157	6	2	6	2	<u> </u>		encroachment
					13	11	Farm house
1194	13	11	13	11			encroachment
	*				21	19	Farm house
						ocusiones a	encroachment
1257	21	19	21	19		ļ.,,,	
					01	01	Farm house
1264	1	1	1		uddanam of prove		encroachment
14.000					05	06	Farm house
1272	5	6	5	6	- Arterior and Art		encroachment
1212	<del>                                     </del>	<u> </u>	<u>}</u>	<del>                                     </del>	38	01	Farm house
-			<u> </u>  -				encroachment
1274	38	1 1	38	1			Cheroachinone
1 1 1 1 1 1 1 1 1 1 1 1 1 1 1 1 1 1 1 1					17	06	Farm house
							encroachment
1300	17	6	17	6			
	_				08	08	Farm house
1309	8	8	8	8	· • • • • • • • • • • • • • • • • • • •	,	encroachment
	• • • • • • • • • • • • • • • • • • •	<del>, f., </del>	<del>                                     </del>	<del>                                     </del>	01	19	Farm house
				* minutes in the second	.}	- Arthresides	encroachment
1312	1 1	19	1	19	<del> </del>	<u> </u>	
	1	 			05	02	Farm house
1313	5	2	5	2			encroachment
			<u> </u>	*******	25	18	Farm house
1318	25	18	25	18			encroachment
Ails she a iminimization	<u> </u>	<del>, , , , , , , , , , , , , , , , , , , </del>	<u> </u>	<del></del>	<del> </del>	<u> </u>	
1356	1 1	15	1	15	01	07	Farm house

	<u> </u>							
								encroachment
***************************************				,		02	19	Farm house encroachment
	1362	3	8	3	8	05	02	Farm house
***	1387	75	2	5	2		,	encroachment
			<del>ikanis jene minjerps se manti otra</del> d			Q5	02	Farm house
	1392	5	2	5	2	'		encroachment
	1404		6	1	6	01	06	Farm house encroachment
	THOT	<del></del>	y ,	<u> </u>	<u>Q</u>	19	13	Farm house
	1424	19	13	19	13			encroachment
	4 400					22	15	Farm house encroachment
	1430	22	15	22	15	43	05	Farm house
	1435	<b>4</b> 3	5	43	5			encroachment
			-			02	01	Farm house
	1443	2	1	2				encroachment
	The state of the s					02	11	Farm house
:	1455	2	11	2	11			encroachment
			-			04	17	Farm house
	1456	4	1.7	4	17			encroachment
		nasivasivas ir			chical deather for the	05	10	Farm house
	1465	5	10	5	10	J.,		encroachment
		**************************************			-	01	18	Farm house
:	1470	1	18	1	18	,	<u> </u>	encroachment
:				***************************************		01	03	Farm house
	1491	1, 1	3	1	3	<u></u>	<u> </u>	encroachment

	*							·
	***************************************	्रहेत <sub>ा</sub> रेस्स्तीय <b>्य</b> मेक	· *** ********************************	<del>y - y - d - ' - ' - ' - ' - ' - ' - '</del>	<del></del>	08	06	Farm house
	1513	8	6	8	6	in the state of th		encroachment
		,	<del>,,,,,,,,,,,,,,,,,,,,,,,,,,,,,,,,,,,,,</del>			OI	15	Farm house
	1515	1	15	1	15	-	:	encroachment
	es yeşəşin si ye	, , , , , , , , , , , , , , , , , , ,	<u>,, , , , , , , , , , , , , , , , , , ,</u>	***************************************	<u>, ,,,, ,,, ,,, ,,</u>	00	11	Farm house
	1555	Q	11	0	11	And the state of t		encroachment
· · · · · · · · · · · · · · · · · · ·	<u> </u>		· · · · · · · · · · · · · · · · · · ·			02	04	Farm house
	1613	2	4	2	4			encroachment
•					***************************************	04	13	Farm house
į	1618	4	13	4	13			encroachment
						01	03	Farm house
	1619	<b>. .</b>	3	1	3	American Ame		encroachment
	* **					01	00	Farm house
	1622	1	0	1	0			encroachment
			\$			01	07	Farm house
:	1625	4	3	4	3			encroachment
	i i i i i i i i i i i i i i i i i i i					12	12	Farm house
	1628	12	12	12	12			encroachment
	V. 15.1. W	, and the state of				03	11	Farm house
ب د	1632	3	11	3	11			encroachment
	1669	2	17	2	17	02	17	Farm house
		<b>4</b>	#-A		# 4·			encroachment
	1671	6	16	6	16	06	16	Farm house encroachment
		¥		<u> </u>	<del> </del>		<del> </del>	
٠	1677	232	12	232	12	50	16	Farm house
			,,,,,,,,,,,,,,,,,,,,,,,,,,,,,,,,,,,,,,,		1		<u></u>	encroachment
÷.	1753	110	15	110	]15	04	11	Farm house

- Control of the Cont		TOTAL	•			675- 00 Bigha- Biswa		
4	763	221	12	221	12	01	13	Farm house encroachment
17	761	257	4	257	4	5 <b>1</b>	02	Farm house encroachment
17	<b>'</b> 54	237	19	237	19	118	03	Farm house encroachment
}	and the second s			· · · · · · · · · · · · · · · · · · ·	erigi, errerie i e		<u>∞</u>	encroachment

<sup>\*</sup>Encroachment of 869-00 Bigha — Biswas removed on 14/03/2018. (List of khasra nos. listed in Annexure-27)

•				R16
	ENC	ROACHMENT	IN THE FOREST	•
S. No.	Khasra No.	Area as per Forest list	Encroachment Area as per site	Remark
1	511	10-05	10-05	Radha Swami Encroachment
2	517	2-13	2-13	Radha Swami Encroachment
3	518	0-02	0-02	Radha Swami Encroachment
4	519	1-04	1-04	Radha Swami Encroachment
5	520	2-19	2-19	Radha Swami Encroachment
ę.	521	0-18	0-18	Radha Swami Encroachment
	593	9-03	9-03	Radha Swami Encroachment
8	595	1-02	1-02	Radha Swami Encroachment
9	771	0-10	0-10	Hanslok Ashram Encroachmen
10 11	775 1031		3. 77.8	Hanslok Ashram Encroachment Sahni Farm Encroachment
12	1111	1-07	1-07	Brahmwati & Group Benefit Trust
13	1113			Brahmwati & Group Benefit Trust
14	1302	Marine Marine States of the Contract of the Co	The state of the s	Farm House Encroachment
15 -16	1333 ±376			Farm House Encroachment
17	1476	f		Farm House Encroachment Farm House Encroachment
18	1555			Uday Agarwal Farm Encroachment
19	1604	5-06	5-06	Anand Videos, Asha Ch. & Bagga Farm Encroachment
20	1605/2	4-0	4-0	Anand Videos Encroachment
21	1708	9-01	4-17	Khosla & Vandana Sikka Farm Encroachment
22	1736	26-06	26-06	Village Abadi Encroachment
23	1738	27-04	27-04	Village Abadi Encroachment
24	1740	6-13	6-13	Village Abadi Encroachment

R16 ENCROACHMENT IN THE FOREST AREA OF BHATI									
S. No.	Khasra No.	Area as per Forest list	Encroachment Area as per site	Remark					
25	1758	1-04	1-04	Village Abadi Encroachment					
26	1764	2-07	2-07	Village Abadi Encroachment					
27	1771	1-03	A STATE OF THE PROPERTY OF THE	Village Abadi Encroachment					
28	1772	0-18	0-18	Village Abadi Encroachment					
29	1774	2-14	2-14	Village Abadi Encroachment					
30	1776	1-14	1-14	Village Abadi Encroachment					
31	1782	0-18	0-18	Village Abadi Encroachment					
32	_1790	5-08	5-08	Village Abadi Encreachment					
33	1793	2-03	2-03	Village Abadi Encroachment					
34 35	1805 1828	W. W. C. C. C. C. C. C. C. C. C. C. C. C. C.	The state of the s	Village Abadi Encroachment  3 Farming Inside Boundary					
36	184(	1-10	1-1	0 Village Abadi Encroachment					
37	186	102-09	47-0	5 Village Abadi Encroachment					
- 38-	- ±868	8-12	7 8-1	4 Village Abadi Encroachment					
39	187	3 15-0	7 4-0	4 Village Abadi Encroachment					
40	187- 191		والإزارات والمراز والمراز والمراز والمراز والمراز والمراز والمراز والمراز والمراز والمراز والمراز والمراز	5 Village Abadi Encroachment 0 Sanjay Colony					
42	191	والمراقع والمراجع والمنطق والمراجع والم		() Sanjay Colony					
43	191		2 216-1	2 Sanjay Colony					
44	191	Market Company of the		0 Sanjay Colony					
45	191		والمواجعة والمراجعة	5 Sanjay Colony					
46	191	المراكب المراشدة فالمستحد المستحد المستحد المستحد	the first transfer of the same	0 Sanjay Colony					
47 48	191 191	ACCORDING TO THE RESERVE OF THE PARTY OF THE	Billeton	0 Sanjay Colony					
49	191			0 Sanjay Colony					
50	1138/	transfer a contract of the con	the state of the s	8 Farm House Encroachment					
51	129/	The state of the s		V Farm House Encroachment					
52	1605/	The state of the s		5 Farm House Encroachment					
-		-! <u> </u>	VI.	0 Farm House Encroachment					

O

S. No.   Khasra   Area as per Forest   Ist   Encroachment   Area as per Forest   Ist   Dishyama Foundation   O2-Aug Encroachment   Encroachment   Encroachment   Encroachment   Encroachment   Encroachment   O2-Aug Encroachment   E	chment chment it chment chment it
S. No.	chment chment it chment chment it
53         265         02-Aug Encroachment           54         280 1-7         1-7         Farm House Encroachment           55         286 0-11         0-11         Parm House Encroachment           56         289 Min 0-15         0-15         Abadi Encroachment           57         316 4-17         4-17         Farm House Encroachment           58         328 Min 7-9         7-9         Farm House Encroachment           59         359 0-11         0-11         Abadi Encroachment           60         367 0-12         0-12         Abadi Encroachment           61         369 0-16         0-16         Abadi Encroachment           62         370 0-10         0-10         Abadi Encroachment           63         373 11-5         11-5         Rose Midos Encroachment           64         374 3-1         3-1         Farm House Encroachment           65         375 3-16         3-16         Encroachment           66         377 2-1         2-1         Encroachment           68         402 0-6         0-6         Encroachment           69         403 1-0         1-0         Encroachment           Mangat Sangat Farencochment         Mangat Sangat Farencochment	chment chment it chment chment
54         280         1-7         1-7         Farm House Encroad           55         286         0-11         0-11         Farm House Encroad           56         289 Min         0-15         0-15         Abadi Encroachmer           57         316         4-17         4-17         Farm House Encroad           58         328 Min         7-9         Farm House Encroad           59         359         0-11         0-11         Abadi Encroachmer           60         367         0-12         0-12         Abadi Encroachmer           61         369         0-16         0-16         Abadi Encroachmer           62         370         0-10         0-10         Abadi Encroachmer           63         373         11-5         11-5         Rose Midos Encroachmer           64         374         3-1         3-1         Farm House Encroachment           65         375         3-16         3-16         Encroachment           66         377         2-1         2-1         Encroachment           67         378 Min         18-7         18-7         Encroachment           68         402         0-6         0-6         Encroachmen	chment it chment chment it
55         286   0-11         0-11         Farm House Encroa           56         289 Min   0-15         0-15         Abadi Encroachmer           57         316   4-17         4-17         Farm House Encroachmer           58         328 Min   7-9         7-9         Farm House Encroachmer           60         367   0-12         0-11         Abadi Encroachmer           61         369   0-16         0-16         Abadi Encroachmer           62         370   0-10         0-10         Abadi Encroachmer           63         373   11-5         11-5         Rose Midos Encroachmer           64         374   3-1         3-1         Farm House Encroachmer           65         375   3-16         3-16         Encroachment           66         377   2-1         2-1         Encroachment           67         378 Min   18-7         18-7         Encroachment           68         402   0-6         0-6         Encroachment           69         403   1-0         1-0         Encroachment           Mangat Sangat Far         Encroachment           Mangat Sangat Far         Encroachment           Mangat Sangat Far         Encroachment	chment it chment chment it
56         289 Min         0-15         O-15         Abadi Encroachmer           57         316 4-17         4-17         Farm House Encroachmer           58         328 Min         7-9         Farm House Encroachmer           60         367 0-12         0-11         Abadi Encroachmer           61         369 0-16         0-16         Abadi Encroachmer           62         370 0-10         0-10         Abadi Encroachmer           63         373 11-5         11-5         Rose Midos Encroachmer           64         374 3-1         3-1         Farm House Encroachment           65         375 3-16         3-16         Encroachment           66         377 2-1         2-1         Encroachment           67         378 Min         18-7         18-7         Encroachment           68         402 0-6         0-6         Encroachment           69         403 1-0         1-0         Encroachment           70         404 0-16         0-16         Encroachment	it chment chment it
57         316 4-17         4-17         Farm House Encroad           58         328 Min 7-9         7-9         Farm House Encroad           59         359 0-11         0-11         Abadi Encroadhmer           60         367 0-12         0-12         Abadi Encroadhmer           61         369 0-16         0-16         Abadi Encroadhmer           62         370 0-10         0-10         Abadi Encroadhmer           63         373 11-5         11-5         Rose Midos Encroadhmer           64         374 3-1         3-1         Farim House Encroadhmer           65         375 3-16         3-16         Encroadhment           66         377 2-1         2-1         Encroadhment           67         378 Min 18-7         18-7         Encroadhment           68         402 0-6         0-6         Encroadhment           69         403 1-0         1-0         Encroadhment           70         404 0-16         0-16         Encroadhment	chment chment it
58         328 Min         7-9         Farm House Encroachmer           59         359 0-11         0-11         Abadi Encroachmer           60         367 0-12         0-12         Abadi Encroachmer           61         369 0-16         0-16         Abadi Encroachmer           62         370 0-10         0-10         Abadi Encroachmer           63         373 11-5         11-5         Rose Midos Encroachmer           64         374 3-1         3-1         Farm House Encroachment           Mangat Sangat Far         Mangat Sangat Far         Encroachment           65         375 3-16         3-16         Encroachment           Mangat Sangat Far         Encroachment         Mangat Sangat Far           67         378 Min         18-7         Encroachment           68         402 0-6         0-6         Encroachment           69         403 1-0         1-0         Encroachment           70         404 0-16         0-16         Encroachment	chment it it
58         328 Min         7-9         Farm House Encroachmer           59         359         0-11         0-11         Abadi Encroachmer           60         367         0-12         0-12         Abadi Encroachmer           61         369         0-16         0-16         Abadi Encroachmer           62         370         0-10         0-10         Abadi Encroachmer           63         373         11-5         11-5         Rose Midos Encroachmer           64         374         3-1         3-1         Farm House Encroachmer           65         375         3-16         3-16         Encroachment           66         377         2-1         2-1         Encroachment           67         378 Min         18-7         18-7         Encroachment           68         402         0-6         0-6         Encroachment           69         403         1-0         1-0         Encroachment           70         404         0-16         0-16         Encroachment	it
59         359         0-11         Abadi Encroachmer           60         367         0-12         0-12         Abadi Encroachmer           61         369         0-16         0-16         Abadi Encroachmer           62         370         0-10         0-10         Abadi Encroachmer           63         373         11-5         11-5         Rose Midos Encroachmer           64         374         3-1         3-1         Farm House Encroachment           65         375         3-16         3-16         Encroachment           66         377         2-1         2-1         Encroachment           67         378         Min         18-7         Encroachment           68         402         0-6         0-6         Encroachment           69         403         1-0         1-0         Encroachment           70         404         0-16         0-16         Encroachment	it
60         367 0-12         0-12         Abadi Encroachmer           61         369 0-16         0-16         Abadi Encroachmer           62         370 0-10         0-10         Abadi Encroachmer           63         373 11-5         11-5         Rose Midos Encroa           64         374 3-1         3-1         Farim House Encroachment           65         375 3-16         3-16         Encroachment           66         377 2-1         2-1         Encroachment           67         378 Min 18-7         18-7         Encroachment           68         402 0-6         0-6         Encroachment           69         403 1-0         1-0         Encroachment           Mangat Sangat Far         Mangat Sangat Far           69         404 0-16         0-16         Encroachment           Mangat Sangat Far         Encroachment         Mangat Sangat Far	
61         369 0-16         0-16         Abadi Encroachmer           62         370 0-10         0-10         Abadi Encroachmer           63         373 11-5         11-5         Rose Midos Encroa           64         374 3-1         3-1         Faim House Encroachment           65         375 3-16         3-16         Encroachment           66         377 2-1         2-1         Encroachment           67         378 Min         18-7         Encroachment           68         402 0-6         0-6         Encroachment           69         403 1-0         1-0         Encroachment           Mangat Sangat Far         Encroachment         Mangat Sangat Far           69         404 0-16         0-16         Encroachment	it
62         370 0-10         0-10         Abadi Encroachmer           63         373 11-5         11-5         Rose Midos Encroa           64         374 3-1         3-1         Farm House Encroachment           65         375 3-16         3-16         Encroachment           66         377 2-1         2-1         Encroachment           67         378 Min 18-7         18-7         Encroachment           68         402 0-6         0-6         Encroachment           69         403 1-0         1-0         Encroachment           Mangat Sangat Far           69         404 0-16         0-16         Encroachment           Mangat Sangat Far         Encroachment	
63         373         11-5         11-5         Rose Midos Encroa           64         374         3-1         Fairm House Encroa           Mangat Sangat Far         Mangat Sangat Far           65         375         3-16         Encroachment           Mangat Sangat Far         Mangat Sangat Far           67         378 Min         18-7         Encroachment           Mangat Sangat Far         Mangat Sangat Far           68         402         0-6         Encroachment           Mangat Sangat Far         Mangat Sangat Far           69         403         1-0         Encroachment           Mangat Sangat Far         Encroachment           Mangat Sangat Far         Encroachment	it
64         374 3-1         3-1         Farim House Encross Mangat Sangat Far Encroachment           65         375 3-16         3-16         Encroachment Encroachment           66         377 2-1         2-1         Encroachment Mangat Sangat Far Encroachment           67         378 Min 18-7         18-7         Encroachment Mangat Sangat Far Encroachment           68         402 0-6         0-6         Encroachment Mangat Sangat Far Encroachment           69         403 1-0         1-0         Encroachment Mangat Sangat Far Encroachment           70         404 0-16         0-16         Encroachment Encroachment	chment
Mangat Sangat Far   Encroachment   Mangat Sangat Far   Encroachment   Mangat Sangat Far   Encroachment   Mangat Sangat Far   Encroachment   Mangat Sangat Far   Encroachment   Mangat Sangat Far   Encroachment   Mangat Sangat Far   Encroachment   Mangat Sangat Far   Encroachment   Mangat Sangat Far   Mangat Sangat Far   Encroachment   Encroachment   Encr	
65         375         3-16         Encroachment           66         377         2-1         2-1         Encroachment           67         378 Min         18-7         18-7         Encroachment           68         402         0-6         0-6         Encroachment           69         403         1-0         1-0         Encroachment           70         404         0-16         0-16         Encroachment	
Mangat Sangat Far   Encroachment   Encroachment   Encroachm	
66         377         2-1         Encroachment           67         378 Min         18-7         18-7         Encroachment           68         402 0-6         0-6         Encroachment           69         403 1-0         1-0         Encroachment           70         404 0-16         0-16         Encroachment           Encroachment         Encroachment           Encroachment         Encroachment	m House
67 378 Min 18-7 18-7 Encroachment Mangat Sangat Far Encroachment Mangat Sangat Far Encroachment Mangat Sangat Far Mangat Sangat Far Mangat Sangat Far Mangat Sangat Far Mangat Sangat Far Encroachment Mangat Sangat Far Mangat Sangat Far Encroachment	,
67         378 Min         18-7         Encroachment           68         402 0-6         0-6         Encroachment           69         403 1-0         1-0         Encroachment           70         404 0-16         0-16         Encroachment           Encroachment         Encroachment           Encroachment         Encroachment	m House
Mangat Sangat Far 68 402 0-6 0-6 Encroachment Mangat Sangat Far 69 403 1-0 1-0 Encroachment Mangat Sangat Far 70 404 0-16 0-16 Encroachment	
68 402 0-6 0-6 Encroachment Mangat Sangat Far 69 403 1-0 1-0 Encroachment Mangat Sangat Far 70 404 0-16 0-16 Encroachment	m House
69 403 1-0 1-0 Encroachment Mangat Sangat Fai Mangat Sangat Fai Mangat Sangat Fai To 404 0-16 0-16 Encroachment	
69 403 1-0 Encroachment Mangat Sangat Far 70 404 0-16 0-16 Encroachment	m House
70 404 0-16 0-16 Encroachment	111 11000
70 404 0-16 0-16 Encroachment	m House
1 1 1 1 1 1 1 1 1 1 1 1 1 1 1 1 1 1 1	III HQUSG
Mangat Sangat Fai	m nouse
71 405 0-3 0-3 Encroachment	
72 427 Min 6-15 6-15 Farm House Encro	achment
73 459 Min 2-19 2-19 Radha swami Encr	oachment
74 460 Min 16-0 16-0 Radha swami & Ot	hers Ench.
75 467 1-0 1-0 Farm House Encro	
76 468 0-12 0-12 Farm House Encro	
77 484 1-2 1-2 Radha swami Encr	oachment
78 499 1-2 1-2 Farm House Encro	
79 526 Min 16-15 16-15 Radha swami Encr	oachment
	Name of the Control o
80 527 5-12 5-12 Radha swami Encr	oachment
81 574-7-7 7-7 Radha swami Encr	Color or at the part of the state of the

	<b>3</b>			R16
	ENC	ROACHMEN	T IN THE FOREST	AREA OF BHATI
S. No.	Khasra No.	Area as per Forest list	Encroachment Area as per site	Remark
82	745	8-0	5-10	Radha swami Encroachment
83	747	10-1	8-10	Farm House Encroachment
84	761 Min	0-19	0-19	Fann House Encroachment
85	898	2-0	2-0	Radha swami Encroachment
86	931 Min	  10-0	10-0	Radha swami Encroachment
87	963 Min	2-8	2-8	Farm House Encroachment
88	1311	2-3	2-3	Farm House Encroachment
89	1582	3-3	0-14	Farm House Encroachment
-	Total		477-14	1

Encroachment of 1486-00 Bigha – Biswas removed on 28/08/2018 and 25/09/2018. (List of khasra nos. listed in Annexure-27)

## R17 ENCROACHMENT IN THE FOREST AREA OF MAIDANGARHI

Khasra N	O. KHASE AREA	ATEI FORE	ACHI	· · · · · · · · · · · · · · · · · · ·
	•	- ARE	A	
15	8-7	8-7	8-07	ABADI ENCROACHMENT
30	6-1	6-1	2-04	ABADI ENCROACHMENT
97	0-9	0-9	0-09	ABADI ENCROACHMENT
125	3-1	3-1	2-17	ABADI ENCROACHMENT
423	3-6	3-6	3-06	FARMHOUSE ENCROACHMENT
518	2-11	2-11	2-11	FARMHOUSE ENCROACHMENT
522	9-7	9-7	1-09	FARMHOUSE ENCROACHMENT
529	5-15	5-15	0-14	GUMMAT TEMPLE
553	11-15	11-15	1-00	ABADI ENÇROACHMENT
56 ,	7-3	7-3	7-03	ABADI ENCROACHMENT
60	0-9	0-9	0-09	ABADI ENCROACHMENT
	0-18	0-18	0-18	ABADI ENCROACHMENT
31/562Min	- -	0-16	0-16	ABADI ENCROACHMENT
)2/562V	0-6	0-6	0-06	ABADI ENCROACHMENT

	V		\$ <sup>1</sup>	
566/1	0-5	0-5	0-05	ABADI ENCROACHMENT
572	254-5	126-5	20-0	ABADI ENCROACHMENT
582	20-16	20-16	3-17	FARM HOUSE ENCHROACHMENT
1005/598/2	11-14	11-14	3-05	FARM HOUSE ENCHROACHMENT
599	35-4	35-4	9-00	FARM HOUSE ENCHROACHMENT
610	16-0	16-0	7-12	FARM HOUSE ENCHROACHMENT
624	57-17	57-17	1-06	FARM HOUSE ENCHROACHMENT
630	55-7	55-7	1-04	FARM HOUSE ENCHROACHMENT
Total		<del></del>	79-03	

# R18 ENCROACHMENT IN THE FOREST AREA OF SAIDULAJAB

SN O.	Khasra No.	AREA AS PER FIELD	Area of the Consolidat ed forest	ENCRAOCH MNET AS PER SITE	REMARKS
	***************************************	-			UNAUTHORIZED
1	200/2	1-0	1-0	1-0	COLONY
·			-		UNAUTHORIZED
2	202Min	10-4	10-4	0-4	COLONY
_					UNAUTHORIZED
3	209	19-0	19-0	5-11	COLONY
	27.4	4 # 6 3	4 + 12 22	0.04	UNAUTHORIZED
<del>4</del> -	221	110-3	110-3	9-04	COLONY UNAUTHORIZED
_	223	1.0_5	28-5	0-17	COLONY
5	1443	18-5	120-7	V-1/:	UNAUTHORIZED
5	224	28-15	28-15	2-14	COLONA
¥. 	1 E E T	120 22		<del>                                     </del>	UNAUTHORIZED
7	225	11-6	1-6	1-6	COLONY
<del>- Carlo de de</del>	- Carrier San Salar and Andrew	Cale Company of the C			UNAUTHORIZED
3 ~	226	2-3	2-3	2-3	COLONY
į. riyykų mąs		# T. T. T. T. T. T. T. T. T. T. T. T. T.	700		UNAUTHORIZED
9	227	7-18	7-18	7-18	COLONY
<del></del>					UNAUTHORIZED
10	229	17-9	17-9	5-10	COLONY
<b>ब्रिक्ट</b> स्टेन्	W. Pakkon C. Co.				UNAUTHORIZED
11	236	1-13	1-13	0-10	ÇQLONY
					UNAUTHORIZED
12.	237	1-11	1-11	1-02	COLONY
					UNAUTHORIZED
13	238	11-1		1-1	COLONY
হ বেল					UNAUTHORIZED
14	239	1-5	1.5	1-02	COLONY
* ET * '		4.	- Lander - Control - Contr		UNAUTHORIZED
15	240	0-15	0-15	0-10	COLONY
		. ~			UNAUTHORIZED
16	<u> </u>	1-3	1-3	11-3	COLONY
4.7	942	7 17	2.42	7.47	UNAUTHORIZED
17	242	2-17	2-17	<u>  2-17</u>	COLONY  UNAUTHORIZED
10	7/2	2.7	2.7	2 42	
18	243	3-2	3-2	2-12	COLONY
10	אנים	1 40	44.6	4 46	UNAUTHORIZED
19	244	1-18	1-18	11-18	COLONY
าก	DAC	1333	47 47	3 5	UNAUTHORIZED
20_	245	12-12	12-12	2-07	COLONY
1	7.88		نىدىر پىرس		UNAUTHORIZED
21	246	20-19	20-19	5-18	COLONY

0	-				T
					UNAUTHORIZED
22	251	4-8	4-8	2-05	COLONY
					ÜNAUTHORIZED
23	255	3-18	3-18	3-18	COLONY
					UNAUTHORIZED
24	256	4-18	4-18	4-18	COLONY.
	***************************************				UNAUTHORIZED
25	257	1-0	1-0	1-0	COLONY
	*			-	UNAUTHORIZED
26	263	1-15	1-15	1-00	COLONY
					UNAUTHORIZED
27	273	8-10	4-16	<u> 11-18</u>	COLONY
-		* 00	1	a An	UNAUTHORIZED
28	274	. 4-00	1-0	4-00	COLONY
29	277	10-7	10-7	10-7	TEMPLE
-	1000	2 m 85	1		UNAUTHORIZED
30	278	15-02	10-17	10-17	COLONY
-	363	خت ند	A #		UNAUTHORIZED
31	292	4-5	4-5	4-5	COLONY UNAUTHORIZED
32	296	7-3	7-3	4-10	COLONY
124	434	17-3	(7-4)	TAY	UNAUTHORIZED
33	305	1-3	1-3	1-3	COLONY
J.,	1303	- 12 4		T_**	UNAUTHORIZED
34	306	1-16	1-16	1-16	COLONY
	Total			109-04	

					1	R19
ENCROACHMENT	"IN	THE	<b>FOREST</b>	AREA	OF SA	TBARI
					i	-

Sno.	KHÁS	KHAS	Area of the	Annual or and a second second second	REMARK
	RA	RA AREA	Consolidat ed forest land	MENT AS PER SITE	
		******			UNAUTHORIZED
1	454	23-5	23-5	16-00	COLONY
2		<b>ተ</b> ጽ ቀድ	بدن تحد		UNAUTHORIZED
	565	<u>10-16</u>	10-16	10-16	COLONY
3	639	4-4			UNAUTHORIZED
	<u></u>		4-4	4-4	COLONY
4	696	12-3	12-3	2.06	UNAUTHORIZED
7-1			36 3	3-00	COLONY
5	740	30-1	30-1	3″U.⊅	UNAUTHORIZED COLONY
			· · · · · · · · · · · · · · · · · · ·	<u> </u>	UNAUTHORIZED
6	756	13-1	13-1	1-04	COLONY
	7			:	UNAUTHORIZED
7	822	10-4	10-4	10-4	COLONY
	, ,,,,,,,,,,,,,,,,,,,,,,,,,,,,,,,,,,,,,				UNAUTHORIZED
	- 899	<b>64</b> -3	64-3	64-3	COLONY
_				· · · · · · · · · · · · · · · · · · ·	UNAUTHORIZED
9	923	1-9	1-9	1-9	COLONY
	~-				UNAUTHORIZED
10	947	2-6	<u> </u>	2-6	COLONY
4 4	أحدم		أدعد		UNAUTHORIZED
11	977	10-1	10-1	<u> 10-1</u>	COLONY
. 12	978	9-19	أمده		UNAUTHORIZED
	3/0	27.73	9-19	9-19	COLONY
13	983	7-16	7-16	70.16	UNAUTHORIZED COLONY
77. N. 18.				7.10	UNAUTHORIZED *
14	999	8-16	8-16	4-01	COLONY
					UNAUTHORIZED
15	1007	4-10	4-10		COLONY
* *	<u>i. 195 - 180 y 1</u>				<u>UNAUTHORIZED</u>
16	1076	5-9	5-9	ş	COLONY
-					UNAUTHORIZED
17	1080	11-11	11-11	P	COLONY
an and an an an an an an an an an an an an an			'.	The second secon	UNAUTHORIZED
18	1091	9-15	9-15		COLONY
10	1000		The state of the s		UNAUTHORIZED
19	1092	1-10	1-10	1-10	COLONY
20	1000	*30.5			UNAUTHORIZED
	1099	120-0	120-0		COLONY
24	4345	ا د م			UNAUTHORIZED
21	1113	<u>4-16</u>	4-16		COLONY

į	ENCRO/	(CHMEN	IT IN THE FO	REST AREA (	R19 OF SATBARI
Sno.	KHAS RA	KHAS RA AREA	Area of the Consolidat ed forest land	ENCROACH MENT AS PER SITE	REMARK
22	1114	1-10	1-10	1-10	UNAUTHORIZED COLONY
23	1127	99-12	99-12		UNAUTHORIZED COLONY
	Total			181-17	

#### R20 ENCROACHMENT IN THE FOREST AREA OF JAUNAPUR

s.no.	KHASRA No.	Area	Area of the Consolidat ed forest land	Encorach ment As Per Site	STATUS AS PER SITE
	29//9/2	12-10	2-10	0-14	FARM HOUSE
<del>,,,,,,,,,,,,,,,,,,,,,,,,,,,,,,,,,,,,,</del>		<del></del>	1	23 77.15	FARM HOUSE
, u					ENCROACHMENT
2	12/1	2-3	2-3	1-02	C, 10/10/10/10/10/10/10/10/10/10/10/10/10/1
	<del></del>	**************************************			FARM HOUSE
				}	ENCROACHMENT
3	32//10/2	3-01	3-01	0-05	
					FARM HOUSE
					ENCROACHMENT
4	11	4-7		0-08	
. 1			/		FARM HOUSE
F	<b>3</b> 0	12	A 5	0.13	ENCROACHMENT
<u></u>	20	4-2	4-2	0-12	FARM HOUSE
:					ENCROACHMENT
	21	4-7	4-7	0-15	CIVERUMENT
90 (MCH) - 3		***************************************		1 To 1 To 1 To 1 To 1 To 1 To 1 To 1 To	FARM HOUSE
				1	ENCROACHMENT
7	33//24/2	0-16	0-16	0-16	Serechis Control 11:60:14 (
<u>, in ha em</u>	**************************************	<b>*********</b>			Abadi
8	36//25	0-8	0-8	0-08	Encroachment
	the second secon				Farm House
9	43//4/1	0-12	0-12	0-12	Encorachment
	•		<u>}</u>		Farm House
10	8	4-1	4-1	4-01	Encorachment
4 4	- #				Farm House
	46//4/1	<u> </u>	1-5	1-05	Encorachment
12	· • <b>7</b>	5-16	5-16	5-05	Farm House Encorachment
*********		************	2 49	<u> </u>	Farm House
13	9	4-6	4-5	2-05	Encorachment
	<del></del>	1	<u> </u>		Farm House
14	19	4-15	4-15	0-12	Encorachment
4 15 <sub>2</sub> 1. 4 1. 4 1. 4 1. 1.					Farm House
15	25/1	1-16	1-16	1-16	Encorachment
		1	Text s		
اجري ا	Tree / Fin.	-			FARM HOUSE
15	53//9	2-8	2-8	2-08	ENCROACHMENT
					UNAUTHORIZED
1 79	67//1	A.15	1 × 2 × 2	نخریت په	ČOTONÁ (BHEN
_	V///1	4-16	4-16	1-16	BASTI)
-			'		UNAUTHORIZED
18	2/1	1-9	11-9	1-04	COLONY (BHEM
<del></del>	<del></del>	<del> </del>		A T	BASTI) UNAUTHORIZED
		*			COLONY (BHEM
19	9/2	1-9	1-9	1-09	BASTI)
	<del>، من المنظمة المنظمة المنظمة المنظمة المنظمة المنظمة المنظمة المنظمة المنظمة المنظمة المنظمة المنظمة المنظمة ا</del>	<del>                                      </del>	<b>1</b>	**************************************	UNAUTHORIZED
					COLONY (BHEM
20	10	4-16	4-15	1-00	COLONT (BHEM BASTI)
	THE PARTY OF THE P	**************************************	T (		UNAUTHORIZED
		4			WING CINCILLED
21				+	COLONY (BHEM

6	<u>Krozaj or</u>	<del>*************************************</del>			<del>*************************************</del>	UNAUTHORIZED
- Pingle						COLONY (BHEM
-	22	12/1.	1-9	1-9	1-09	BASTI)
			the state of the s			UNAUTHORIZED COLONY (BHEM
	23	19/2	1-9	1-9	1-09	BASTI)
	* p	CALLEGE CONTRACTOR OF CALCULATION	***************************************	<del></del>		UNAUTHORIZED
	-4.4		-			COLONY (BHEM
-	24	20	4-16	4-16	3-10	BASTI) UNAUTHORIZED
						COLONY (BHEM
*	25	21	4-16	4-16	3-00	BASTI)
						UNAUTHORIZED
	26	22/1	1.9	1-9	1-09	COLONY (BHEM
		and a	10.4 V. 10.4 V	<del></del>	1-02	_{BASTI) FARM HOUSE
						ENCROACHMENT
	_27	78//1	4-16	4-16	2-00	
1	•					FARM HOUSE
	28	2	4-16	4-16	1-18	ENCROACHMENT
	نۇۋەرلىسىد					FARM HOUSE
	3.6	_				ENCROACHMENT
	_ 29	3	4-16	4-16	0-07	PT 2 7 1 2 1 1 2 1 1 2 2 2 2 2 2 2 2 2 2 2
				Ì	. F	FARM HOUSE ENCROACHMENT
	30	8	4-16	4-16	1-14	
						FARM HOUSE
	31	11	4-16	4-16	0-09	ENCROACHMENT
	- <del> </del>	THE THE PLANE WAS TO BE			0-05	FARM HOUSE
						ENCROACHMENT
, y-10-14-	. 32	20	4-16	4-16	0-14	
			1			FARM HOUSE ENCROACHMENT
	33	21	4-16	4-16	0-15	manda de la company de la comp
		,				UNAUTHORIZED
	34	79//1	4-16	4-16	i-10	COLONY (BHEM
-	,				15-10	BASTI) UNAUTHORIZED
	استانت	·				COLONY (BHEM
	35	2	4-15	4-16	4-16	BASTI)
		:	<u> </u>			UNAUTHORIZED
	36	8/1	1-14	1-14	1-14	COLONY (BHEM BASTI)
		<del>,, , , , , , , , , , , , , , , , , , ,</del>		<del></del>		UNAUTHORIZED
	27	8/2.	719	2.47		COLONA (BHEW
-			12-17	2-17	2-17	BASTI) UNAUTHORIZED
		1 .	4			COLONY (BHEM
<del>                                     </del>	38	9	4-16	4-16	4-16	BASTI)
Tiohren	ļ		-			UNAUTHORIZED
	39	10	4-16	4-16	0-10	COLONY (BHEM
	-97/14	<del></del>		1	7.19	BASTI) UNAUTHORIZED
-	أحد		-			COLONY (BHEM
-	40	11	4-16	4-16	1-02	BASTI)
	and the same of th	÷	- Andrews	Speech and the second		UNAUTHORIZED
	41	12	4-16	4-16	4-16	COLONY (BHEM
			<del>                                      </del>	A. TA	1.4.70	BASTI) UNAUTHORIZED
	أحد		responses to the second		,	COLONY (BHEM
<b>.</b>	42	13/1	<u> 3-4</u>	3-4	0-04	BASTI)

					•
<del></del>	1		<del>,, , , , , , , , , , , , , , , , , , ,</del>		UNAUTHORIZED
T	1	Ì.	**************************************	-	COLONY (BHEM
4	3 13/2	1-12	1-12	0-04	BASTI)
+		************	<del>~~~</del>	<del></del>	UNAUTHORÍZED
	1		-		COLONY (BHEM
4	4 18/2	2-18	2-18	1-09	BASTI)
					UNAUTHORIZED
			and the second s		COLONY (BHEM
4!	5 19	4-16	4-16	4-16	BASTI)
1	}				UNAUTHORIZED
213	5 20	4-16	4-16	2-00	COLONY (BHEM
	9129	4-10	14-10	-   Z-VU	BASTI) UNAUTHORIZED
	· <b>.</b>				COLONY (BHEM
4	7 21	4-16	4-16	2-11	BASTI)
1				- <del>  7.77  </del>	FARM HOUSE
	<b>-</b>				ENCROACHMENT
4	8 10	3-8	3-8	3-06	
	4.074	A C . C . C . C . C . C . C . C . C . C			SINGAPORE
				· 1	UNIVERSITY
					BOUNDARY WALL
<u> </u>	9 1 1	4-16	4-16	4-16	
					SINGAPORE
				i.	UNIVERSITY
5	0 12	4-16	4-16	3-12	BOUNDARY WALL
<del> </del>	9 25		7.39	3-15	SINGAPORE
<b>.</b>			and the state of t	, manufally manu	UNIVERSITY
			·şa		BOUNDARY WALL
5	1 13	4-16	4-16	3-05	
	1,000				SINGAPORE
1:			di.	:	UNIVERSITY
					BOUNDARY WALL
2	2 18	4-16	4-16	1-05	
	.			en en en en en en en en en en en en en e	UNAUTHORIZED
5	3 20	4-16	4-16	4-06	COLONY (BHEM
		77.0	14-76	9-00	BASTI) UNAUTHORIZED
}.		1	. 16	1	COLONY (BHEM
5-	4 21	4-15	4-16	4-03	BASTI)
					UNAUTHORIZED
			1	1	COLONY (BHEM
<u> </u>	5 22	4-16	4-16	0-04	BASTI)
	a. Privrity				SINGAPORE
		,		1	UNIVERSITY
5	5 23	4-16	4-16	0-10	BOUNDARY WALL
V	7 23	14.78	77-19	<u> </u>	CINCADOOS
1			<b>[</b>	imoiro	SINGAPORE UNIVERSITY
		ł		ļ. ·	BOUNDARY WALL
5.	7 24	4-16	4-16	2-12	Action assistants and appropriate
***					SINGAPORE
	1	1	; mortination and the second		UNIVERSITY
ر دونسو	10000		las	j	BOUNDARY WALL
)	3 92//1	4-16	4-16	2-10	
	ľ.			}	UNAUTHORIZED
50	114	4-6	4-6	N 40	COLONY (BHEM
<del></del>	7. (*** ).	<u> </u>	770	0-12	(BASTI)
	1				UNAUTHORIZED
50	15	4-16	4-16	1 42	COLONY (BHEM
		7747	. TO	4-16	BASTI)
- X - 1	a.				UNAUTHORIZED
6	16	4-16	4-15	4-16	COLONY (BHEM BASTI)
			the state of the s		[Unit 11]

			,			
0	<del></del>	- 10 - 10 - 10 - 10 - 10 - 10 - 10 - 10	<u> </u>			UNAUTHORIZED
2	. 82	4	4-16	4-16	0-16	COLONY (BHEM BASTI)
	-					· · · · · · · · · · · · · · · · · · ·
1						SINGAPORE UNIVERSITY
	83	5	4-16	4-16	1-11	BOUNDARY WALL
			مقدماورات طرخها متا			UNAUTHORIZED COLONY (BHEM
	84	7	4-16	4-16	0-10	BASTI)
رونگو در مانیو					-	UNAUTHORIZED COLONY (BHEM
	85	8	4-16	4-16	4-16	BASTI)
			}	<u>.</u>		UNAUTHORIZED COLONY (BHEM
	86	9	4-16	4-16	4-16	BASTI)
			ir particular and the second		Name of the second	UNAUTHORIZED COLONY (BHEM
-	<u>87</u>	10	4-16	4-16	4-16	BASTI)
-			- A Marie Carlo			UNAUTHORIZED COLONY (BHEM
	- 88	11	4-15	4-16	1-00	BASTI)
				rougher direction		UNAUTHORIZED COLONY (BHEM
	89	12	4-16	4-16	4-03	BASTI)
1			-			UNAUTHORIZED
1	90	13	4-16	4-16	4-00	COLONY (BHEM BASTI)
mimenium	·					FARM HOUSE
ļ	91	3	4-16	4-15	0-15	ENCROACHMENT
	- :					FARM HOUSE
	92	8/2	3-3	3-3	1-10	ENCROACHMENT
-			4			FARM HOUSE
	93	12	4-16	4-16	0-16	ENCROACHMENT
	. :					FARM HOUSE
-	94	19/2	3-10	3-10	3-10	ENCROACHMENT
-		-	To the state of th			EADM LICUICE
	95	10	4-16	4-16	0-07	FARM HOUSE ENCROACHMENT
						FARM HOUSE
	96	11	1-8	1-8	1-08	ENCROACHMENT
						FARM HOUSE
	97	12	3-14	3-14	3-14	ENCROACHMENT
	**************************************					FARM HOUSE
-	98	13	5-16	5-16	0-10	ENCROACHMENT
		:				FARM HOUSE
1	99	4	4-18	4-18	0-14	ENCROACHMENT
	1	Negrita	Market and an analysis of the second	-	, , , , <u>, , , , , , , , , , , , , , , </u>	
	100	LI5	15-16	15-16	0-12	FARM HOUSE ENCROACHMENT
	Î					***
:	101	116	7-18	7-18	7-02	FARM HOUSE ENCROACHMENT
وهاؤيته والمقدو		:				
	102	119	4-16	4-16	4-16	FARM HOUSE ENCROACHMENT
-	· · · · · · · · · · · · · · · · · · ·	· · · · · · · · · · · · · · · · · · ·	· · · · · · · · · · · · · · · · · · ·	<del> </del>	1 1 14 14	EXCROMODUEN!

Min.	7. <b></b>	· · · · · · · · · · · · · · · · · · ·				
	103	125-	46-10 -	<del>46</del> -10	15-10	FARM HOUSE ENCROACHMENT
	104	126	11-13	11-13	3-06	FARM HOUSE ENCROACHMENT
	105	127	28-3	28-3	1-00	FARM HOUSE ENCROACHMENT
	106	130	23-2	23-2	1-10	FARM HOUSE ENCROACHMENT
	107	131min	106-03	96-11	1-11	FARM HOUSE ENCROACHMENT
	108	<del></del>	55-13	46-1	14-00	FARM HOUSE ENCROACHMENT
	109	133	10-4	10-4	2-10	FARM HOUSE ENCROACHMENT
-	110	134	99-6	99-6	3-06	FARM HOUSE ENCROACHMENT
	111	137 Total	19-5	19-5	7-05	FARM HOUSE ENCROACHMENT
į	<del></del>	IOCH	<u></u>		287-05	

ENCROACHMENT IN THE FOREST AREA OF DERA MANDI

5.NO	MUSTATIL NO.	KHASRA NO	TOTAL AREA	ENCROAC HMENT AREA	REMARK
1	5	5	87-19	20-16	Jawahar Colony
<del>,                                    </del>			4-16		Farm House
2	6	6		1-14	Encroachment
		<b>*</b> * * * * * * * * * * * * * * * * * *	4-16		Farm House
3 -		7		3-11	Encrpachment
	<del></del>	<del>Ţĸironiotinininininterili</del>	4-16		Farm House
4		8	1	2-18	Encroachment
	*******************************		4-16		Farm House
5	4. -	9	1 - 4	1-06	Encroachment
<del>.</del>	<u> </u>		4-16		Farm House
6	:	11	7-10	3-00	1
<u>~~~~~~</u>	1	I de de	4-16	<del>                                      </del>	Encroachment
<del>j</del>		12	4210	3-17	Farm House
<u> </u>	<u> </u>	<u> </u>	1-2	<del>                                      </del>	Encroachment
8		13/2		1-2	Farm House Encroachment
<del>*************************************</del>	<u> </u>	distribution	4-16	1 -	Farm House
9:		19	4_70	2-06	
10	· <del>                                     </del>	20	4-16	416	Encroachment
11	***************************************	21	<del>,,,,,,,,,,,,,,,,,,,,,,,,,,,,,,,,,,,,,</del>	4-03	Jawahar Colony
12		22	4-16 4-16	2-12	Jawahar Colony
+4.	<del>}</del>		<del>455</del>		Jawahar Colony
12	11	15	4-3		Farm House
13		173	<u> </u>	4.3	Encroachment
ektroni		d or sec	2-0	1	Farm House
14		16/2		2-0	Encroachment
4.6	1.2	0.00	2-5		Farm House
15	16	9/2		2,-5	Encroachment
: 4 //*		******	2-0		Farm House
16	19	19//6/2		<u> 2-0</u>	<u> Encroachment</u>
ar <del>es</del>			4-8		Farm House
17	25	25//1	<u> </u>	<u> 2-15</u>	Encroachment
46.			4-12	la a.s	Farm House
18	<del> </del>	2		0-09	Encroachment
+ M		1_	4-8		Farm House
19	**************************************	5	<u> </u>	2-15	Encroachment
<b>.</b>			4-12		Farm House
20	<u> </u>	6	<u> </u>	412	Encroachment
71-1	1		4-16		Farm House
21	<del></del>	7		1-05	Encroachment
			4-16		Abadi
of six				}	ENCROACHMENT
22		9		0-05	THE PARTY NAMED IN THE PARTY OF
			4-12		Abadi
		in any and any and any and any any and any any any any any any any any any any	1	-	ENCROACHMENT
23	4.	lia	1	1 i	ニニュー・アンマン・コンドー・コンドー・コンドー・コンドー・コンドー・コンドー・コンドー・コンド

ال به بارها <del>به بارها.</del>		1	4-8		Abadi
		A Comment			ENCROACHMENT
4		11		2-05	
<del>(an yada</del>	<u> </u>		4-12		Apadi
			ملام		ENCROACHMENT
5		12		0-07	
**************************************			4-12		Farm House
6		14		3-02	Encroachment Farm House
			4-8	N 0	Encroachment
7		15	4-12	48	Farm House
ev arine		. 146	4-T-	3-11	Encroachment
28	<u> </u>	16	4-16	U + +	Farm House
		17	4-10	2-12	Encroachment
29	<u> </u>	1.1.1	4-12		Farm House
20		18	,	0-17	Encroachment
30	<u> </u>		2-8		Farm House
<b>Դ</b> †		21/1	-	02-08.	Encroachment
31	<del> </del>		4-8		Farm House
32	•	23	, ,	0-12	Encroachment
<del>Andria dirita</del>	<del>-                                     </del>		4-12		Farm House
33		25	,	0-15	Encroachment
<del>77</del>			4-12	•	Farm House
34	26	26//1		0-07	Encroachment
, , , , , , , , , , , , , , , , , , , ,			4-12		Farm House
35		2		<u> </u>	Encroachment
			4-8		Farm House
36		3		0-11	Encroachment
			1-0		Farm House
37		11/2		0-11	Encroachment
, -,, ,, , , , , , , , , , , , , , ,			4-16	The second secon	Farm House
38		12		4-,16	Encroachment
			1-15		Farm House
39		14/1Min_	······································	116	Encroachment
		ar iin proj	1-12	0.46	Farm House
1/1/7		15/2		0-16	Encroachment Farm House
40	<del></del>	<b>\$</b>	4 4 4	T)	
			4-16	n e	<b>‡</b>
41	27	21		0-5	Encroachment
41	27		4-16		Encroachment Farm House
	27	21 22	4-16	0-5	Encroachment Farm House Encroachment
41	27	22		0-7	Encroachment Farm House Encroachment Farm House
41	27		4-16 4-16		Encroachment Farm House Encroachment Farm House Encroachment
41	27	22	4-16	0-7	Encroachment Farm House Encroachment Farm House Encroachment ABADI
41 42 43		22   23	4-16 4-16	0-7	Encroachment Farm House Encroachment Farm House Encroachment
41	33	22	4-16 4-16 4-16	0-7	Encroachment Farm House Encroachment Farm House Encroachment ABADI ENCROACHMENT
41 42 43		22   23	4-16 4-16	0-7	Encroachment Farm House Encroachment Farm House Encroachment ABADI ENCROACHMENT ABADI
41 42 43 44		23	4-16 4-16 4-16	0-7 0-8 0-14	Encroachment Farm House Encroachment Farm House Encroachment ABADI ENCROACHMENT ABADI
41 42 43		22   23	4-16 4-16 4-16	0-7	Encroachment Farm House Encroachment Farm House Encroachment ABADI ENCROACHMENT ABADI ENCROACHMENT
41 42 43 44		23	4-16 4-16 4-16	0-7 0-8 0-14	Encroachment Farm House Encroachment Farm House Encroachment ABADI ENCROACHMENT

		4, 4, 4, 4, 4, 4, 4, 4, 4, 4, 4, 4, 4, 4	2-8		ABADI
	<u>.</u>	man (mana) (direct	, <del>, , , , , , , , , , , , , , , , , , </del>	#-C-C-C-C-C-C-C-C-C-C-C-C-C-C-C-C-C-C-C	ENCROACHMENT
7	] - }	17/3	·	28	
, <del>,,,,,,,,,,,,,,,,,,,,,,,,,,,,,,,,,,,</del>	<del></del>		0-06		ABADI
		and the state of t			ENCROACHMENT
3	37	2/3/1		15	
<del>4 - 4 - 4 - 4 - 4</del>			0-11		ABADI
					ENCROACHMENT
9		3/1		0-11	
	*		2-8		ABADI ENCROACHMENT
0		8/1		28	LIVENOMORIVILIVI
<u>V</u>		10/ L	0-15		ABADI
	*		A distribution		ENCROACHMENT
1		9/1	:	015	L. (C) (C) (C) (C)
<del></del>		777	4-12		ABADI
		^			ENCROACHMENT
2	39	6		1-00	and the state of t
rioòne va. <u>waisa'i</u>			1-5		ABADI
				1,	ENCROACHMENT
3	<del>(14)</del>	14/2		1-5	Y D V C T
			1-16		ABADI ENCROACHMENT
<b>3</b> 4		17/1	3	1-16	ENCROMOTHIEN
8:7 T		***************************************	0-2	<del>ora   Papini</del> manara	ABADI
		į .		·	ENCROACHMENT
55		17/2		0-2	
	· ·		1-6		ABADÎ
	<b>,</b>				ENCROACHMENT
56		20/1		1-6	A STATE OF THE STA
			1-6	'	ABADI
وشي		2472	,	4 . 2	ENCROACHMENT
57		21/2	4-16	1-6	ABADI
					ENCROACHMENT
58	40	40//1		1-12	And the state of t
	•	min graftim in dimensión exemples in mensión	4-12		Farm House
59		10	: -	1-10	Encroachment
			4-16		ABADI
és:				<b>.</b>	ENCROACHMENT
50	41	12		416	
>	-	la proposition de la constante	1-9		ABADI
61	-	23/2		1-9	ENCROACHMENT
<del> </del>	· · · · · · · · · · · · · · · · · · ·	- \ <u>&lt;-4/</u>	0-5	1-7	ABADI
			10-5		ENCROACHMENT
62		25/2		0-5	LINCKOMUNICIAL
<b>7</b>			1-18	The state of the s	ABADI
		, vi svije same	*******		ENCROACHMENT
	1	i	8	1	1 - 1/25 - 1/2 0:5/1 5- 01/2 mm 10.0 :

<del></del>		**************************************	1-4	<del>} \ \ \ \ \ \ \ \ \ \ \ \ \ \ \ \ \ \</del>	ABADI
	į	:	# T		ENCROACHMENT
* .ab.		A 2 11 7 10		1-4	ENGLY ONE MAINT
4	44	44//7/2	3-7	L F	ABADI
	1		]3- <i>f</i>		ENCROACHMENT
55	45	45//3/1		3-7	THE ACTUACH STATE OF SECTION S
79		14073	1-8		ABADI
					ENCROACHMENT
66	,	11/1	- <del>2</del>	1-8	
***			1-4		ABADI
			***	Angular and Andreas	ENCROACHMENT
57-		21/1		1-4	i
	<del></del>		2-0		ABADÍ
	1				ENCROACHMENT
68	47	47//9/2		2-0	
******			2-9		ABADI
			•	i i	ENCROACHMENT
69		23/2		2-9	
e			1-5		ABADI
			and the same	·	ENCROACHMENT
70		24		1-5	
			1-14		ABADI
					ENCROACHMENT
71	49	49//25/1	<u> </u>	114	
•	-		1-3	Livocommunicati	ABADI
-	<u>.                                    </u>			-	ENCROACHMENT
72	54	17/2		13	
			3-0	· ·	ABADI
70	55	CC (MAP)		<b>3</b> - 0	ENCROACHMENT
73	33	55//14/2	4-12	30	Farm House
74	56	56//3	14-TZ	16	
<u> </u>	20	39/73	4-12	- μ.: Υ	Encroachment Farm House
75	60	60//4	7 1.4	4-12	<b>,</b>
<del>7.V</del>	<u> </u>	90177	4-12	1 4 T T	Encroachment Farm House
76		7	, * *****	4-12	Encroachment
<del></del>	· · ·		4-12		Farm House
77.	61	21	. A contraction	0-13	Encroachment
<del></del>			4-12		Farm House
78		22	* <del>* *</del>	0-11	Encroachment
<del>V*™iēgai'hvalii</del> i	:-		3-1		Farm House
79		23/1		0-07	Encroachment
- 3.mg 4.444			4-16		Farm House
80		25		117	Encroachment
			4-16		Farm House
81	62	4		0-11	Encroachment
			4-15		Farm House
82		5		4-16	Encroachment
·,. · · · · · · · · · · · · · ·			4-16		Farm House
83		25		3-10	Encroachment

***************************************		· · · · · · · · · · · · · · · · · · ·	2-0		Farm House
14	65	65//5/1		2-0	Encroachment
· · · · · ·		1 7 7 7 7 7 7 7	0-5		Farm House
15		5/2		0-5	Encroachment
			1-3		ABADI
	A CALLAND AND A CALLAND A CALLAND AND A CALLAND AND A CALLAND AND A CALLAND AND A CALLAND AND A CALLAND AND A CALLAND AND A CALLAND AND A CALLAN		1.3		ENCROACHMENT
36	69	69//		1-3	
<b>7</b> 0	Va	<u> </u>	1-17		ABADI
	ww.		1		ENCROACHMENT
37	73	73//14/2	· .	1-17	
<del></del>		2 27 / 1 1 1 1	4-10		ABADI
			1 10		ENCROACHMENT
38	·	10/2	major e constitution	4-10	LINCKOACIIIILIVI
<u> 10</u>		19/2	1-4	1. TA	TABADI
	ļ		with T		ENCROACHMENT
89	75	75//17/2		1-4	1 1 1 14 14 14 14 14 14 14 14 14 14 14 1
<u> </u>	47-	* 21/4//4	2-4	****	ABADI
		i.	-		ENCROACHMENT
90	77	19/1		24	
<u> </u>			0-14		ABADI
	transport of	Terrent per	UAT		ENCROACHMENT
91	78	18/2		0-14	The second section of the second seco
and the		19914	0-16		ABADI
*		,	D TO		ENCROACHMENT
92		20/1		0-16	
			1-3		ABADI
	+		,	a	ENCROACHMENT
93		21/1		1-3	
<del>garantan ya k</del>	·····		2-3	T.,,	ABADI
					ENCROACHMENT
94		22/3	1.75 m	2-3	mention manage and an analysis of A contragrage as
<u> Taring Palangan maga</u>			0-13		ABADI
:		1000		]	ENCROACHMENT
95		23/2		0-13	
			2-0		ABADI
				·	ENCROACHMENT
96	79	79//25/2		2-0	2
*	*		3-4		ABADI
	1		** ** *		ENCROACHMENT
97	81	81//24		3-4	
			1-16		ABADI
				-	ENCROACHMENT
98	82	82//19		1-16	
			1-19	2.00	ABADI
		1	1		ENCROACHMENT
·			4		
99	84	84//11/2		1-19	form 4 20 mile 17 10 10 10 10 10 11 11 11 11 11 11 11 11
99	84	84//11/2		1-19	
99	84	84//11/2	1-0	1-19	ABADI ENCROACHMENT

£.				**	
<u> </u>	1		4 4 4 4	114. · · · · · · · · · · · · · · · · · · ·	N D A INT
			1-14		ABADI
404		711		1-00	ENCROACHMENT
101		2/1	1-10	14-04	ABADI
,				and the state of t	ENGROACHMENT
102		6/2		110	
	***		3-11	1	ABADI
	C.E. very manuful.				ENCROACHMENT
103		12/2		311	
			2-4		ABADI
104	1	מב ום		2-,4	ENCROACHMENT
104		25/2	1-2	L'AT	ABADI
1			1 2	,	ENCROACHMENT
105	87	9/2		1-2	
			1-3		ABADI
					ENÇROACHMENT
106		10/1	,	1-3	
			4-12	40000000000000000000000000000000000000	ABADI
					ENCROACHMENT
107		16	3-11	4-12	ABADI
<u>.</u>		*	2-77		ENCROACHMENT
108	<b>.</b> ₹.	14/2		3-11	
	<del></del>		0-19 1/2		ABADI
1				To the state of th	ENCROACHMENT
109	91	16		0-19 1/2	
		and the second s	2-8		ABADI
110	96	06114714	, i	1.	ENCROACHMENT
110	130	96//12/1	2-8	2-8	ABADI
		in the second se	2-0		ENCROACHMENT
111		14/2	-	2-8	TINGLOWCI ILITINI
THE SPECIAL PRINT			2-3		ABADI
	_	·	-		ENCROACHMENT
112		19/1		1-00	-
			2-7		ABADI
113	103	103//20/1		7	ENCROACHMENT
***	1297	1.03//20/1	0-6	2-7	ABADI
			0.0		ENCROACHMENT
114	104	20/2		06	
		· · · · · · · · · · · · · · · · · · ·	1-12		ABADI
					ENCROACHMENT
115	106	106//12/1		20	- Control of the Cont
			1-6	vicenes de la constante de la	ABADI
116	108	2/2			ENCROACHMENT
		414	15 45	1-6	
			3-12	***************************************	ABADI
117	108	13/2		בא. ד	ENCROACHMENT
<del></del>		- [		1-03	l.

ing the second constitution of the second consti	**************************************		4-16		ABADI ENCROACHMENT
118	n you have been seen as a	14		0-16	
**********		•	4-16		ABADI
4 4 75		20		0-08	ENCROACHMENT
119		20	0-8	10-00	ABADI
					ENCROACHMENT
120	110	3/1		0-8	B Manage and the Amelika million international section in the section of t
			4-16	:	ABADI
121		12		0-16	ENCROACHMENT
	**************************************		4-16		ABADI
					ENCROACHMENT
122		21/1-2		0-06	<del>o i depte mai ĝis mini julia di egis e a la Leo e e e di interior di de a della este del de</del>
			4-16		ABADI
123		22		0-12	ENCROACHMENT
	<del></del>		3-2		ÁBADI
		<b> </b>			ENCROACHMENT
124	<del> </del>	24/2		32	A. Co. A. Pro-7
			2-4		ABADI ENCROACHMENT
125	111	2/1	,	0-14	
			1-3		ABADI
خراجه د		and the			ENCROACHMENT
126		4/1	1-0	1-3	ABADI
<u> </u>		. ^	1-0	<u>.</u>	ENCROACHMENT
127		7/2		1-0	
			1-12		ABADI
128	*****	8/2	-	1-12	ENCROACHMENT
420		0/2	12-0		ABADI
				permeter rite rite rite rite rite rite rite	ENCROACHMENT
129		18/1		2-0	
			4-12		ABADI
130	112	3		0-02	ENCROACHMENT
		<u> </u>	4-12		ABADI
	,			***************************************	ENCROACHMENT
131	<del>,</del>	4		0-10	
<u>-</u> -		**************************************	1-18		ABADI
132		5/1		0-06	ENCROACHMENT
	· · · · · · · · · · · · · · · · · · ·		4-16	<del>  Y                                   </del>	ABADI
ــــــــــــــــــــــــــــــــــــــ					ENCROACHMENT
133		7		0-16	The same of the sa
			4-16		ABADI
134	118	- la -	<u> </u>		ENCROACHMENT
1	1440		<u> </u>	1-14	

			····		
* * *		The state of the s	4-12		ABADI
	7	, , , , , , , , , , , , , , , , , , ,	1		ENCROACHMENT
35	119	119//1		0-10	
<del>, , , , , , , , , , , , , , , , , , , </del>			4-16		ABADI
				- i - i - i - i - i - i - i - i - i - i	ENCROACHMENT
36	· · ·	9		1-00	
<del>\$ 2.6 2.5 4.5 ***</del>			4-16	The same of the sa	ABADI
					ENCROACHMENT
37		12		1-04	<u> </u>
		;	4-15		ABADI
			į.		ENCROACHMENT
.38		19		1-08	
.) engle			4-16		ABADI
	·				ENCROACHMENT
39		22		1-12	
4.44.12			4-12		ABADI
	***************************************				ENCROACHMENT
40	120	120//1	.1	0-09	
· ex migrigation of			2-16		АВАДІ
,			· · · · · · · · · · · · · · · · · · ·		ENCROACHMENT
41	`.	6/1		2-00	
era era era			4-16		ABADI
				-	ENCROACHMENT
42		10	; -	0-14	A.B. 770000000000000000000000000000000000
			4-16		ABADI
					ENCROACHMENT
143		11		1-00	:
्राप्तः <b>अञ्चलक्षाः, र</b> ागाः । स्म	<b>1</b>		4-16		ABADI
	•	i i	in the second		ENCROACHMENT
144		13	a de la composition della composition della comp	1-00	
			4-16		ABADI
		<u>.</u> .			ENCROACHMENT
145		14	}	2-13	
			4-16	, , , , , , , , , , , , , , , , , , ,	ABADI
:•					ENCROACHMENT
146		15		0-07	
	1		4-12	2.4. L. Joe Colle 1	ABADI
( w:-				3	ENCROACHMENT
147 -	±22	122//5		412	
			1-16		ABADI
			į.		ENCROACHMENT
148	123	123//3/2		1-16	, · · · · · · · · · · · · · · · · · · ·
			1-17		ABADI
		ini Orași Bir			ENCROACHMENT
149		4/2		1-17	
			5-12		ABADI
:		-	- American	-	ENCROACHMENT
150		5		5-12	
Catalogue Carlotte	76		3-0		ABADI
				***************************************	ENCROACHMENT
151		6	. 1	3-0	ENCOUNCINE!

Í					
<del></del>	*		2-16		ABADI
	1 .				ENCROACHMENT
152		11/2	<del> </del>	1-07	
		†	4-16		ABADI
455		1		1 15	ENCROACHMENT
153		12	4-16	1-13	ABADI
}			7-10		ENCROACHMENT
154		15		2-16	F1401004011(1)E141
			4-16		ABADI
1					ENCROACHMENT
155		16		4-16	
			4-16		ABADI
i i i i i i i i i i i i i i i i i i i				, , , ,	ENCROACHMENT
156		17	4-16	4-16	ABADI
1			4-10		ENCROACHMENT
157		18		4-16	
			4-16		ABADI
			.  	:- :::	ENCROACHMENT
158		19		4-16	
	*		4-16		ABADI
159	-	20	<u> </u>	4.16	ENCROACHMENT
173		4 .	4-16	4-16	ABADİ
		1			ENCROACHMENT
160		21	a in a final state of the state	4-16	المساد ورث ورث و ورث و دار المساد و ورث و دار
			4-16		ABADI
	The state of the s			The state of the s	ENCROACHMENT
161		22		4-16	The second secon
	*		4-16		ABADI
162		23		4-16	ENCROACHMENT
			4-16	17-70	ABADI
				;	ENCROACHMENT
163		24		4-16	
1 1 1 1 1 1 1 1 1 1 1 1 1 1 1 1 1 1 1 1			4-16		ABADI
		ļ			ENCROACHMENT
164		25		4-16	
	Para de la composição d	-	5-8		ABADI
165	124	124//1		5-8	ENCROACHMENT
. स्टेस्टर्क्टक्केस्टर्स			2-15		ABADI
	and the second s				ENÇROACHMENT
166				2-15	Service and and all the A. I.
			2-1	······································	ABADI
167	and the state of t		*		ENCROACHMENT
167		9		2-1	
		*	4-1		ABADI
168		l in		i i i i i i i i i i i i i i i i i i i	ENCROACHMENT
1 - 1 - 1 - 1 - 1 - 1 - 1 - 1 - 1 - 1 -	<u> </u>	10	<u> </u>	4-1	

9		·			
			3-6		ABADI
					ENCROACHMENT
169		11		3-6	
			2-5		ABADI
<b>.</b>	.+.				ENCROACHMENT
170		12		2-5	
The second			0-19		ABADI
		LOCAL MARKET	or domain		ENCROACHMENT
171		19		0-19	
		:	4-4		ABADI
	1		Amush Tropped		ENCROACHMENT
172	-	20	<u> </u>	4-4	<u></u>
		stere de la companie	4+9	1"	ABADI
1		أم			ENCROACHMENT
173	4	21		4-9	
		*****	13-9	-	ABADI
174	125	125	***	1 3.43	ENCROACHMENT
1.77	1243	147	120-0	12-12	ABADI
وتطنقهمية		E .	120-0		[:
175	126	126	Commission of the Commission o	15-00	ENCROACHMENT
*****	AAY	1449	120-0	15-00	ABADI
			14.0-0	1	ENCROACHMENT
176	131	1131		1-00	ENAMED IN CONTRACT IN COLUMN
T THE THE TANKS	TOTAL		<del></del>	399-8.5	

R-22

## Encroachment in Village Tughlakahad

Khasra No	Area (As Per Fleid Book)	Area of the Consolidated forest	Encroachment Area as per site	Forest Area as per site	STATUS AS PER SURVEY
745	19-18	19-18	6-10	13-08	Abadi Enroachment
2143/749	1-Z	1-2	j1-05		Abadi Enroschment
2209/1046	31-19	31-19	29-11	2-08	Abadi Enroachment
2672/1049	Q-4	0-4	0-04		Abadi Enroachment
2673/1049	0-4	0-4	10-04		Abadi Enroachment
2674/1049	0-7	0-7	(0.07	Ű	Abadi Enroachment
4058/2675/1049	1-5	1-6	1-05	Ø	Abadi Enroachment
4059/2675/1049	2.18	2-18	2-18	a	Abadi Enroachment
2218/1051	0.8	0-8	0-08		Apagi Enroachment
2220/1051	Z-9	2-9	2.09	Large reputing the large and t	Abadi Enroachment
2222/1052	1-1	1.1	1.01		Abadi Enroachment
2225/1053	0-14	0-14	0-14		Abadi Enroachment
2226/1053	0-19	0-19	10-19		Apadi Enroschment
2228/1053	0-9	0-9	10-09	The state of the s	Abadi Enroachment
2071/1055	1-7	i7	1.07		Abadi Enroachment
-2072/1055	0-3-	10-3	10-03		Abadi Enroachment
2073/1055	10- <u>1</u>	0-1	0-01		Abadi Enroachment
1258/2	0-9:	0.5	0-9		Abadi Enroachment
2639/ <b>19</b> 53/1406	0-17	0-17	0-17		Abadi Enroachment
1483	5-1	5-1	5-01		
2253/1509	0-4	0-4			Apadi Enroachment
2259/2260/1509	<del></del>		0-04		Abadi Enroachment
The state of the s	0-18	0-18	0-18		Abadi Enroachment
2271/1518	1-2	1-2	1-02	####	Abadi Enroachment
2273/1518	2-13	2-13	2-13	CONTRACTOR AND ADDRESS OF THE PERSON OF THE	Abadi Enroachment
1520	3-0	3-0	3-00	0.	Abadi Enroachment
2162/1523	2-4	2-4	2-04	0	Abadi Enroachment
1540	1-2	1-2	1-02	0	Abadi Enroachment
1541	7.7	7-7	7-07	And in column 2 is not in column 2 in colu	Abadi Enroachment
1542	2-1	2-1.	2-01	0	Abaği Enroachment
2279/1543	0-03	0-3	0.03		Abadi Enroachment
2280/1543	0-15	0-15	0-15	The second secon	Abadi Enroachment
2281/1543	0-11	0-11	<b>3-11</b>	0	Abadi Enroachment
2282/1543	1-6	1-5	1-06	<del></del>	Abadi Enroachmen;
2283/1543	0-2	0-2	0-02		Abadi Enroachment
2284/1543	1-1	1-1	1-01	<del></del>	Abadi Enroachment
2287/1545	12-3	12-3	12-03	i v	7755C100370000000
2288/1545	3-17	3-17	3-17	i i	Abadi Enroachment Abadi Enroachment
2289/1545	13-01	13-01	13-71		THE RESIDENCE AND PARTY HIS THEFT FIRST WAS ARRESTED AND ADDRESS.
2290/1545	1-7	1-7		<del></del>	Abadi Enroachment
2291/1545	<del> </del>		147		Abadi Enroachment
	3-17	3-17	3-17		Abadi Enroachment
2292/1545	25-15	<del>-</del>	5 25-15	0	Abadi Enroachment
2294/1545	14-5	14-5	14-05	0	Abadi Enroacitment
1555	5-1	3-0	3-C0	0	Abadi Enroachment
1563 2304/1565	15-15	15-15	15-18	0	Abadi Enroachment
<del></del>	1-19	1-19	1-19	<del></del>	Abadi Enroachment
2307/1565	2-7	2-7	207	<u>  0</u>	Abadi Enroachment
1876	2-6	2-6	2-65	1 0	Abadi Enroachment

Tribing and the first	Area (As Per Field Book)	Area of the Consolidated forest	Encroachment Area as per site	as per site	STATUS AS PER SURVEY
1586	0-11	0-11	0-11	0	Abadi Enroachment
1587	13-5	13-5	13-05	a	Abadi Enroachment
The state of the s	1-2	1-2	2-02	0	Abadi Enroachment
2696/1588	0-19	0-19	D-19		Abadi Enroachment
1589	1-16	1-16	1-16	Ç	Abadi Enroachment
2178/1594	0-12	0-12	D-12	0	Abadi Enroachment
2179/1594/3/2		12-19	11-07	1-12	Abadi Enroachment
2315/1597	12-19	N L	3-05	Ö	Abadi Enroachment
2316/1597	3-5	3.5	2.13	0	Abadi Enroachment
2317/1597	2-14	2-14	5-01	·	Abadi Enroachment
2318/1601	5-1	5-1			Abadi Enroachment
4066/2319/1601	2-13	7-13	7-13 10-14		Abadi Enroachment
4067/2319/1601	0-14	0-14	604	-	Abaoi Enroachment
- 4068/2319/1601	6-4	6-4	13-02	î <u>.</u>	Abadi Enroachment
1604	14-18	14-18	19-11	1 ·	Abadi Enroachment
1608	19-11	19-11	<del></del>		Abadi Enroachment
2320/1607	1-13	1-13	1.13		Abadi Enroachment
2321/1507	4-12	4-12	4-12		@ Abadi Enroachment
2322	2-6	2-6	2-06	5	o Abadi Enroachment
2323/1507	0-10	0-10	0-10		of Abadi Enroachment
1608	1-12	1-12	1-12	A Company of the Comp	Company of the Party of the Par
2327/1614	1-01	1-01	1-01	f	0 Abadi Enroachment
2341/1616	5-1	5-1	5-01	<del></del>	Abadi Enroachment
2343/1616	0-12	0-12	0-12		D Abadi Enroachment
2344/1617 to 2356/161	7 5-08	S-08	1-12		6 Abadi Enroachment
2389/1623	128-6 √	28-6	13-16		10 Abadi Enroachment
1772/1 <del>6</del> 47 TO 1773/16		288-15	45-10		5 Abadi Enroachment
1666	290-1	290-1	1-15		05 Abadi Enroachment
2531/1668/1669	31-10	31-10	15-10		00 Abadi Encroachment
THE PERSON NAMED IN COLUMN TWO IS NOT THE PERSON NAMED IN COLUMN TWO IS NAMED IN COLUMN TWO IS NAMED IN COLUMN TWO IS NAMED IN COLUMN TWO IS NAMED IN COLUMN TWO IS NAMED IN COLUMN TWO IS NAMED IN COLUMN TWO IS NAMED IN COLUMN TWO IS NAMED IN COLUMN TWO IS NAMED IN COLUMN TWO IS NAMED IN COLUMN TWO IS NAMED IN COLUMN TWO IS NAMED IN COLUMN TWO IS NAMED IN COLUMN TWO IS NAM	14-5	14-5	1-14		11 BARBER'S MOSQUE
1670	159-11	159-11	43-00	115	11 Abadi Enroachment
1671 Total	6760-1		403-02		- 46 . F

### R23 ENCROACHMENT IN THE FOREST AREA OF PULPEHLADPUR

S.NO.	Khasra No	Total Area (In Bigha- Biswa)	Total Forest Area Khasra Vise (In Bigha - Biswa)	Encrochment Area	Remark
					ABADI
1	309	2-16	2-16	1-18	ENCROACHMENT
	,				ABADI
2	310	157-7	157-07	47-09	ENCROACHMENT
		· · · · · · · · · · · · · · · · · · ·		ED 10	ABADI
3	311	120-0	120-0	52-10	ENCROACHMENT
					ABADI
4	312	72-19	72-19	16-10	ENCROACHMENT
			,		ABADI
5	313	123-17	123-17	34-16	ENCROACHMENT
		1			ÁBADI
6	314	47-09	47-09	12-10	ENCROACHMENT
1 44					ABADI
7	315	155-18	155-13	72-10	ENCROACHMENT
	TOATL			246-03	

<sup>\*</sup>Encroachment of 8-0 Bigha — Biswas in Khasra nos. 310 (8-0) removed on 08/03/2019.

## Annexure-R24

<del></del>	Khasra	Area	4		est area of Rajok			
No.				per Forest Revenue Area record As Per		As	Encroachment As Per Site	Status as Per Site
1	<del> </del>	Bigha	Biswa			, , , , , , , , , , , , , , , , , , ,		
nensing die	124	3	16	0	3-16	Farm House		
2				<u>.</u>	de la constant de la	Encroachment		
	125	1	16	0-06	1-10	Farm House		
<u> </u>						Encroachment		
<del>, , , , , , , , , , , , , , , , , , , </del>	155	4	16	2-16	2-00	Farm House		
4						Encroachment		
<del></del>	1137/2	0	16	0-02	0-14	Abadi		
5	,			-		Encroachment		
*******	1151	2	17	0-09	2-08	Abadi		
6	1					Encroachment		
<del>gera (ha lit</del> i) 12	1154	4	7	0-07	4-00	Abadi		
7	. —	1				Encroachment		
<del></del>	1155	4	16	4-11	0-05	Abadi		
8	1	·				Encroachmen		
<del> </del>	1156	4	16	10	4-16	Abadi		
9	A					Encroachmen		
مين منتخص نيب بيد نيد :	1157	4	2	10	4-02	Abadi		
10	\$:		-	•	* 1 <b>V.L</b>	Encroachmen		
Lit. <del>Verbin i 116 est.</del>	1158	3	7	0-13	2-14	Abadi		
11	£:	ي	<i>F</i>	0-13	2-14	Encroachmen		
	1159	14	16	1-16	3-00	Abadi		
12		17	1 440	1 2,20	2 00	Encroachmen		
<del></del>	1160	4	16	4-08	0-08	Abadi		
÷ 2	1	1 71	10	7-00	U-00	1 .		
13		<u> </u>	1.0	4 64	- <del> </del>	Encroachmen		
14	1162	4	16	4-04	0-12	Abadi		
T.~!	1163	4	16	4-08	4-08	Encroachmen		
15	4		10	4-00	1-VO	Abadi		
4.4	Control of the Contro	1	**	1 N NN	1 02	Encroachmen		
	1169	4	16	0-09	4-07	Abadi		
<u> 16</u>		<u> </u>		+=		Encroachmen		
17	1172	5	8	5-00	0-08	Farm House		
1.7		<del> </del>	<del> </del>	1		Encroachmen		
4.0	1173	7	0	6-16	0-04	Farm House		
18	<del>, , , , , , , , , , , , , , , , , , , </del>	1	1	10		Encroachmen		
	1177	2	2	0-18	1-04	Farm House		
19	·	<del> </del>	<del> </del>	<del></del>		Encroachmen		
	1180	4	2	3-03	0-19	Farm House		
<u> 20</u>						Encroachmen		
21	1184	2	14	1-09	1-05	Farm House		

					•	
<del>y faint</del> on		<del></del>			· · · · · · · · · · · · · · · · · · ·	Encroachment
- Special de la companie de la compa	1185	1	18	1-09	0-09	Farm House
22	1	<del>-</del>				Encroachment
	1186	2	5	10	2-05	Farm House
23						Encroachment
<del></del>	1187	3	8	2-11	0-17	Farm House
24	-					Encroachment
25_	1190	4	16	4-13	0-03	Farm House
		·				Encroachment
26	1227	4	16	0-02	4-14	Abadi
	<u> </u>	<u> </u>				Encroachment
27	1228	4	16	0-14	4-02	Abadi
	-					Engroachment
	1229	3	16	3-02	0-14	Abadi
28	1					Encroachment
	1233	4	16	2-16	2-0	Abadi
29	:}		1			Encroachment
	1234/1	4	16	0	4-16	
						Abadi
30		ŀ			•	Encroachment
پر پر	1234/4	4	16	2-10	2-06	<del></del>
	1434/4	17	. 10	2-10	2-00	Abadi
#sia		1			realism representation of the control of the contro	Encroachment
31		4				
	1234/5	4	16	2-10	2-06	Abadi
		1				Encroachment
32						
	1234/6	4	16	0	4-16	Ahadi
						Abadi Encroachment
33			1			circi oaci intietti
34 35	1235	4	16	0-10	4-06	Abadi
	<b>!</b>					Encroachment
	1236	4	16	0	4-16	Abadi
	5					Encroachment
	1237	4	16	3-18	0-18	Abadi
36	<u> </u>					Encroachment
	1239	4	16	0-17	3-19	Abadi
37	7					Encroachment
يندويخ المراجيدية	1240	4	16	0-07	4-09	Abadi
38	}		1			Encroachment
	1241	4	16	2-00	2-16	Abadi
39	)		Ì	<u> </u>		Encroachment
	1242	4	16	4-07	0-09	Abadi
40	)					Encroachment
-	1244	4	16	4-00	0-16	Abadi
41				1,00	W-10	
<del></del>	1251	4	16	4-09	10.07	Encroachment
42	5		10	マンジ	0-07	Abadi
<del> </del>	1258	4	16	9 17	10.10	Encroachment
43	.1	1	17∙Ω	3-17	0-19	Abadi
كمستسد البنايين بالبيران		*				Encroachment
44	1 1259	4	15	2-04	2-12	Abadi

						•
	<del> </del>	1	Tillian	**************************************		Encroachment
	1260	4	16	4-12	0-04	Abadi
45		`.				Encroachment
-4-4-4-4-4-4-4-4-4-4-4-4-4-4-4-4-4-4-4	1265	4	16	4-14	0-02	Abadi
46	**************************************		1		- Article - Arti	Encroachment
	1266	14	16	3-14	1-02	Abadi
47	T = 340 440	, e	120			Encroachment
<del></del>	1291	4	16	3-06	1-10	Farm House
48	بقائمة بتابية		40	3 00		Encroachment
	1292	4	14	1-14	3-00	Farm House :
40	1232	77	7.4	T-T-4	3-00	Encroachmen
49	1 3 4 4 4 4 4 4 4 4 4 4 4 4 4 4 4 4 4 4		4.5	1000	F 00	<del>valara mineral agus es régéres de désérbit de la fair la fair la fair ann de la fair de délibrit de la fair de</del>
-	1293	5	16	0-08	5-08	Farm House
50	4 32 4	<u></u>	32	7 47	1	Encroachmen
ير نعش	1351	4	16	3-12	1-04	Abadi
51		_	4			<u>Encroachmen</u>
	1352	4	16	3-03	1-13	Abadi
52	<u> </u>		<del></del>		<del>,</del>	Encroachmen
*	1353	4	16	3-16	1-0	Abadi
53					<u> </u>	Encroachmen
	1355	4	16	4-08	0-08	Abadi
54			<u> </u>			Encroachmen
F 615435 F 1	1356	4	15	3-19	0-17	Abadi
55						Encroachmen
<del>, , , , , , , , , , , , , , , , , , , </del>	1447	4	16	4-08	0-08	Farm House
56						Encroachmen
	1448	4	16	4-04	0-12	Farm House
				1		Encroachmen
57	•		1			
	1449	4	16	4-04	0-12	Farm House
	1	1		- And recognition		Encroachmen
58					<u> </u>	
	1459	3	14	2-19	0-15	Farm House
				**************************************		Encroachmen
59						
na Ansa Makadan	1463	3 _	0	1-14	1-06	Farm House
_	î F			, p	Party of the state	Encroachmer
60			<u> </u>			
	1464	7	5	6-05	1-0	Farm House
	İ		ŀ			Encroachmer
61	. 464 "		<del></del>			
	1465	6	13	5-13	1-0	Farm House
AP 18%		_				Encroachmer
62	<del></del>		<u> </u>			
	1482	5	17	5-02	0-15	Farm House
بدير			und officers of	-	ŀ	Encroachmen
63	<del></del>		<del></del>			
	1483	5	4	4-14	0-10	Farm House
<u></u>		ļ	È			
64	<del>~}~~~~~~~~~~~~~~~~~~~~~~~~~~~~~~~~~~~</del>					Encroachmen
	1511	4	16	3-17	0-19	Abadi
65					, <u>-</u>	Encroachmen
· California	· · · · · · · · · · · · · · · · · · ·	<del> </del>	14 1 - 1 Br 141 - 1 1			- Linci Carinilei

<del>avis visele</del> a :	1536	4	16	4-13	0-03	Abadi
66				,		Encroachment
· · · · · · · · · · · · · · · · · · ·	1537	4	16	1-06	3-10	Abadi
67						Encroachment
***	1538	4	16	2-16	2-0	Abadi
68	<u> </u>	*			<b></b> .	Encroachment
	1539	4	16	2-14	2-02	Abadi
69	1.502	*				Encroachment
THE PERSON	1540	4	16	3-02	1-14	Abadi
70						Ençroachment
	1541	4	16	4-08	0-08	Abadi
71	, , , , ,	•				Encroachment
. <del>, , , , , , , , , , , , , , , , , , ,</del>	1542	4	16	0-14	4-02	Abadi
72	1 - 1 - 1 - 1 - 1 - 1 - 1 - 1 - 1 - 1 -	Ţ	1.0	Q I	1 V*-	Encroachment
* 4-	1543	14	16	1-04	3-12	Abadi
73	1,3-1,3	î I.	1.0	1 4 4 1	; <del>~</del> **	Encroachment
	1544	4	9	1-19	2-10	Abadi
74	TOTA		.   7	1-19	[ ~ IV	Encroachment
74	1545	14	6	3-11	0-15	Abadi
75	, .	<b>"</b>	V	بليلة المنافية	·CC.	Encroachment
· · · · · · · · · · · · · · · · · · ·	1548	4	16	1-10	3-16	Farm House
76		7	1.0	7.10	3 10	Encroachment
70	1569	15	12	4-00	1-02	Abadi
. 77		3	4	T-00	1-02	Encroachment
. 77	<del></del>	4	16	A 10	0-03	Abadi
70	1571	**	10	4-13	CU-U	Encroachment
78	<del></del>	- L	16	3-12 (	1-04	Abadi
79	1572	4	16	13-77.	1.1-04	Encroachment
/9				2.44	1 07	
00	1585	4	16	3-14	1-02	Farm House
80				1 00	0.07	Encroachment
ത്ര	1587	4	16	4-09	0-07	Farm House
81		14	16	7 10	1-76	Encroachment
en n	1595	15	10	2-10	2-06	Abadi
<u></u> 82			4 5#		1	Encroachment
	1596	4	16	4-08	0-08	Abadi
83		1				<u>Encroachment</u>
	1610	8	4	7-06	0-18	Factory
84			<u> </u>			Engroachment
	1635	2	16	2-12	0-04	·Abadi
85						Encroachment
	1636	1	10	1-03	0-07	Factory
86	····			·		Encroachment
<u> </u>	1689	32	16	30-00	2-16	Abadi
87		- <u></u>			<u> </u>	Encroachment
	1695	5	13	5-00	0-13	Farm House
88	<del></del>		<u> </u>			Encroachment
	1696	5	9	5-07	0-02	Farm House
89	· · · · · · · · · · · · · · · · · · ·	- <del> </del>				Encroachment
1	1781	3	6	2-19	0-07	The state of the s
90			1 12	4717	U**U/	Abadi

## 4650 [649

				•	:	
91	1783	4	16	3-07	1-09	Abadi Encroachment
	1791	4	16	4-00	0-16	Farm House
92						Encroachment
	1795	2	18	2-14	0-04	Farm House
93						Encroachment
	1798	4	16	4-09	0-07	Farm House
94		<del></del>				<u>Engroachment</u>
	1812	4	16	1-12	3-04	Farm House
95						Encroachment
	1814	2	12	2-05	0-07	Farm House
96		-			The state of the s	Encroachment
	1815	2	13	1-16	0-07	Farm House
97	1020	1	-		1 V W. 1	Encroachment
98	1823	4	16	3-17	0-19	TEMPLE
99	1824	4	16	3-06	1-10	TEMPLE
100	1827	4	16	2-10	2-06	TEMPLE
101	1828	4	16	2-17	1-19	TEMPLE
	1832	4	1.6	4-11	0-05	Farm House
102						Encroachment
	1837	1	7	0	1-7	Farm House
103		<del></del>			<del>-   -   -   -   -   -   -   -   -   -  </del>	Encroachment
	1839	4	19	4-15	0-04	Farm House
104						Encroachment
	1853	5	8	5-00	0-08	Farm House
105	1000			13.46	1 2 22	Encroachment
106	1856	3	3	2-18	0-05	Farm House
100	2051	4	4	0-14	3-10	Encroachment
107	2000	्रा	Ta	) U-1-T	2~10	Farm House
						Encroachment
<del></del>	2057	4	16	0-08	4-08	
108	1	1	ļ `.	d a li quage	and the second s	Farm House
-						Encroachment
	2096	2	14	1-16	0-08	Farm House
109			-	F.	1	Encroachment
-	2097	1	17	1-12	0-05	Farm House
110				4		Encroachment
111	2111	4	16	3-10	1-06	TEMPLE
2	2116	2	5	1-18	0-07	Farm House
112		<u> </u>	·			Encroachment
است شد در	2127	2	14	2-07	0-07	Farm House
113	-					Encroachment
114	2132	4	16	2-16	2-00	TEMPLE
115	2133	4	16	4-10	0-06	TEMPLE
116	2141	4	6	4-03	0-03	Farm House
110	74.46	<b></b>				Encroachment
	2148	3	7	2-19	0-08	Farm House
117 118	2163	4	+			Encroachment
. I 1 240	Z S P% - K	37 373	e - TB	3-17	0-10	

	Total				214-02 Bigha- Biswa	
120	2183	5	0	4-10	0-10	Farm House Encroachment
119	2168	4	16	4-06	0-10	Farm House Encroachment
	·				e	Encroachment

\*Encroachment of 1-18 Bigha — Biswas in Khasra nos. 1817 (1-18) removed on 07/03/2019.

1654 R-25

 		.,	_			_					 10. m. 0 congress	
- Harris	croad	. 🗃 .		. <b>16</b>	- M		 _					:m
					-	انست	 	 			 	
			повт	1.23	7.6	•		F03			 27 [ 27	~ 2
# # 1					0.8 41	_	 		1.51	3.4	 4 2 2 2 2	*
	~ ~ ~ ~					-		 -		# **	 	AR .

S. no.	Khasra No.	Area as per Revenue record		Fores t Area As per	Encroach ment Area AS Per Si te	Status As Per Site
· · · · · · · · · · · · · · · · · · ·		Big ha	Bis wa	Site (Bigh a- bisw a)		
·				2		Farm House
1	771	6	14	10	6-14	Encroachment
•	030	4	1,4		0.45	Farm House
2	828	1	15	<u>  1-03                                   </u>	0-12	Encroachment
Э-	920	7	44	10	3 11	Farm House
3	829	2	11	0	2-11	Encroachment
4	830	4	2	'n	a.nh	Farm House
**	030	13	<u> </u>	<u> </u>	4-02	Encroachment
5			TO	n	]   3.46	Farm House
.) .)	831	3	10	0	3-10	Encroachment
a	025	1	rancamount.	l <sub>n</sub>	A 44	Farm House
6	832	4	1	<u> </u>	4-01	Encroachment
7	cea		142	10	1.10	Farm House
<i>!</i>	833	4.	16	<u> </u>	4-16	Encroachment
^						Farm House
<u> </u>	834	4	16	0	4-16	Encroachment
^						Farm House
9	835	4	16	0	4-16	Encroachment
4.00	000		سر پر ا	1	2 4 5	Farm House
10	836	4	16	1-00	3-16	Encroachment
هـ دد						Farm House
11	837	4	16	3-00	1-16	<u>Encroachment</u>
نسس		- P	ļ.,			Farm House
12	843	14	16	2-06	2-10	Encroachment
, mir			1			Abadi
13	844	4	16	2-10	2-06	Encroachment
		427			1	Abadi
14	845	4	16	3-02	1-14	Encroachment
				1		Abadi
15	<u> </u>	4	1.6	2-05	2-11	Encroachment
			*			Abadi
16	848	3	2	0	3-02	Encroachment
				Υ.		Abadi
17	849	5	10	5-00	0-10	Encroachment
<del>√</del>				<del>- 1 - 1 - 1 - 1 - 1 - 1 - 1 - 1 - 1 - 1</del>	*	Abadi
18	850	4	16	4-00	0-16	Encroachment
19	851	4	16	3-17	0-19	Abadi

ĺ		 7

	e e	:				·
1 1 1 1 1 1 1 1 1 1 1 1 1 1 1 1 1 1 1						Encroachment
	,					Abadi
20	852	4	16	2-10	2-06	Encroachment
	+	<del>, , , , , , , , , , , , , , , , , , , </del>	·			Abadi
21	853	4	16	3-10	1-06	Encroachment
<del>ji sandî dere e</del>			<b># 7.7</b>		<del>                                     </del>	Abadi
22	854	4	16	1-02	3-14	Encroachment
		-	120	4 UZ		· · · · · · · · · · · · · · · · · · ·
23	855	4	1.2	1 00	2 02	Abadi
	1000	1 1	<u>  16                                   </u>	1-09	3-07	Encroachment
ъи .	POEC	.a4	ښنه ا	a 8.		Abadi
24	856	4	<u>  16                                   </u>	1-04	3-12	Encroachment
						Abadi
25	857	4	16	0	4-16	Encroachment
						Abadi
26	858	4	16	3-15	1-01	Encroachment
27	859	4	16	4-04	0-12	TEMPLE
	:					Abadi
28	874	4	16	3-18	1-18	Encroachment
		<del> [ • . • . • . • . • . • . • . • . </del>				Abadi
29	875	4	16	1-07	3-09	
A Series	9.5	- 171	+14	1-0/	3-03	<u>Encroachment</u>
3A 4	1076	in a	پس بند	1		Abadi
עכ	876	4	16	2-04	2-12	<u>Encroachment</u>
ديمة			•	a[	1	Abadi
31	879	4	16	4-11	0-05	Encroachment
·			] .			Abadi
32	880	2	19	1-05	1-14	Encroachment
<b>7 49</b> 1						Abadi
33	881	5	5	0	5-05	Encroachment
·		<u></u>				Abadi
34	882	5	2	2-10	2-12	Encroachment
OKO W D		<del></del>	<del>4</del>		;	Abadi
35	886	4	16	346	3 6	
<u>پ ب</u>	200	<del>-  </del>	10	2-16	2-0	Encroachment
20	007		j.			Abadi
36	887	4	16	2-07	<u>  2-09</u>	Encroachment
	· ·	;				Abadi
	1		1	-1		
37	1012/2	3	8	0-08	3	Encroachment
Andrick Action		<del></del>		1		Abadi
38	1020/1	1	9	1-03	0-06	Encroachment
- Calabia Robania		****	1			Abadi
39	1038	4	16	2-02	2-14	Encroachment
<del>૽૽૽ૺૡ૽ૼ૽૽૽ૼૺ૱૽૽ૺઌૡ૽૽૽</del>			<del>  -                                   </del>		- 41	THE PERSON NAMED IN COLUMN TWO IS NOT THE OWNER, THE PERSON NAMED IN COLUMN TWO IS NOT THE OWNER, THE PERSON NAMED IN COLUMN TWO IS NOT THE OWNER, THE PERSON NAMED IN COLUMN TWO IS NOT THE OWNER, THE PERSON NAMED IN COLUMN TWO IS NOT THE OWNER, THE PERSON NAMED IN COLUMN TWO IS NOT THE OWNER, THE PERSON NAMED IN COLUMN TWO IS NOT THE OWNER, THE PERSON NAMED IN COLUMN TWO IS NOT THE OWNER, THE PERSON NAMED IN COLUMN TWO IS NOT THE OWNER, THE PERSON NAMED IN COLUMN TWO IS NOT THE OWNER, THE O
40	1043	4	16	A 4-5	lane	Abadi
- Transfer		<del>-  7</del>	16	4-12	0-04	<u>Encroachment</u>
A. F	1004	`				Abadi
41	1051	1	11	0	1-11	Encroachment
٠	ا		٠			Abadi
42	1052	5	13	0	5-13	Encroachment
				V:		Abadi
43	1053	. 4	16	2-14	2-02	Encroachment
44	1060	4	16	3-16	<del></del>	The state of the s
· •			1 70	12-TQ	1-0	Abadi

			i	s.	· · · · · · · · · · · · · · · · · · ·	
		<u> </u>		·	<u> </u>	Encroachment
<del>                                     </del>	**************************************	-	<del></del>	** ** *** ** ***** *** **** *** *** **	<del>                                     </del>	Abadi
45	1061	5	7	0	5-07	Encroachment
		1			-	Abadi
46	1062	4	16	0	4-06	Encroachment
						Abadi
47	1063	4	16	4-07	0-09	Encroachment
48	1071	5	6	3-06	2-0	JHUGGIS
						JHUGGIS
49	1072	2	14	1-15	0-19	
En	1363		1.	E 00	W 15	<i>JHUGGIS</i>
50	1263	6	3	5-08	0-15	45 5 4 5 5
51	1264	4	10	4-06	0-04	JHUGGIS
			<del>-   **</del> *			JHUGGIS
52	1328	2	16	0-18	1-18	
		<del></del>	1	1		JHUGGI5
53	1329	6	0	5-14	0-06	
and a				_		JHUGGIS
54	1331	3	<u> </u>	1-12	1-16	· · · · · · · · · · · · · · · · · · ·
نسنسنا				**		Abadi
55	1335	1	1	0	1-01	Encroachment
			1	i i		Abadi
56	1336	2	6	0	2-06	Encroachment
	manadaya, ayaa					Abadi
57	1337	6	13	1-01	5-12	Encroachment
				1.		Abadi
58	1338	6	4	0	6-04	Encroachment
						Abadi
59	1339	4	16	0	4-15	Encroachment
1						Abadi
60	1340	3	5	0	3-05	Encroachment
						Abadi
61	1341	6	7	1-01	5-06	Encroachment
						Abadi
62	1347	4	16	4-02	0-14	Encroachment
144 02-16						Abadi
63	1348	4	16	4-07	0-11	Encroachment
					38387 [	Abadi
64	1349	4	16	4-08	0-08	Encroachment
- ide Hardrani						Abadi
65	1350	4	16	2-14	2-02	Encroachment
3,4,4,4			77.74		<del></del>	Abadi
66	1351	4	16	4-08	0-08	Encroachment
4.4.		1	***		****	Abadi
67	1352	4	16	1-17	2-19	Encroachment
					<del>                                     </del>	Abadi
68	1353	4	16	4-01	0-15	Encroachment
		T T	- - <del></del>	1	<del>  *   *   *                            </del>	Abadi
69	1355	4	15	0-06	4-10	:
			<del>                                      </del>		1 47	Encroachment Abadi
70	1356	4	16	3-18	0-18	Encroachment
<u>خونستسخ</u>	· · · · · · · · · · · · · · · · · · ·	<u> </u>	- <del> </del>	1 2 2 22	I.A. TA	Encroachment

1				····	<del></del>	Abadi
71	1357	4	16	3-06	1-10	Encroachment
-	1: 5:	7	1		**************************************	Abadi
72	1358	4	16	4-14	0-02	Encroachment
						Ábadi
73	1360	4	16	4-14	0-02	Encroachment
)	**************************************	1			***************************************	Abadi
74	1394	5	15	5-05	0-10	Encroachment
Shallandari Marcia.						Abadi
75	1398	4	16	2-09	2-07	Encroachment
						Abadi
76	1399	4	16	1-11	3-05	Encroachment
1						Abadi
77	1400	7	0	3-04	3-16	Encroachment
			ر مسائم مسائم			Abadi
78	1405	4	1	3-01	1-0	Encroachment
. 4						Abadi
79	1406	2	19	2-11	0-08	Encroachment
			e i		- Annual Control of the Control of t	Abadi
80	1412	4	16	3-00	1-16	Encroachment
			-			Abadi
81	1413	4	16	0	4-16	Encroachment
			1			Abadi
82	1414	1	12	. 0	1-12	<u>Encroachment</u>
	بقو دراند در	_				Abadi
83	1415	3	8	0	3-08	Encroachment
- 004	-				ا جد د	Abadi
84	7417	4	16	0	4-16	Encroachment
oc	i Air			1-40	0.46	Abadi
85	1418	4	16	3-18	0-18	Encroachment
96	1419	in the second	1.5		* **	Abadi
86	1473	4	16	10	4-16	Encroachment
87	1420	4	16	2-00	2-16	Abadi Encroachment
	LIEU		120	2 00	12.70	Abadi
88	1463	4	16	4-12	0-04	Encroachment
A AMERICA	<u> </u>		4.70	1.44	I Y Y T	Abadi
89	1464	4	16	Q	4-16	Encroachment
7.5	1	1		<del>-   · · · · · · · · · · · · · · · · · · </del>	1	Abadi
90	1465	4	16	0	4-16	Encroachment
***************************************	<del>, , , , , , , , , , , , , , , , , , , </del>	1	1		1	Abadi
91	1466	4	16	2-11	2-05	Encroachment
**************************************	140000					Abadi
92	1468	4	16	2-08	2-08	Encroachment
Transport Angles 11 .		1			<del>                                     </del>	Abadi
93	1469	4	16	3-04	1-12	Encroachment
***************************************			~ <del>~</del>	<del>'    '                                 </del>	1	And the second of the second o
*		-		v		Abadi
94	1477	4	16	4-14	0-02	Encroachment
				-		Abadi
95	1492	4	16	4-02	0-14	Encroachment

105	<del> </del>	3	1	2-15	0-06 <b>246-01</b>	Abadi Encroachent
103 104	<u> </u>	<u>5</u>	4 16	4-08 4-12	0-16	Abadi Encroachent Abadi Encroachent
102	1827	- 5	0	4-08	0-12	Abadi Encroachent
100 101	1814 1825	5 4	7 16	4-03 4-01	1-04 0-15	Abadi Encroachent
99	1812	3	2	1-18	1-04	JHUGGIS JHUGGIS
98	1535	3	15	3-07	0-08	Ryan school Boundary
97	1498	3	15	0	3-15	Abadi Encroachment
96	1494	3	17	2-14	1-03	Abadi Encroachment

\*Encroachment of 9-18 Bigha — Biswas in Khasra nos. 1495/1 (4-16) and 1797(5-2) removed on 07/03/2019.

## Annexure - R26

	Encroac	hment	in the F	orest area of N	tahipalpur 💮 💮
S.No	Khasra No.	Bigh a	Biswa	Encroachme nt As per Site	Remark
1	834/1	2	0	2-00	Factory Encroachment
2	838/1	1	10	1-06	Dumping of building material
5	839/2	2	4	1-18	Abadi Encroachment
6	840	2	16	0-09	Abadi Encroachment
7	841/1	2	10	1-14	Abadi Encroachment
8	841/2	1	7	0-18	Abadi Encroachment
9	841/3	1	2	0-04	CNG PUMP
11	843/5	5	17	2-05	Abadi Encroachment
13	879/1	1	3	0-10	Abadi Encroachment
14	879/2	1	5	1-05	Abadi Encroachment
	Total			17-04	The state of the s

16->

## Annexure- R 27

## LIST OF KHASRA NOS. FOR WHICH ENCROACHMENT REMOVED

	Area	
Khasra No.		Date of encroachment removal
	VILLAGE ASOLA	
1332	58-7	<u></u>
1348	11-13	,
1354	25-10	
1479	3-14	
1490	2-8	
1498	29-10	
1500	37-19	
1506	17-14	
1517	17-19	
1528	8-4	
1547	5-4	•
1552	23-10	
1573	1-8	14-03-2018
1576	19-12	:
1582	1-9	
1586	1-12	
1593	28-5	
1724	59-6	
1728	131-16	•
1736	11-16	
1740	5-7	
1744	25-11	:
1746	36-1	•
1748	28-19	•
1749	6-5	
1750	170-3	
1752	103-8	
TOTAL	869 BIGHA	The state of the s
	VILLAGE BHATI	
648	3-06	
1		
e e e e e	- 64	
659	5-00	
665	8-13	
666	12-07	
708		·
/UO	1 43.1 - 1.53 1	

eesseesseesse take haar saar saar saar saar saar saar saar		<u>wygolosie ar sócro o is sos szoren oren el el elektri cers mor milajómmók á elektri trattera</u>
· · · · · · · · · · · · · · · · · · ·		( b ) W
715	245-16	;
742	0-04	The second secon
	1	28-08-2018
759	2-07	20-00-2010
764	23-08	
766	3-08	
767	2-03	
767 769	2-03 5-04	
769	5-04	
770	1-13 35-07	
780	7-02	
	THE COLUMN TWO IS NOT THE COLUMN TWO IS NOT	
810	1-19	, , , , , , , , , , , , , , , , , , ,
- interpretation	To the second se	
836	24-11	
840	35-12	28-08-2018
848	6-11	•
The second secon	Manager and Parks	
875	21-12	
1478	11-15	
1482	5-04	
1486	48-17	de delición de deservaciones de la constante d
1488	1-00	·
1489	3-04	25-9-2018
1490	1-11	
1512	5-8	and the state of t
961	7-13	
969	1-11	:

Programme and the second		1604
1071	7-10	
. 1072	0-18	
1080	0-12	
1700		
1109	1-16	and the state of t
1205	1-10	
1206	1-10	
	4.10	
1207	2-02	
1208	2-08	£
1209	3-03	
1250	0-11	25-9-2018
1274	0-12	A STATE OF THE STA
1275	1-05	· .
1283	1-09	
1285	3-00	
1289	1-16	: : :
1291	3-01	; ;
1292	1-06	1
1294	0-06	
1295	0-15	
1296	3-19	
1299	6-13	
1301	2-02	
1306	25-12	
1407	62-05	
1463	7-11	
1474	15-07	

<b>.</b> .		,		(600
		1535	9-02	
		1538	3-16	25-9-2018
	<del>. The last telefold for the first telefold to the control of the </del>	1539	0-19	
	· · · · · · · · · · · · · · · · · · ·	1543	3-03	
	· · · · · · · · · · · · · · · · · · ·	1544	2-01	
		1545	13-09	-
		1546	3-04	
		1547	2-02	
			91.7 ************************************	
		1554	15-17	
		1603	24-11	
	and the second s	1667	1-18	
		1718	22-19	of the state of th
	And the state of t	1904	166-12	no produce me
	y are; manyamanamanahara	1905	8-14	
	<del></del>	1906	285-02	William Willia
	And the second s	954	8-08	The second secon
	,	1681	1-17	
	- <del>дорого до до</del> го в подавания в по	1749	14-02	
		1744	8-02	
	**************************************	1751	1-15	
	ar you was a second or sec	1215	0-12	25 0 2019
		1218	0-17	25-9-2018
		1304	3-19	
	<del>ya gayan ka ka ka ka ka ka ka ka ka ka ka ka ka </del>	1312	1-04	
		1335	1-00	
	and the first of the state of t	1385	7-09	
	**************************************		*	
		1731	18-19	

	 	instantion of the second secon
1887	16-16	
TOTAL	1486 BIGHA	
	VILLAGE RANGPURI	
1495/1	4-16	Hamasan S. L. L. S. L. A
1797	5-2	07-03-2019
TOTAL	9-18	
	VILLAGE RAJOKARI	
1817	1-18	07-03-2019
VI	LLAGE PULPEHLADPU	3.
310	8-0	08-03-2019
Grand Total	2368-07 Bigha- Biswa	